### Level 1A: Fundamentals

Education & Training Certification Requirements for Persons Involved in Land Disturbing Activities

Sponsored By





### **Table of Contents**

### Level 1A: Fundamentals

|        | <b>-</b> · · · | ` —      | $\circ$ |             |
|--------|----------------|----------|---------|-------------|
| Tah 1  | Racice Of      | Fracian  | X. VAC  | IIMANTATIAN |
| Tab 1. | Dasics Oi      | LIUSIUII | ひ つてし   | limentation |

- Presentation
- Tab 2. The Georgia Erosion & Sedimentation Act
  - Presentation
  - O.C.G.A. 12-7-1

### Tab 3. State Waters

- Presentation
- DNR Rules 391-3-7 Erosion & Sedimentation Control
- EPD Field Guide for Determining the Presence of State
   Waters That Require a Buffer (April 2017)
- Field Guide for Identifying and Permitting Coastal Marshlands That Require a Buffer (April 2017)

### Tab 4. NPDES Permit Requirements

- Presentation
- General Permit Fact Sheet
- General Permit GAR100001
- General Permit GAR100002
- General Permit GAR100003

### Tab 5. Vegetative Measures

- Presentation
- Vegetative BMPs Field Manual

### Tab 6. Structural Measures

- Presentation
- Structural BMPs Field Manual

### Tab 7. Field Maintenance of Structural & Vegetative BMPs

Presentation

### Tab 8. Resource Information

- Important Links
- Commonly Used Acronyms
- Glossary
- Agency Contact Information
- Local Issuing Authority List
- Local Issuing Authority w/ MOA List

### Tab 9. Sample Forms

- Site Inspection Report
- BMP Inspection Report
- Stormwater Discharge Data
- Daily Rainfall Log
- Stormwater Monitoring Records
- Inspection Summary
- Daily Inspection Report
- Weekly Inspection Report
- Monthly Inspection Report
- Construction Checklist of BMPs

### Education & Training Certification Requirements for Persons Involved with Land Disturbing Activity

### Level 1A: Fundamentals

| 7:30 a.m. | Registration & Program Introduction |
|-----------|-------------------------------------|
|-----------|-------------------------------------|

8:00 a.m. Basics of Erosion & Sedimentation

8:30 a.m. The Georgia Erosion & Sedimentation Act

9:30 a.m. State Waters

10:00 a.m. Break

10:15 a.m. NPDES Permit Requirements

11:15 a.m. Vegetative Measures

12:15 p.m. Lunch

1:00 p.m. Structural Measures

2:45 p.m. Break

3:00 p.m. Field Maintenance

3:30 p.m. Exam

4:30 p.m. Adjourn

### Checking My Exam Score

- If you receive a score of 70% or greater, you will receive you certification card in the mail within 60 days
- You may check you score on the Georgia Soil & Water
   Conservation Commission website: <a href="www.gaswcc.georgia.gov">www.gaswcc.georgia.gov</a>.
   Please allow time for exams to be scored
- Scores will be posted according to the ID Number you created, your DOB and Last 4 digits of your Social Security # (MMDDYY####)
- If you do not receive communication regarding your certification in 60 days, please contact the:


### **Education & Certification Program**

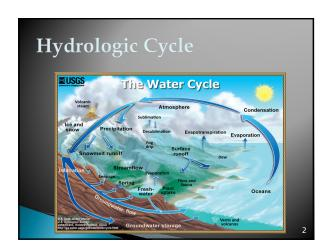
4310 Lexington Road
Athens, GA 30605
(706) 552-4474

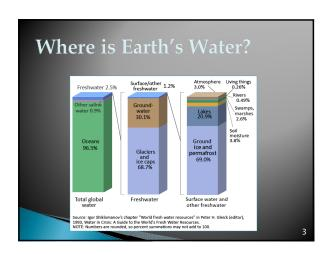
Email: certification@gaswcc.ga.gov

### Insert Tab 1 Basics of Erosion & Sedimentation

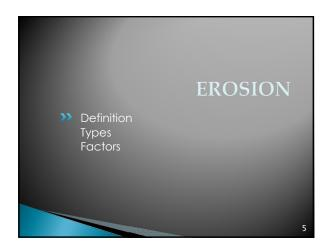
### Back of Tab





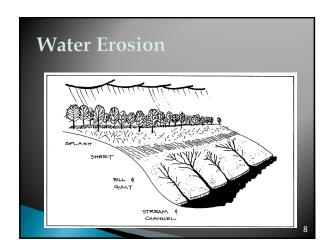


# Water Quality • Sediment is the #1 non-point source pollutant



### Definition The process by which the land surface is worn away by the action of water, wind, ice and gravity





### Natural (Geologic) Erosion

- Definition
  - Erosion without the interference of human activity that has been occurring since the earth was formed
- Except in some cases of shore and stream channel erosion, the rate is very slow and uniform



### **Accelerated Erosion**

- ▶ Definition
- Alteration of the land surface intensified by human activities (i.e. Farming & Construction)

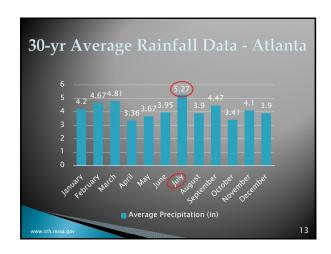


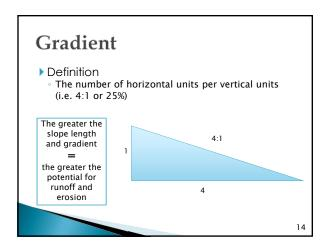


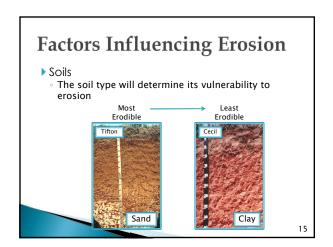
### **Expected Erosion Rates** 40 30 20 ■ Tons/Acre/Year 11

### **Factors Influencing Erosion**

- ▶ Climate
  - The frequency, intensity and duration of rainfall and temperature extremes are principle factors influencing the volume of runoff
- Topography
  The size, shape, and slope characteristics of a watershed influence the amount and duration of runoff







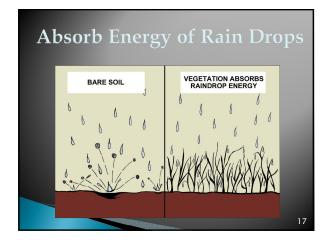
### **Factors Influencing Erosion**

- Vegetative Cover
  Extremely important factor in reducing erosion

  - Absorb energy of rain dropsBind soil particles

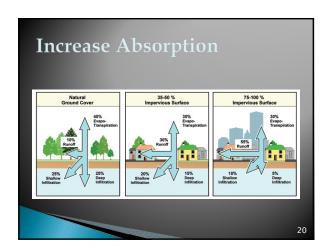
  - Slow velocity of runoff
  - · Increase ability to absorb water
  - · Remove subsurface water between rainfalls




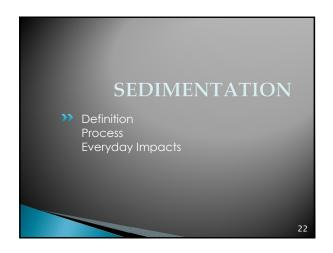












### Definition

The process by which the eroded material is transported and deposited by water, wind, ice and gravity






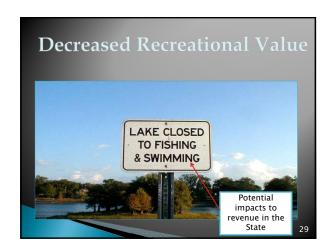



### **Everyday Impacts of Sedimentation**

- Increased likelihood of flooding
- Loss of soil productivity
- Decreased recreational value
- Deterioration of water quality
- Increase costs and maintenance
- Impacts to wildlife and habitat





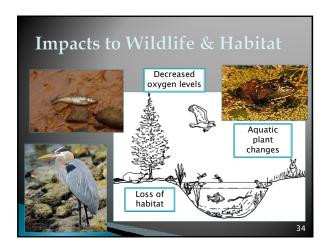













### **Summary**

- Erosion & Sedimentation are natural processes that can be accelerated by human activities
- ▶ Erosion = Detachment
- ▶ Sedimentation = Deposition
- If accelerated erosion and sedimentation is not controlled properly on land disturbance sites, everyday resources will be impacted and costs will increase



### Insert Tab 2 GESA

### Back of Tab



Level 1A: Fundamentals Effective August 2018



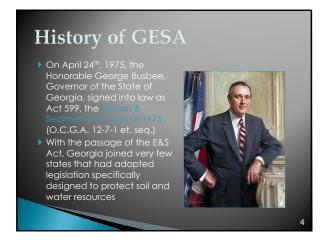
Overview

Xey Definitions - Slide 7 LIA Requirements - Slide 13 Permitting Process - Slide 19 Enforcement - Slide 25 Exemptions - Slide 33 Education & Training - Slide 46

2

### **Key Points**

- ▶ Erosion in Georgia is the result of several activities including construction, agriculture, forestry, etc.... that convert land from one use to another
- Land disturbing activities are governed on the federal, state, and local level
- GESA is the State Law that may be incorporated into a local ordinance and enforced by a county or municipality
- ▶ Sometimes referred to as the "E&S Act"



### **Intent of GESA**

- To strengthen and extend the present erosion and sediment control activities and programs of this state
- To provide for the establishment and implementation of a state-wide comprehensive soil erosion and sediment control program
- To conserve and protect the land, water, air, and other resources of the state

O.C.G.A 12-7-2

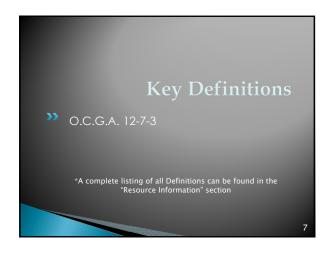
5

### **Participating Agencies**

- Local Issuing Authorities (LIA)
- Soil & Water Conservation Districts (SWCD)
- Georgia Soil & Water Conservation Commission (GSWCC)
- Georgia Environment Protection Division (GA EPD)
- Natural Resources Conservation Service (NRCS)

Contact information for each agency can be found in the "Resource Information" section

\_



### "Plan" • An "Erosion & Sediment Control Plan" is a plan for the control of soil erosion and sediment resulting from a land-disturbing activity • O.C.G.A. 12-7-3(8)

## "Land-Disturbing Activity" • Any activity which may result in soil erosion from water or wind and the movement of sediments into state water or onto lands within the state, including, but not limited to: • Clearing • Dredging • Grading • Excavating • Transporting • Filling of land

### "Local Issuing Authority"

The governing authority of any county or municipality which is certified pursuant to subsection (a) of Code Section 12-7-8 (Certified by GA EPD)

Please refer to the "Resource Information" in the back of this section for a complete listing of all Local Issuing Authorities in the State of Georgia

O.C.G.A. 12-7-3(10)

10

### "Manual"

The "Manual for Erosion & Sediment Control in Georgia" is the published guidance of the GSWCC governing the design and practices to be utilized in the protection of this state's natural resources from erosion and sedimentation which shall be based upon sound engineering principles and repeatable bench and field testing of structural and vegetative best management practices

O.C.G.A. 12-7-3(10.2)

11

### **Overview Council**

- Purpose
  - Approve the Manual for Erosion & Sediment Control in Georgia prior to publication by GSWCC
  - Provide guidance on the installation and maintenance of best for the preparation of
- Composed of 9 member House of Representatives

  - Senate
    GA DOT
    GA EPD
    State & Road Tollway
    Authority
    Environmental Engineer Highway Contracting
  - Electric Utility Industry
  - Chairperson

O.C.G.A. 12-7-7.1(f)(1-2)

# LIA Requirements & Responsibilities \*\*\* O.C.G.A. 12-7-4 O.C.G.A. 12-7-7 O.C.G.A. 12-7-8

### **Local Ordinance**

- The EPD may <u>certify</u> a county or municipality as a Local Issuing Authority if the county or municipality <u>enacts</u> an ordinance which meets or exceeds the standards, requirements, and provisions of GESA and the State General Permit
- Any land-disturbing activities by a Local Issuing Authority shall be subject to the same requirements of the ordinances such Local Issuing Authority adopted pursuant to this chapter as are applied to private persons, and the division shall enforce such requirements upon the Local Issuing Authority

O.C.G.A. 12-7-8(a)(3)

O.C.G.A. 12-7-8(a)(1)

14

### Local Ordinance Cannot be more stringent for: May be more stringent or: Additional Buffers Project size\* Other related ordinances such as: Design standards Turbidity standards Education & Training requirements \*Project size thresholds with regard to education and training requirements cannot exceed the state general permit O.C.C.A. 12-7-4(a)

### **Responsibilities of Certified LIA**

- ▶ Process applications
- ▶ Forward ES&PC plans to SWCD for review
- Issue permits
- Maintain list of active permits
- ▶ Conduct inspections
- ▶ Enforce ordinance
- ▶ Collect fees
- ▶ Handle complaints

OCCA 12 7 7

16

### Memorandum of Agreement (MOA)

- When a certified LIA demonstrates the capability to review and approve ES&PC plans <u>AND</u> requests an agreement with the SWCD to conduct such review and approval,
- The LIA enters into an agreement with the SWCD & GSWCC to conduct plan review "in-

Can result in a quicker turn around time

Please refer to the "Resource Information" for a complete listing of all LIA's with a Memorandum of Agreement

O.C.G.A. 12-7-7(2)(e)

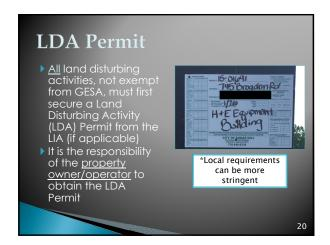
17

### **LIA Oversight**

- The SWCD and/or GSWCC shall review semi-annually the actions of certified LIA's LIA w/MOA are required to submit additional quarterly reports
- The SWCD and/or GSWCC may provide technical assistance to any county or municipality to improve the effectiveness of their erosion and sedimentation control program
- The GA EPD may <u>periodically</u> review the actions of certified LIA's

O.C.G.A. 12-7-8(b)



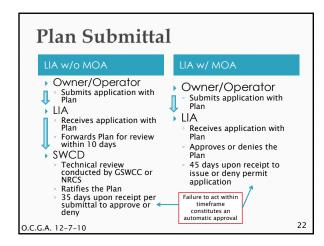


### Plan Submittal

O.C.G.A. 12-7-9(a-c)

- An application for a LDA permit shall be accompanied by an Erosion & Sedimentation Control Plan
- The Plan shall contain a <u>certification</u> stating that the plan preparer or the designee thereof visited the site prior to the creation of the plan
- In any event, permits shall be issued no later than <u>45 days</u> after the application has been filed with the LIA

filed with the LIA



### Plan Submittal

### No LIA

- Owner/Operator
   Submits single copy of
  - Submits single copy of the Plan to the GA EPD Watershed Protection Branch
  - Submits second copy to the corresponding GA EPD District office
- ⇒ → GA EPD
  - GA EPD Watershed Protection Branch reviews the Plan for deficiencies and may provide comments
  - Enforcement conducted by GA EPD District office

EPD does not issue a LDA Permit

23

### Plan Submittal

Project <u>not</u> regulated by a Local Issuing Authority (GA DOT, GA Power, Poultry House, Public Drinking Reservoir)

- Owner/Operator
  - Submits single copy of the Plan to the GA EPD Watershed Protection Branch
  - Submits second copy to the corresponding GA EPD District office
- ⇒ → GA EPD
  - GA EPD Watershed Protection Branch reviews the Plan for deficiencies and may provide comments
  - Enforcement conducted by GA EPD District office

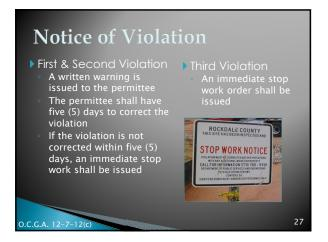
EPD does not issue a LDA Permit

|   | _ |   |  |
|---|---|---|--|
| • | Г | ) |  |
| i | • |   |  |



### **Possible Actions**

- Notice of Violation
- Issuance of Stop Work Order
- Suspension of LDA Permit
- Denial of future LDA Permit applications
- Imposition of civil penalties
- Forfeiture of bonding



# Stop Work Order Immediate Issuance 3rd violation Imminent threat to public health Land disturbance without a permit Failure to maintain stream buffer Significant amounts of sediment discharged into state waters Where BMPs have not been properly designed, installed, and maintained O.C.G.A. 12-7-12(d) All Stop Work Orders Effective immediately upon issuance In effect until corrective action or mitigation has occurred Apply to all land-disturbing activity on the site with the exception of the installation and maintenance of all erosion and sediment controls Can be issued with a NOV

### **Suspension of LDA Permit**

The LDA Permit may be suspended, revoked, or modified by the LIA if the permit holder is not in compliance with the approved Erosion & Sediment Control Plan or if there is any violation

O.C.G.A. 12-7-11(b)

### **Denial of Future LDA Permits**

If a permit applicant has had two (2) or more violations of previous permits within three (3) years prior to the date of filing of the application under consideration, the Local Issuing Authority may deny the permit application.

O.C.G.A. 12-7-7(f)(1)

30

### **Civil Penalties**

- A <u>maximum penalty of \$2500</u> for each violation shall be imposed by the municipal or magistrate courts
- <u>Each day</u> during which the violation or failure or refusal to comply continues shall be a <u>separate violation</u>

O.C.G.A. 12-7-15


31

### Forfeiture of Bonding

- The LIA may require the permit applicant to post a bond in the form of:
  - Government security
  - Cash
  - Irrevocable letter of credit
  - Combination thereof
- Up to \$3000/acre of the proposed landdisturbing activity
- If the applicant doesn't comply with permit, the bond may be forfeited and the proceeds may be used to hire a contractor to stabilize the site and bring it into compliance

O.C.G.A. 12-7-7(f)(2)















### **NRCS Projects**

Projects carried out under the technical supervision of the USDA-NRCS



O.C.G.A. 12-7-17(7)

40

### Projects < 1.0 Acre

- Any project involving less than one (1) acre of disturbed area unless the land-disturbing activity is:
  - Within a larger common plan of development with a planned disturbance equal to or greater than 1.0 acre
  - $\,^\circ$  Or within  $\underline{200}$  ft. of the bank of any perennial stream
- If a project, located in a area with no Certified LIA, is less than one (1) acre AND within 200 ft. of a perennial stream, no plan submittal is required but the buffer requirements would still be applicable

Check local requirements

O.C.G.A. 12-7-17(8)

41

### **Road Projects**

Not exempt from NPDES

- Any projects undertaken or financed by:
- Department of Transportation
- GA Highway Authority
- State Road & Tollway Authority
- Any road construction or maintenance project, or both, undertaken by any county or municipality
- Not exempt if located within a larger common plan of development
- Becomes secondary permittee; Enforced by LIA

O.C.G.A. 12-7-17(9)

### **Utility Projects**

Not exempt from NPDES

- Any land-disturbing activities conducted by:
   Electric Membership Corporation
- Municipal Electrical System
- Public Utility under PSC jurisdiction (i.e. Solar Farms &
- Any utility under FERC jurisdiction
- Cable television systems
- Not exempt if located within a larger common plan of development
  Becomes secondary permittee; Enforced by LIA

O.C.G.A. 12-7-17(9)







### Who Must Be Certified?

Persons involved in land development design, review, permitting, construction, monitoring, or inspection or any landdisturbing activity shall meet the education and training certification requirements, dependent on his or her level of involvement with the process as developed by the Commission in consultation with the GA EPD and the Stakeholder Advisory Board

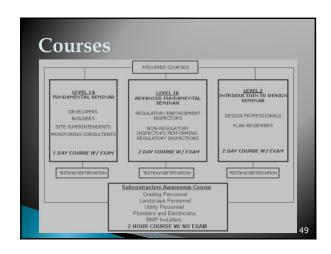
O.C.G.A. 12-7-19(a)(1)

47

### Who Must Be Certified On Site?

- Whenever land-disturbing activities are being conducted on site, each entity or person acting as either a primary, secondary, or tertiary permittee shall have as a minimum one (1) person who is responsible charge of erosion and sedimentation control activities
- Persons or entities involved in projects not requiring a state general permit but otherwise requiring certified personnel on site may contract with certified persons

O.C.G.A. 12-7-19(a)(2-3)







#### **Subcontractor Awareness Seminar**

- If an individual is working in a subcontractor capacity and possesses a Level 1A certification they are not required to take the Subcontractor Awareness Seminar
- If an individual is working in a subcontractor capacity and has attended a Level 1A course, they are <u>not required</u> to take the Subcontractor Awareness Seminar. They
  - Complete a Subcontractor Awareness Application
  - Submit a Proof of Attendance form from the Level 1A course

52

### **Certification Cards**

- Cards are color coded by level of certification for quick reference in the field
  - Level 1A Blue
  - Level 1B Red
  - · Level II Plan Reviewer Gray
  - · Level II Design Professional Tan
  - Subcontractor Awareness White
- Regulatory inspectors should ask to see certification cards on-site



### **Re-Certification Requirements**

- A certification provided by achieving the requirements established by GSWCC shall expire no later than <a href="mailto:three">three</a> <a href="mailto:13">13</a>) years after its issuance
- A certified individual shall be required to attend and participate in <u>at least four (4) hours</u> of approved continuing education courses, as established by GSWCC, every three (3) years
- Individuals may begin taking re-certification courses one (1) year before their initial certification expires

Courses taken before the 1 year mark will not count as credit

O.C.G.A. 12-7-19(e)(1-2)

55

### **Re-Certification Requirements**

- An individual who wishes to renew their certification shall attend four (4) hours of continuing education (CE) for each certification they wish to renew
- ▶ Example
  - John Doe is a Certified Inspector & Certified Plan Reviewer
  - He must attend 4 hours of CE for Level 1B & 4 hours of CE for Level II
- There is no exam for any re-certification course
- Re-certification cards are mailed out two (2) weeks before expiration

56

### **Course Listings**

- For additional information and a complete list of upcoming courses
  - http://www.gaswcc.org/esc-courses.php

Erosion and Sedimentation Certification Program Recent and Upcoming Courses

Initial Certification Recertification:

\*\*Assertation Recertification:\*

\*\*Lend 18\*\*

\*\*Lend 18\*\*

\*\*Lend 18\*\*

\*\*Lend 18\*\*

\*\*Lend 18\*\*

\*\*Lend 18\*\*

\*\*Tainer 1\*\*

\*\*Tainer 2\*\*

### **Summary**

- ▶ GESA is the State Law that governs landdisturbing activities
- All eligible activities must first secure a LDA permit
- Counties and municipalities can become a LIA when certified by the GA EPD
- One person from each entity shall meet the education and certification requirements dependent on their level of involvement



### **Insert Yellow Sheet**

### **Back of Yellow Sheet**

#### O.C.G.A. § 12-7-1

#### GEORGIA CODE Copyright 2018 by The State of Georgia All rights reserved.

\*\*\* Current through the 2018 Regular Session of the General Assembly. \*\*\*

## TITLE 12. CONSERVATION AND NATURAL RESOURCES CHAPTER 7. CONTROL OF SOIL EROSION AND SEDIMENTATION

O.C.G.A. § 12-7-1 (2018)

#### § 12-7-1. Short title

This chapter shall be known and may be cited as the "Erosion and Sedimentation Act of 1975."

#### § 12-7-2. Legislative findings; policy of state and intent of chapter

It is found that soil erosion and sediment deposition onto lands and into waters within the watersheds of this state are occurring as a result of widespread failure to apply proper soil erosion and sedimentation control practices in land clearing, soil movement, and construction activities and that such erosion and sediment deposition result in pollution of state waters and damage to domestic, agricultural, recreational, fish and wildlife, and other resource uses. It is therefore declared to be the policy of this state and the intent of this chapter to strengthen and extend the present erosion and sediment control activities and programs of this state and to provide for the establishment and implementation of a state-wide comprehensive soil erosion and sediment control program to conserve and protect the land, water, air, and other resources of this state.

#### § 12-7-3. Definitions

As used in this chapter, the term:

- (1) "Board" means the Board of Natural Resources.
- (2) "Buffer" means the area of land immediately adjacent to the banks of state waters in its natural state of vegetation, which facilitates the protection of water quality and aquatic habitat.
- (2.1) "Coastal marshlands" shall have the same meaning as in Code Section 12-5-282.
- (3) "Commission" means the State Soil and Water Conservation Commission.

This is an unofficial copy prepared by the Georgia Soil and Water Conservation Commission. Its sole purpose is expediency in copying and distribution. The reader should refer to the Official Code of Georgia for the official text of this statute.

- (4) "Director" means the director of the Environmental Protection Division of the Department of Natural Resources.
- (5) "District" means any one of the soil and water conservation districts of this state.
- (6) "Division" means the Environmental Protection Division of the Department of Natural Resources.
- (7) "Drainage structure" means a device composed of a virtually nonerodible material such as concrete, steel, plastic, or other such material that conveys water from one place to another by intercepting the flow and carrying it to a release point for storm water management, drainage control, or flood control purposes.
- (8) "Erosion and sediment control plan" or "plan" means a plan for the control of soil erosion and sediment resulting from a land-disturbing activity.
- (9) "Land-disturbing activity" means any activity which may result in soil erosion from water or wind and the movement of sediments into state water or onto lands within the state, including, but not limited to, clearing, dredging, grading, excavating, transporting, and filling of land but not including agricultural practices as described in paragraph (5) of Code Section 12-7-17.
- (9.1) "Larger common plan of development or sale" means a contiguous area where multiple separate and distinct construction activities are occurring under one plan of development or sale. For purposes of this paragraph, "plan" means an announcement; piece of documentation such as a sign, public notice or hearing, sales pitch, advertisement, drawing, permit application, zoning request, or computer design; or physical demarcation such as boundary signs, lot stakes, or surveyor markings, indicating that construction activities may occur on a specific plot.
- (10) "Local issuing authority" means the governing authority of any county or municipality which is certified pursuant to subsection (a) of Code Section 12-7-8.
- (10.1) "Maintenance" means actions necessary or appropriate for retaining or restoring a currently serviceable improvement to the specified operable condition to achieve its maximum useful life. Maintenance includes emergency reconstruction of recently damaged parts of a currently serviceable structure so long as it occurs within a reasonable period of time after damage occurs. Maintenance does not include any modification that changes the character, scope, or size of the original design.
- (10.2) "Manual for Erosion and Sediment Control in Georgia" or "manual" means the published guidance of the commission governing the design and practices to be utilized in the protection of this state's natural resources from erosion and sedimentation which shall be based foremost upon sound engineering principles and repeatable bench and field testing of structural and vegetative best management practices and which shall have the annual approval of the Erosion and Sediment

Control Overview Council established pursuant to Code Section 12-7-7.1.

- (10.3) "Operator" means the party or parties that have:
  - (A) Operational control of construction project plans and specifications, including the ability to make modifications to those plans and specifications; or
  - (B) Day-to-day operational control of those activities that are necessary to ensure compliance with a storm-water pollution prevention plan for the site or other permit conditions, such as a person authorized to direct workers at a site to carry out activities required by the storm-water pollution prevention plan or to comply with other permit conditions.
- (11) "Person" means any individual, partnership, firm, association, joint venture, public or private corporation, trust, estate, commission, board, public or private institution, utility, cooperative, state agency, municipality or other political subdivision of this state, any interstate body, or any other legal entity.
- (12) "Qualified personnel" means any person who meets or exceeds the education and training requirements of Code Section 12-7-19.
- (13) "Roadway drainage structure" means a device, such as a bridge, culvert, or ditch, composed of a virtually nonerodible material such as concrete, steel, plastic, or other such material that conveys water under a roadway by intercepting the flow on one side of a traveled way consisting of one or more defined lanes, with or without shoulder areas, and carrying water to a release point on the other side.
- (13.1) "Serviceable" means usable in its current state or with minor maintenance but not so degraded as to essentially require reconstruction.
- (14) "Soil and water conservation district approved plan" means an erosion and sediment control plan approved in writing by a soil and water conservation district.
- (15) "State general permit" means the National Pollution Discharge Elimination System general permit or permits for storm-water runoff from construction activities as is now in effect or as may be amended or reissued in the future pursuant to the state's authority to implement the same through federal delegation under the Federal Water Pollution Control Act, as amended, 33 U.S.C. Section 1251, et seq., and subsection (f) of Code Section 12-5-30.
- (16) "State waters" includes any and all rivers, streams, creeks, branches, lakes, reservoirs, ponds, drainage systems, springs, wells, and other bodies of surface or subsurface water, natural or artificial, lying within or forming a part of the boundaries of the state, which are not entirely confined and retained completely upon the property of a single individual, partnership, or corporation.

# § 12-7-4. Adoption of comprehensive ordinances relating to land-disturbing activities; delegation of responsibility to planning and zoning commission; other local ordinances relating to land development; effect of chapter on design professionals

- (a) The governing authority of each county and each municipality shall adopt a comprehensive ordinance establishing the procedures governing land-disturbing activities which are conducted within their respective boundaries. Such ordinances shall be consistent with the standards provided by this chapter. Local governing authorities shall have the authority, by such ordinance, to delegate in whole or in part the responsibilities of the governing authorities, as set forth in this chapter, to any constitutional or statutory local planning and zoning commission. Where the local governing authority deems it appropriate, it may integrate such provisions with other local ordinances relating to land development including but not limited to tree protection, flood plain protection, stream buffers, or stormwater management; and the properties to which any of the types of ordinances identified in this Code section shall apply, whether or not such ordinances are integrated, shall include without limitation property owned by the local governing authority or by a local school district, except as otherwise provided by Code Section 12-7-17.
- (b) Nothing in this chapter shall be construed as to limit or exclude any design professional, including but not limited to any professional engineer or registered land surveyor, or Natural Resource Conservation Service employee, within any county, municipality, or consolidated government in this state from performing such professional services as may be incidental to the practice of his or her profession, including any and all soil erosion and sedimentation control plans, storm-water management reports including hydrological studies, and site plans, when such professional has demonstrated competence through such qualifications, education, experience, and licensing as required for practice in this state by applicable provisions of Title 43 related to such profession; provided, however, that any such person shall be subject to the requirements of Code Section 12-7-19.

#### § 12-7-5. Adoption of rules and regulations for localities without ordinances

The board, by appropriate rules and regulations, shall adopt the procedures governing land-disturbing activities which are conducted in those counties and municipalities which do not have in effect an ordinance conforming to this chapter. Such rules and regulations shall be developed by the division in consultation with the commission and shall contain provisions which meet those minimum requirements set forth in Code Section 12-7-6.

# § 12-7-6. Best management practices; minimum requirements for rules, regulations, ordinances, or resolutions

(a) (1) Best management practices as set forth in subsection (b) of this Code section shall be required for all land-disturbing activities. Proper design, installation, and maintenance of

best management practices shall constitute a complete defense to any action by the director or to any other allegation of noncompliance with paragraph (2) of this subsection or any substantially similar terms contained in a permit for the discharge of storm water issued pursuant to subsection (f) of Code Section 12-5-30. As used in this subsection, the terms "proper design" and "properly designed" mean designed in accordance with the hydraulic design specifications contained in the "Manual for Erosion and Sediment Control in Georgia" specified in subsection (b) of this Code section.

- (2) A discharge of storm-water runoff from disturbed areas where best management practices have not been properly designed, installed, and maintained shall constitute a separate violation of any land-disturbing permit issued by a local issuing authority or of any state general permit issued by the division pursuant to subsection (f) of Code Section 12-5-30 for each day on which such discharge results in the turbidity of receiving waters being increased by more than 25 nephelometric turbidity units for waters supporting warm water fisheries or by more than ten nephelometric turbidity units for waters classified as trout waters. The turbidity of the receiving waters shall be measured in accordance with guidelines to be issued by the director. This paragraph shall not apply to any land disturbance associated with the construction of single-family homes which are not part of a larger common plan of development or sale unless the planned disturbance for such construction is equal to or greater than five acres.
- (3) Failure properly to design, install, or maintain best management practices shall constitute a violation of any land-disturbing permit issued by a local issuing authority or of any state general permit issued by the division pursuant to subsection (f) of Code Section 12-5-30 for each day on which such failure occurs.
- (4) The director may require, in accordance with regulations adopted by the board, reasonable and prudent monitoring of the turbidity level of receiving waters into which discharges from land-disturbing activities occur.
- (b) The rules and regulations, ordinances, or resolutions adopted pursuant to this chapter for the purpose of governing land-disturbing activities shall require, as a minimum, protections at least as stringent as the state general permit; and best management practices, including sound conservation and engineering practices to prevent and minimize erosion and resultant sedimentation, which are consistent with, and no less stringent than, those practices contained in the "Manual for Erosion and Sediment Control In Georgia" published by the State Soil and Water Conservation Commission as of January 1 of the year in which the land-disturbing activity was permitted, as well as the following:
- (1) Stripping of vegetation, regrading, and other development activities shall be conducted in such a manner so as to minimize erosion;
  - (2) Cut and fill operations must be kept to a minimum;
- (3) Development plans must conform to topography and soil type, so as to create the lowest practicable erosion potential;

- (4) Whenever feasible, natural vegetation shall be retained, protected, and supplemented;
- (5) The disturbed area and the duration of exposure to erosive elements shall be kept to a practicable minimum;
  - (6) Disturbed soil shall be stabilized as quickly as practicable;
- (7) Temporary vegetation or mulching shall be employed to protect exposed critical areas during development;
- (8) Permanent vegetation and structural erosion control measures must be installed as soon as practicable;
- (9) To the extent necessary, sediment in run-off water must be trapped by the use of debris basins, sediment basins, silt traps, or similar measures until the disturbed area is stabilized. As used in this paragraph, a disturbed area is stabilized when it is brought to a condition of continuous compliance with the requirements of this chapter;
- (10) Adequate provisions must be provided to minimize damage from surface water to the cut face of excavations or the sloping surfaces of fills;
  - (11) Cuts and fills may not endanger adjoining property;
- (12) Fills may not encroach upon natural watercourses or constructed channels in a manner so as to adversely affect other property owners;
- (13) Grading equipment must cross flowing streams by the means of bridges or culverts, except when such methods are not feasible, provided, in any case, that such crossings must be kept to a minimum;
- (14) Land-disturbing activity plans for erosion and sedimentation control shall include provisions for treatment or control of any source of sediments and adequate sedimentation control facilities to retain sediments on site or preclude sedimentation of adjacent waters beyond the levels specified in subsection (a) of this Code section;
- (15) (A) There is established a 25 foot buffer along the banks of all state waters, as measured horizontally from the point where vegetation has been wrested by normal stream flow or wave action, except:
  - (i) As provided by paragraphs (16) and (17) of this subsection;
  - (ii) Where the director determines to allow a variance that is at least as protective of natural resources and the environment;
  - (iii) Where otherwise allowed by the director pursuant to Code Section 12-2-8;

- (iv) Where a drainage structure or a roadway drainage structure must be constructed, provided that adequate erosion control measures are incorporated in the project plans and specifications and are implemented;
- (v) Along any ephemeral stream. As used in this division, the term "ephemeral stream" means a stream:
- (I) That under normal circumstances has water flowing only during and for a short duration after precipitation events;
- (II) That has the channel located above the ground-water table year round;
- (III) For which ground water is not a source of water; and
- (IV) For which runoff from precipitation is the primary source of water flow; or
- (vi) Where shoreline stabilization is installed; provided, however, that this exception shall be limited to the construction of bulkheads and sea walls only to the extent required to prevent the erosion of the shoreline. This exception shall be limited to Lake Oconee and Lake Sinclair and shall be limited to the duration of such construction.

Unless exempted under division (v) of this subparagraph, buffers of at least 25 feet established pursuant to Part 6 of Article 5 of Chapter 5 of this title shall remain in force unless a variance is granted by the director as provided in this paragraph.

- (B) No land-disturbing activities shall be conducted within any such buffer; and a buffer shall remain in its natural, undisturbed state of vegetation until all land-disturbing activities on the construction site are completed, except as otherwise provided by this paragraph. Once the final stabilization of the site is achieved, a buffer may be thinned or trimmed of vegetation as long as a protective vegetative cover remains to protect water quality and aquatic habitat and a natural canopy is left in sufficient quantity to keep shade on the stream bed; provided, however, that any person constructing a single-family residence, when such residence is constructed by or under contract with the owner for his or her own occupancy, may thin or trim vegetation in a buffer at any time as long as protective vegetative cover remains to protect water quality and aquatic habitat and a natural canopy is left in sufficient quantity to keep shade on the stream bed.
- (C) On or before December 31, 2004, the board shall adopt rules which contain specific criteria for the grant or denial by the director of requests for variances. After such date, no variance shall be granted by the director which is not consistent with the criteria contained in such rules. Such rules shall provide, at a minimum, that the director shall consider granting a variance in the following circumstances:
  - (i) Where a proposed land-disturbing activity within the buffer would require the landowner to acquire a permit from the United States Army Corps of Engineers under

Section 404 of the federal Water Pollution Control Act Amendment of 1972, 33 U.S.C. Section 1344, and the Corps of Engineers has approved a mitigation plan to be implemented as a condition of such a permit;

- (ii) Where the landowner provides a plan satisfactory to the director that shows that, even with the proposed land-disturbing activity within the buffer, the completed project will result in maintained or improved water quality downstream of the project; or
- (iii) Where a project with a proposed land-disturbing activity within the buffer is located in or upstream and within ten linear miles of a stream segment listed as impaired under Section 303(d) of the federal Water Pollution Control Act Amendment of 1972, 33 U.S.C. Section 1313(d) and the landowner provides a plan satisfactory to the director that shows that the completed project will result in maintained or improved water quality in such listed stream segment and that the project has no adverse impact relative to the pollutants of concern in such stream segment.

All projects covered under divisions (i), (ii), and (iii) of this subparagraph shall meet all criteria set forth in rules for specific variance criteria adopted by the board by December 31, 2004.

- (D) The buffer shall not apply to the following land-disturbing activities, provided that they occur at an angle, as measured from the point of crossing, within 25 degrees of perpendicular to the stream; cause a width of disturbance of not more than 50 feet within the buffer; and adequate erosion control measures are incorporated into the project plans and specifications and are implemented:
  - (i) Stream crossings for water lines; or
  - (ii) Stream crossings for sewer lines;
- (16) There is established a 50 foot buffer, as measured horizontally from the point where vegetation has been wrested by normal stream flow or wave action, along the banks of any state waters classified as "trout streams" pursuant to Article 2 of Chapter 5 of this title except where a roadway drainage structure must be constructed; provided, however, that small springs and streams classified as trout streams which discharge an average annual flow of 25 gallons per minute or less shall have a 25 foot buffer or they may be piped, at the discretion of the landowner, pursuant to the terms of a rule providing for a general variance promulgated by the board providing for notice to the division or local issuing authority of the location and extent of the piping and prescribed methodology for minimizing the impact of such piping and for measuring the volume of water discharged by the stream. Any such pipe must stop short of the downstream landowner's property, and the landowner must comply with the buffer requirement for any adjacent trout streams. The director may grant a variance from such buffer to allow land-disturbing activity, provided that adequate erosion control measures are incorporated in the project plans and specifications and are implemented. The following requirements shall apply to any such buffer:

- (A) No land-disturbing activities shall be conducted within a buffer and a buffer shall remain in its natural, undisturbed state of vegetation until all land-disturbing activities on the construction site are completed. Once the final stabilization of the site is achieved, a buffer may be thinned or trimmed of vegetation as long as a protective vegetative cover remains to protect water quality and aquatic habitat and a natural canopy is left in sufficient quantity to keep shade on the stream bed; provided, however, that any person constructing a single-family residence, when such residence is constructed by or under contract with the owner for his or her own occupancy, may thin or trim vegetation in a buffer at any time as long as protective vegetative cover remains to protect water quality and aquatic habitat and a natural canopy is left in sufficient quantity to keep shade on the stream bed;
- (B) On or before December 31, 2000, the board shall adopt rules which contain specific criteria for the grant or denial by the director of requests for variances. After such date, no variance shall be granted by the director which is not consistent with the criteria contained in such rules; provided, however, that, should the board fail to adopt rules which contain specific criteria for the grant or denial of requests for variances by the director on or before December 31, 2000, the authority of the director to issue such variances shall be suspended until the board adopts such rules; and
- (C) The buffer shall not apply to the following land-disturbing activities, provided that they occur at an angle, as measured from the point of crossing, within 25 degrees of perpendicular to the stream; they cause a width of disturbance of not more than 50 feet within the buffer; and adequate erosion control measures are incorporated into the project plans and specifications and are implemented:
  - (i) Stream crossings for water lines; or
  - (ii) Stream crossings for sewer lines; and
- (17) (A) There is established a 25 foot buffer along coastal marshlands, as measured horizontally from the coastal marshland-upland interface, as determined in accordance with Part 4 of Article 4 of Chapter 5 of this title, the "Coastal Marshlands Protection Act of 1970," and the rules and regulations promulgated thereunder, except:
  - (i) Where the director determines to allow a variance that is at least as protective of natural resources and the environment;
  - (ii) Where otherwise allowed by the director pursuant to Code Section 12-2-8;
  - (iii) Where an alteration within the buffer area has been authorized pursuant to Code Section 12-5-286;
  - (iv) For maintenance of any currently serviceable structure, landscaping, or hardscaping, including bridges, roads, parking lots, golf courses, golf cart paths, retaining walls, bulkheads, and patios; provided, however, that if such maintenance requires any land-disturbing activity, adequate erosion control measures are

incorporated into the project plans and specifications and such measures are fully implemented;

- (v) Where a drainage structure or roadway drainage structure is constructed or maintained; provided, however, that adequate erosion control measures are incorporated into the project plans and specifications and such measures are fully implemented;
- (vi) On the landward side of any currently serviceable shoreline stabilization structure; and
- (vii) For the maintenance of any manmade storm-water detention basin, golf course pond, or impoundment that is located entirely within the property of a single individual, partnership, or corporation; provided, however, that adequate erosion control measures are incorporated into the project plans and specifications and such measures are fully implemented.
- (B) No land-disturbing activity shall be conducted within any such buffer and a buffer shall remain in its current, undisturbed state of vegetation until all land-disturbing activities on the construction site are completed, except as otherwise provided by this paragraph. Once the final stabilization of the site is achieved, a buffer may be thinned or trimmed of vegetation so long as a protective vegetative cover remains to protect water quality and aquatic habitat; provided, however, that any person constructing a single-family residence, when such residence is constructed by or under contract with the owner for his or her own occupancy, may thin or trim vegetation in a buffer at any time so long as a protective vegetative cover remains to protect water quality and aquatic habitat.
- (C) On or before December 31, 2015, the board shall promulgate rules and regulations that:
  - (i) Contain criteria for the grant or denial by the director of requests for variances pursuant to this paragraph, including where an alteration within the buffer area has been authorized pursuant to a permit issued by the United States Army Corps of Engineers under Section 404 of the Federal Water Pollution Control Act of 1972, as amended, or Section 10 of the Rivers and Harbors Act of 1899; provided, however, that adequate erosion control measures are incorporated into the project plans and specifications and such measures are fully implemented; and
  - (ii) Provide for variances by rule, subject to specified conditions, for certain categories of activities within the buffer that will have minimal impact on the water quality or aquatic habitat of the adjacent marsh, including where the area within the buffer is not more than 500 square feet; provided, however, that adequate erosion control measures are incorporated into the project plans and specifications and such measures are fully implemented.
  - (D) The board may adopt rules and regulations that provide for an expedited process

for certain categories of activities within the buffer based on the size, scope, location, and character of the proposed activity within the buffer.

- (E) The buffer requirements of this paragraph shall not apply to crossings for utility lines that cause a width of disturbance of not more than 50 feet within the buffer; provided, however, that adequate erosion control measures are incorporated into the project plans and specifications and such measures are fully implemented.
  - (F) The buffer shall not apply to:
    - (i) Any land-disturbing activity conducted pursuant to and in compliance with a valid and effective land-disturbing permit issued subsequent to April 22, 2014, and prior to December 31, 2015; provided, however, that adequate erosion control measures are incorporated into the project plans and specifications and such measures are fully implemented; or
    - (ii) Any lot for which the preliminary plat has been approved prior to December 31, 2015, if roadways, bridges, or water and sewer lines have been extended to such lot prior to December 31, 2015, and if the requirement to maintain a 25 foot buffer would consume at least 18 percent of the high ground of the platted lot otherwise available for development; provided, however, that adequate erosion control measures are incorporated into the project plans and specifications and such measures are fully implemented.
- (c) Nothing contained in this chapter shall prevent any local issuing authority from adopting rules and regulations, ordinances, or resolutions which contain stream buffer requirements that exceed the minimum requirements in subsection (b) of this Code section.
- (d) The fact that land-disturbing activity for which a permit has been issued results in injury to the property of another shall neither constitute proof of nor create a presumption of a violation of the standards provided for in this Code section or the terms of the permit.

# § 12-7-7. Permit or notice of intent required for land-disturbing activities; approval of application and issuance of permit; denial of permit; bond requirement

- (a) No land-disturbing activities shall be conducted in this state, except those land-disturbing activities provided for in Code Section 12-7-17, without the operator first securing a permit from a local issuing authority or providing notice of intent to the division as required by this Code section.
- (b) In those counties and municipalities which are certified as local issuing authorities pursuant to subsection (a) of Code Section 12-7-8:
- (1) The application for such permit shall be made to and the permit shall be issued by the governing authority of the county wherein such land-disturbing activities are to occur, in the

event that such activities will occur outside the corporate limits of a municipality;

- (2) In those instances where such activities will occur within the corporate limits of any municipality, the application for such permit shall be made to and the permit shall be issued by the governing authority of the municipality in which such land-disturbing activities are to occur; and
  - (3) The local issuing authority shall conduct inspections and enforce the permits it issues.
- (c) In those counties and municipalities which are not certified pursuant to subsection (a) of Code Section 12-7-8, the terms of the state general permit shall apply, those terms shall be enforced by the division, and no individual land-disturbing activity permit under this Code section will be required; provided, however, that notice of intent shall be submitted to the division prior to commencement of any land-disturbing activities under the state general permit in any of such uncertified counties or municipalities.
- (d) (1) Fees assessed pursuant to paragraph (5) of subsection (a) of Code Section 12-5-23 shall be calculated and paid by the primary permittee as defined in the state general permit for each acre of land-disturbing activity included in the planned development or each phase of development.
- (2) In a jurisdiction that is certified pursuant to subsection (a) of Code Section 12-7-8, half of any such fees levied shall be submitted by the applicant to the local issuing authority and half of such fees shall be submitted to the division; except that any and all fees due from an entity which is required to give notice pursuant to paragraph (9) or (10) of Code Section 12-7-17 shall be submitted in full to the division, regardless of the existence of a local issuing authority in the jurisdiction. In a jurisdiction where there is no local issuing authority, the full fee shall be submitted to the division.
- (e) Except as provided in this subsection, no permit shall be issued pursuant to subsection (b) of this Code section unless the erosion and sediment control plan has been approved by the appropriate district as is required by Code Section 12-7-10. When the governing authority of a county or municipality lying within the boundaries of the district demonstrates capabilities to review and approve an erosion and sediment control plan and requests an agreement with the district to conduct such review and approval, the district, with the concurrence of the commission, shall enter into an agreement which allows the governing authority to conduct review and approval without referring the application and plan to the district, if such governing authority meets the conditions specified by the district as set forth in the agreement. A district may not enter into an agreement authorized in this Code section with the governing authority of any county or municipality which is not certified pursuant to subsection (a) of Code Section 12-7-8.
- (f) (1) If a permit applicant has had two or more violations of previous permits or this Code section within three years prior to the date of filing of the application under consideration, the local issuing authority may deny the permit application.

(2) The local issuing authority may require the permit applicant to post a bond in the form of government security, cash, irrevocable letter of credit, or any combination thereof up to, but not exceeding, \$3,000.00 per acre of the proposed land-disturbing activity, prior to issuing the permit. If the applicant does not comply with this Code section or with the conditions of the permit after issuance, the local issuing authority may call the bond or any part thereof to be forfeited and may use the proceeds to hire a contractor to stabilize the site of the land-disturbing activity and bring it into compliance. This subsection shall not apply unless there is in effect an ordinance or statute specifically providing for hearing and judicial review of any determination or order of the local issuing authority with respect to alleged permit violations.

# § 12-7-7.1. Erosion and sediment control plan prepared; completion; implementation

- (a) As used in this Code section, the term "contractor" means the individual, firm, corporation, or combination thereof or governmental organization contracting with the Department of Transportation or State Road and Tollway Authority for the performance of prescribed work.
- (b) (1) In addition to the requirements of Code Section 12-7-6, the Department of Transportation or the State Road and Tollway Authority after July 1, 2003, shall not contract for land-disturbing activity on any construction or maintenance project that will disturb one or more contiguous acres of land until an erosion and sediment control plan for such project has been prepared and accepted pursuant to this Code section.
- (2) Through its own forces or by means of the acquisition of professional service pursuant to the provisions of Chapter 22 of Title 50, the Department of Transportation or the State Road and Tollway Authority shall be responsible for the preparation of an erosion and sediment control plan for any construction or maintenance project as required by paragraph (1) of this subsection. Any consultant providing such professional service shall be prequalified by the Department of Transportation as a responsible bidder for the design of erosion and sediment control plans. The division shall assist the Department of Transportation in developing the prequalification approval process for purposes of this subsection.
- (c) Upon completion of a proposed plan, the same shall be submitted to the division for review and comment as required by the state general permit.
- (d) (1) All bidders for any construction or maintenance project subject to this Code section shall review and submit with their bid proposal a cost estimate as a separate bid for the implementation of the plan, it being understood that the contractor may utilize either its own personnel and resources, qualified subcontractors, or both for implementation of the plan. All contractors and subcontractors for such project shall be prequalified by the Department of Transportation as a responsible bidder for the installation of erosion and

sediment control devices in accordance with a plan. The division shall assist the Department of Transportation in developing the prequalification approval process for purposes of this subsection.

- (2) The contractor for a construction or maintenance project subject to this Code section shall be responsible for implementing the plan on the awarded project. Payment to any contractor under any contract for implementing any part or all of any plan shall not be on a lump sum basis; rather, such payment shall be based upon unit prices for specific quantities of work performed pursuant to the approved erosion and sediment control plan plus any additional quantities of completed work necessitated by project conditions affecting erosion and sediment control, including without limitation soil types and weather conditions. Charges for all maintenance and cleaning of erosion and sediment control devices shall likewise be paid on a unit price basis.
- (e) (1) Through the services of independent consultants, contractors, or subcontractors, or by its own forces, the Department of Transportation shall monitor the water quality and inspect the installation and maintenance of the best management practices in accordance with the plan. All such consultants, contractors, or subcontractors shall be prequalified by the Department of Transportation as a responsible bidder for the inspection of such best management practices and shall have the necessary expertise to determine that such practices are being installed and maintained in accordance with the plan. The division shall assist the Department of Transportation in developing the prequalification approval process for purposes of this subsection.
- (2) Proper design, installation, and maintenance of best management practices shall constitute a complete defense to any action by the director or to any other allegation of noncompliance with paragraph (2) of subsection (a) of Code Section 12-7-6.
- (3) If deficiencies in the plan or installation or maintenance of best management practices are discovered during the inspection, the Department of Transportation or the State Road and Tollway Authority shall determine the appropriate corrective action. Further, the Department of Transportation or State Road and Tollway Authority may require the consultant to amend the plan or the contractor to change its procedures by change order or supplemental agreement in order to institute such changes as may be necessary to correct any errors or deficiencies in the plan, the implementation of the plan, or the maintenance of the best management practices.
- (4) The division, the Department of Transportation, or the State Road and Tollway Authority shall control or coordinate the work of its employees inspecting any project so as to prevent any delay of, interference with, or hindrance to any contractor performing land-disturbing activity on any project subject to the provisions of this Code section.
- (f) (1) There shall be an Erosion and Sediment Control Overview Council which shall approve the Manual for Erosion and Sediment Control in Georgia prior to publication by the commission. In addition, the council shall provide guidance on the best management practices for implementing any erosion and sediment control plan for purposes of this Code

section. The council shall be composed of nine members, including one member of the House of Representatives who shall be appointed by the Speaker of the House of Representatives and serve at the pleasure thereof; one member of the Senate who shall be appointed by the Lieutenant Governor and serve at the pleasure thereof; and seven members who shall be appointed by the Governor and serve at the pleasure thereof, including one employee each from the Department of Transportation, the Environmental Protection Division of the Department of Natural Resources, and the State Road and Tollway Authority, a professional engineer licensed to practice in this state from a private engineering consulting firm practicing environmental engineering, one representative of the highway contracting industry certified by the Department of Transportation, one representative of the electric utility industry, and a chairperson. The council shall meet prior to December 1, 2015, to approve the most current version of the manual and at all other times as necessary to approve any subsequent changes or updates to the manual prior to its implementation. Such meetings shall be held at the call of the chairperson. Each councilmember shall receive a daily allowance in the amount specified in subsection (b) of Code Section 45-7-21; provided, however, that any full-time state employee serving on the council shall draw no compensation but shall receive necessary expenses. The commissioner is authorized to pay such compensation and expenses from department funds.

- (2) The council may develop recommendations governing the preparation of plans and the installation and maintenance of best management practices. If a dispute concerning the requirements of this Code section should arise, the Erosion and Sediment Control Overview Council shall mediate the dispute.
- (g) Nothing in this Code section shall be construed to affect the division's authority under Article 2 of Chapter 5 of this title, the "Georgia Water Quality Control Act."

# § 12-7-8. Certification of locality as local issuing authority; periodic review; procedure for revoking certification; enforcement actions

- (a) (1) If a county or municipality has enacted ordinances which meet or exceed the standards, requirements, and provisions of this chapter and the state general permit, except that the standards, requirements, and provisions of the ordinances for monitoring, reporting, inspections, design standards, turbidity standards, education and training, and project size thresholds with regard to education and training requirements shall not exceed the state general permit requirements, and which are enforceable by such county or municipality, and if a county or municipality documents that it employs qualified personnel to implement enacted ordinances, the director may certify such county or municipality as a local issuing authority for the purposes of this chapter.
- (2) A local issuing authority shall regulate both primary and secondary permittees as such terms are defined in the state general permit. Primary permittees shall be responsible for installation and maintenance of best management practices where the primary permittee is conducting land-disturbing activities. Secondary permittees shall be responsible for

installation and maintenance of best management practices where the secondary permittee is conducting land-disturbing activities. A local issuing authority must review, revise, or amend its ordinances within 12 months of any amendment to this chapter.

- (3) Any land-disturbing activities by a local issuing authority shall be subject to the same requirements of the ordinances such local issuing authority adopted pursuant to this chapter as are applied to private persons, and the division shall enforce such requirements upon the local issuing authority.
- (b) The districts or the commission or both shall review semi-annually the actions of counties and municipalities which have been certified as local issuing authorities pursuant to subsection (a) of this Code section. The districts or the commission or both may provide technical assistance to any county or municipality for the purpose of improving the effectiveness of the county's or municipality's erosion and sedimentation control program. The districts or the commission shall notify the division and request investigation by the division if any deficient or ineffective local program is found.
- (c) The board, on or before December 31, 2003, shall promulgate rules and regulations setting forth the requirements and standards for certification and the procedures for decertification of a local issuing authority. The division may periodically review the actions of counties and municipalities which have been certified as local issuing authorities pursuant to subsection (a) of this Code section. Such review may include, but shall not be limited to, review of the administration and enforcement of and compliance with a governing authority's ordinances and review of conformance with an agreement, if any, between the district and the governing authority. If such review indicates that the governing authority of any county or municipality certified pursuant to subsection (a) of this Code section has not administered, enforced, or complied with its ordinances or has not conducted the program in accordance with any agreement entered into pursuant to subsection (e) of Code Section 12-7-7, the division shall notify the governing authority of the county or municipality in writing. The governing authority of any county or municipality so notified shall have 90 days within which to take the necessary corrective action to retain certification as a local issuing authority. If the county or municipality does not take necessary corrective action within 90 days after notification by the division, the division shall revoke the certification of the county or municipality as a local issuing authority.
- (d) The director may determine that the public interest requires initiation of an enforcement action by the division. Where such a determination is made and the local issuing authority has failed to secure compliance, the director may implement the board's rules and seek compliance under provisions of Code Sections 12-7-12 through 12-7-15. For purposes of this subsection, enforcement actions taken by the division pursuant to Code Sections 12-7-12 through 12-7-15 shall not require prior revocation of certification of the county or municipality as a local issuing authority.

# § 12-7-9. Applications for permits; erosion and sediment control plans and data; time for issuance or denial

- (a) Applications for permits shall be submitted in accordance with this chapter and the rules and regulations, ordinances, and resolutions adopted pursuant to this chapter. Such applications shall be accompanied by the applicant's erosion and sediment control plans and by such supportive data as will affirmatively demonstrate that the land-disturbing activity proposed will be carried out in such a manner that the minimum requirements set forth in Code Section 12-7-6 shall be met. All applications shall contain a certification stating that the plan preparer or the designee thereof visited the site prior to creation of the plan or that such a visit was not required in accordance with rules and regulations established by the board.
- (b) No permit shall be issued to any applicant unless the local issuing authority affirmatively determines that the plan embracing such activities meets the requirements of Code Section 12-7-6. All applicable fees shall be paid prior to issuance of the land disturbance permit by the local issuing authority.
- (c) Permits shall be issued or denied as soon as practicable after the application therefor has been filed with the local issuing authority, but in any event not later than 45 days thereafter.

#### § 12-7-10. Referral of application and plan to district; time for action

Except as otherwise provided by Code Section 12-7-7, immediately upon receipt of an application for a permit the application and plan for sediment and erosion control shall be referred to the appropriate district wherein such land-disturbing activities are proposed to take place, for its review and approval or disapproval concerning the adequacy of the erosion and sediment control plan proposed by the applicant. A district shall approve or disapprove a plan within 35 days of receipt. Failure of a district to act within 35 days shall be considered an approval of the pending plan.

# § 12-7-11. Statement of reasons for denial of permit required; conditions for approval; suspension, revocation, or modification of permit

- (a) Within the time specified by Code Section 12-7-9, the local issuing authority shall issue or deny the permit. The local issuing authority, upon denial of a permit, shall state its reasons for the denial, setting forth specifically wherein such application is found to be deficient. Any land-disturbing activity permitted under this chapter shall be carried out in accordance with this chapter and the ordinance, resolution, or rules and regulations adopted and promulgated pursuant to this chapter. The local issuing authority shall specify on the permit the conditions under which the activity may be undertaken.
- (b) The permit may be suspended, revoked, or modified by the local issuing authority, as to

all or any portion of the land affected by the plan, upon a finding that the holder or his or her successor in title is not in compliance with the approved erosion and sediment control plan or that the holder or his or her successor in title is in violation of this chapter or any ordinance, resolution, rule, or regulation adopted or promulgated pursuant to this chapter. A holder of a permit shall notify any successor in title to him or her as to all or any portion of the land affected by the approved plan of the conditions contained in the permit.

#### § 12-7-12. Orders directed to violators; stop work order procedures

- (a) Except as provided in subsection (d) of this Code section, whenever the director has reason to believe that a violation of any provision of this chapter, any rule or regulation of the board, or any order of the director has occurred in a county or municipality which is not certified pursuant to subsection (a) of Code Section 12-7-8, the director may issue an order directed to such violator or violators. The order shall specify the provisions of this chapter or the rules or regulations or order alleged to have been violated and may require that land-disturbing activity be stopped until necessary corrective action and mitigation have been taken or may require that necessary corrective action and mitigation be taken within a reasonable time to be prescribed in the order. Any order issued by the director under this Code section shall be signed by the director. Any such order shall become final unless the person or persons named therein request, in writing, a hearing pursuant to Code Section 12-7-16.
- (b) Except as provided in subsection (d) of this Code section, whenever a local issuing authority has reason to believe that a violation of any provision of a local ordinance or resolution has occurred within the jurisdiction of the local issuing authority, the local issuing authority may require that land-disturbing activity be stopped until necessary corrective action and mitigation have been taken or may require that necessary corrective action and mitigation be taken within a reasonable time.
- (c) The following procedures shall apply to the issuances of stop work orders:
- (1) For the first and second violations of the provisions of this chapter, the director or the local issuing authority shall issue a written warning to the violator. The violator shall have five days to correct the violation. If the violation is not corrected within five days, the director or local issuing authority shall issue a stop work order requiring that land-disturbing activities be stopped until necessary corrective action or mitigation has occurred; provided, however, that, if the violation presents an imminent threat to public health or waters of the state, the director or local issuing authority shall issue an immediate stop work order in lieu of a warning;
- (2) For a third and each subsequent violation, the director or local issuing authority shall issue an immediate stop work order; and
  - (3) All stop work orders shall be effective immediately upon issuance and shall be in effect

until the necessary corrective action or mitigation has occurred.

(d) When a violation of this chapter in the form of taking action without a permit, failure to maintain a stream buffer, or significant amounts of sediment, as determined by the local issuing authority or by the director or his or her designee, have been or are being discharged into state waters and where best management practices have not been properly designed, installed, and maintained, a stop work order shall be issued by the local issuing authority or by the director or his or her designee. All such stop work orders shall be effective immediately upon issuance and shall be in effect until the necessary corrective action or mitigation has occurred. Such stop work orders shall apply to all land-disturbing activity on the site with the exception of the installation and maintenance of temporary or permanent erosion and sediment controls.

#### § 12-7-13. Injunctions

Whenever, in the judgment of the director, any person has engaged in or is about to engage in any act or practice which constitutes or would constitute a violation of this chapter, the rules and regulations adopted pursuant to this chapter, or any order or permit conditions in a county or municipality which is not certified pursuant to subsection (a) of Code Section 12-7-8, he or she may make application to the superior court of the county where such person resides or, if such person is a nonresident of the state, to the superior court of the county in which the violative act or practice has been or is about to be engaged in for an order enjoining such act or practice or for an order requiring compliance with this chapter, the rules and regulations adopted pursuant to this chapter, or the order or permit condition. Upon a showing by the director that such person has engaged in or is about to engage in any such violative act or practice, a permanent or temporary injunction, restraining order, or other order shall be granted without the necessity of showing the lack of an adequate remedy at law.

# § 12-7-14. Actions to restrain imminent danger; emergency orders; duration of effectiveness of orders

- (a) Notwithstanding any other provision of this chapter to the contrary, upon receipt of evidence that certain land-disturbing activities occurring in a municipality or county which is not certified pursuant to subsection (a) of Code Section 12-7-8 are presenting an imminent and substantial danger to the environment or to the health of humans, the director may bring an action as provided in Code Section 12-7-13 to restrain immediately any person causing or contributing to the danger caused by such land-disturbing activities or to take such other action as may be necessary.
- (b) If it is not practicable to assure prompt protection of the environment or the health of humans solely by commencement of such a civil action, the director may issue such emergency orders as may be necessary to protect the environment or the health of humans

who are or may be affected by such land-disturbing activities. Notwithstanding any other provision of this chapter, such order shall be immediately effective for a period of not more than 48 hours, unless the director brings an action under subsection (a) of this Code section before the expiration of such period. Whenever the director brings such an action within such period, such order shall be effective for such period of time as may be authorized by the court pending litigation or thereafter.

#### § 12-7-15. Civil penalty

Any person who violates any provision of this chapter, the rules and regulations adopted pursuant to this chapter, or any permit condition or limitation established pursuant to this chapter or who negligently or intentionally fails or refuses to comply with any final or emergency order of the director issued as provided in this chapter shall be liable for a civil penalty not to exceed \$2,500.00 per day. For the purpose of enforcing the provisions of this chapter, notwithstanding any provision in any city charter to the contrary, municipal courts shall be authorized to impose a penalty not to exceed \$2,500.00 for each violation. Notwithstanding any limitation of law as to penalties which can be assessed for violations of county ordinances, any magistrate court or any other court of competent jurisdiction trying cases brought as violations of this chapter under county ordinances approved under this chapter shall be authorized to impose penalties for such violations not to exceed \$2,500.00 for each violation. Each day during which the violation or failure or refusal to comply continues shall be a separate violation.

#### § 12-7-16. Hearings and review

All hearings on and review of contested matters, orders, or permits issued by or filed against the director and all hearings on and review of any other enforcement actions or orders initiated by the director under this chapter shall be provided and conducted in accordance with subsection (c) of Code Section 12-2-2. The hearing and review procedure provided in this Code section is to the exclusion of all other means of hearings or review.

#### § 12-7-17. Exemptions

This chapter shall not apply to the following activities:

- (1) Surface mining, as the same is defined in Code Section 12-4-72;
- (2) Granite guarrying and land clearing for such guarrying;
- (3) Such minor land-disturbing activities as home gardens and individual home landscaping, repairs, maintenance work, fences, and other related activities which result in

minor soil erosion;

- (4) The construction of single-family residences, when such construction disturbs less than one acre and is not a part of a larger common plan of development or sale with a planned disturbance of equal to or greater than one acre and not otherwise exempted under this paragraph; provided, however, that construction of any such residence shall conform to the minimum requirements as set forth in subsection (b) of Code Section 12-7-6 and this paragraph. For single-family residence construction covered by the provisions of this paragraph, there shall be a buffer zone between the residence and any state waters classified as trout streams pursuant to Article 2 of Chapter 5 of this title. In any such buffer zone, no land-disturbing activity shall be constructed between the residence and the point where vegetation has been wrested by normal stream flow or wave action from the banks of the trout waters. For primary trout waters, the buffer zone shall be at least 50 horizontal feet, and no variance to a smaller buffer shall be granted. For secondary trout waters, the buffer zone shall be at least 50 horizontal feet, but the director may grant variances to no less than 25 feet. Regardless of whether a trout stream is primary or secondary, for first order trout waters, which are streams into which no other streams flow except for springs, the buffer shall be at least 25 horizontal feet, and no variance to a smaller buffer shall be granted. The minimum requirements of subsection (b) of Code Section 12-7-6 and the buffer zones provided by this paragraph shall be enforced by the issuing authority;
- (5) Agricultural operations as defined in Code Section 1-3-3 to include those practices involving the establishment, cultivation, or harvesting of products of the field or orchard; the preparation and planting of pasture land; farm ponds; dairy operations; livestock and poultry management practices; and the construction of farm buildings;
- (6) Forestry land management practices, including harvesting; provided, however, that when such exempt forestry practices cause or result in land-disturbing or other activities otherwise prohibited in a buffer, as established in paragraphs (15) and (16) of subsection (b) of Code Section 12-7-6, no other land-disturbing activities, except for normal forest management practices, shall be allowed on the entire property upon which the forestry practices were conducted for a period of three years after the completion of such forestry practices;
- (7) Any project carried out under the technical supervision of the Natural Resources Conservation Service of the United States Department of Agriculture;
- (8) Any project involving less than one acre of disturbed area; provided, however, that this exemption shall not apply to any land-disturbing activity within a larger common plan of development or sale with a planned disturbance of equal to or greater than one acre or within 200 feet of the bank of any state waters, and for purposes of this paragraph, "state waters" excludes channels and drainageways which have water in them only during and immediately after rainfall events and intermittent streams which do not have water in them year round; provided, however, that any person responsible for a project which involves less than one acre, which involves land-disturbing activity, and which is within 200 feet of any such excluded channel or drainageway must prevent sediment from moving beyond the

boundaries of the property on which such project is located and provided, further, that nothing contained in this chapter shall prevent a city or county which is a local issuing authority from regulating any such project which is not specifically exempted by paragraph (1), (2), (3), (4), (5), (6), (7), (9), or (10) of this Code section;

- (9) Construction or maintenance projects, or both, undertaken or financed in whole or in part, or both, by the Department of Transportation, the Georgia Highway Authority, or the State Road and Tollway Authority; or any road construction or maintenance project, or both, undertaken by any county or municipality; provided, however, that construction or maintenance projects of the Department of Transportation or the State Road and Tollway Authority which disturb one or more contiguous acres of land shall be subject to the provisions of Code Section 12-7-7.1; except where the Department of Transportation, the Georgia Highway Authority, or the State Road and Tollway Authority is a secondary permittee for a project located within a larger common plan of development or sale under the state general permit, in which case a copy of a notice of intent under the state general permit shall be submitted to the local issuing authority, the local issuing authority shall enforce compliance with the minimum requirements set forth in Code Section 12-7-6 as if a permit had been issued, and violations shall be subject to the same penalties as violations by permit holders;
- (10) Any land-disturbing activities conducted by any electric membership corporation or municipal electrical system or any public utility under the regulatory jurisdiction of the Public Service Commission, any utility under the regulatory jurisdiction of the Federal Energy Regulatory Commission, any cable television system as defined in Code Section 36-18-1, or any agency or instrumentality of the United States engaged in the generation, transmission, or distribution of power; except where an electric membership corporation or municipal electrical system or any public utility under the regulatory jurisdiction of the Public Service Commission, any utility under the regulatory jurisdiction of the Federal Energy Regulatory Commission, any cable television system as defined in Code Section 36-18-1, or any agency or instrumentality of the United States engaged in the generation, transmission, or distribution of power is a secondary permittee for a project located within a larger common plan of development or sale under the state general permit, in which case the local issuing authority shall enforce compliance with the minimum requirements set forth in Code Section 12-7-6 as if a permit had been issued, and violations shall be subject to the same penalties as violations by permit holders; and
  - (11) Public water system reservoirs.

# § 12-7-18. Effect of chapter on requirements of the "Georgia Water Quality Control Act."

No provision of this chapter shall authorize any person to violate Article 2 of Chapter 5 of this title, the "Georgia Water Quality Control Act," or the rules and regulations promulgated

and approved under said article or to pollute any waters of this state as defined in said article.

# § 12-7-19. Education and training requirements; required programs; instructor qualifications; expiration of certification

- (a) (1) Persons involved in land development design, review, permitting, construction, monitoring, or inspection or any land-disturbing activity shall meet the education and training certification requirements, dependent on his or her level of involvement with the process, as developed by the commission in accordance with this Code section and in consultation with the division and the Stakeholder Advisory Board created pursuant to Code Section 12-7-20.
- (2) On or after May 14, 2007, for each site on which land-disturbing activity occurs, each entity or person acting as either a primary, secondary, or tertiary permittee, as defined in the state general permit, shall have as a minimum one person who is in responsible charge of erosion and sedimentation control activities on behalf of said entity or person and meets the applicable education or training certification requirements developed by the commission present on site whenever land-disturbing activities are conducted on that site. A project site shall herein be defined as any land disturbance site or multiple sites within a larger common plan of development or sale permitted by an owner or operator for compliance with the state general permit.
- (3) Persons or entities involved in projects not requiring a state general permit but otherwise requiring certified personnel on site may contract with certified persons to meet the requirements of this chapter.
- (4) If a state general permittee who has operational control of land-disturbing activities for a site has met the certification requirements of paragraph (1) of subsection (b) of this Code section, then any person or entity involved in land-disturbing activity at that site and operating in a subcontractor capacity for such permittee shall have until December 31, 2007, to meet those educational requirements specified in paragraph (4) of subsection (b) of Code Section 12-7-19 and shall not be required to meet any educational requirements that exceed those specified in said paragraph.
- (b) No less than the following training programs shall be established:
- (1) A fundamentals seminar (Level 1) will be established which provides sufficient training to all participants as to the applicable laws, requirements, processes, and latest means and methods recognized by this state to effectively control erosion and sedimentation;
- (2) An advanced fundamentals seminar (Level 1) will be established which provides additional details of installation and maintenance of best management practices for both regulatory and nonregulatory inspectors and others;

- (3) An introduction to design seminar (Level 2) will be established which provides required training to design and review a successful erosion, sedimentation, and pollution control plan;
- (4) An awareness seminar (Level 1) will be established which does not exceed two hours in duration and which provides information regarding the erosion and sediment control practices and processes in the state and which will include an overview of the systems, laws, and roles of the participants; and
- (5) A trainer and instructor seminar will be established for both Level 1 and Level 2 trainers and instructors which will provide the minimum training as to applicable laws and best management practices and design of erosion, sedimentation, and pollution control plans in this state.
- (c) Trainer and instructor qualifications will be established with the following minimum requirements:
- (1) Level 1 trainers and instructors shall meet at least the following minimum requirements and any other requirements as set by the commission:
- (A) Education: four-year college degree or five years' experience in the field of erosion and sediment control;
- (B) Experience: five-years' experience in the field of erosion and sediment control. Where years of experience is used in lieu of the education requirement of subparagraph (A) of this paragraph, a total of ten years' field experience is required;
  - (C) Approval by the commission and the Stakeholder Advisory Board; and
- (D) Successful completion of the Level 1 trainer and instructor seminar found in paragraph (5) of subsection (b) of this Code section; and
- (2) Level 2 trainers and instructors shall meet at least the minimum requirements of a Level 1 trainer or instructor, any other requirements as set by the commission, and successful completion of the Level 2 trainer and instructor seminar created under paragraph (5) of subsection (b) of this Code section.
- (d) In addition to the requirements of subsection (c) of this Code section, the commission shall establish and any person desirous of holding certification must obtain a passing grade as established by the Stakeholder Advisory Board on a final exam covering the material taught in each mandatory seminar; provided, however, that there shall be no final exam requirement for purposes of paragraph (4) of subsection (b) of this Code section. Final exams may, at the discretion of the commission, serve in lieu of attendance at the seminar. Any person shall be authorized to administer a final examination for any seminar for which he or she was the instructor.

- (e) (1) A certification provided by achieving the requirements established by the commission shall expire no later than three years after its issuance.
- (2) A certified individual shall be required to attend and participate in at least four hours of approved continuing education courses, as established by the commission, every three years.
- (3) A certification may be extended or renewed by meeting requirements established by the commission.
- (4) Revocation procedures may be established by the commission in consultation with the division and the Stakeholder Advisory Board.

#### § 12-7-20. Creation of Stakeholder Advisory Board; responsibilities; procedures

- (a) There shall be a Stakeholder Advisory Board to consist of not more than 13 members.
- (b) Members shall be appointed by the Governor, shall serve at the pleasure thereof, and shall represent the following interests:
  - (1) The division;
  - (2) The commission;
  - (3) Soil and water conservation districts;
  - (4) The Department of Transportation;
  - (5) Municipal governments;
  - (6) County governments;
  - (7) Public utilities;
  - (8) The engineering and design community;
  - (9) The construction community;
  - (10) The development community;
  - (11) The environmental community;
  - (12) The Erosion and Sediment Control Overview Council; and

- (13) Educators.
- (c) The Stakeholder Advisory Board shall elect one of its members as chairperson. The chairperson shall call all meetings of the Stakeholder Advisory Board.
- (d) The Stakeholder Advisory Board shall be responsible for working together with the division and the commission to establish, evaluate, and maintain the education and training program established pursuant to Code Section 12-7-19, including but not limited to reviewing course curricula, educational materials, and exam and testing procedures; evaluating trainer and instructor qualifications; and reviewing audit results performed by the commission.
- (e) The Stakeholder Advisory Board may conduct such meetings at such places and at such times as it may deem necessary or convenient to enable it to exercise fully and effectively its powers, perform its duties, and accomplish the objectives and purposes of this Code section. Meetings shall be held on the written notice of the chairperson. The notice of a meeting shall set forth the date, time, and place of the meeting. Minutes shall be kept of all meetings.
- (f) A majority of the members shall constitute a quorum of the Stakeholder Advisory Board. The powers and duties of the Stakeholder Advisory Board shall be transacted, exercised, and performed only pursuant to an affirmative vote of a majority of those members present at a meeting at which a quorum is present.
- (g) Members of the Stakeholder Advisory Board shall not be entitled to any compensation for the rendering of their services to the Stakeholder Advisory Board.

# § 12-7-21. Appointment of panel to study controls implemented pursuant to chapter; procedure and operation of panel


Reserved.

#### § 12-7-22. Electronic filing and reporting system

In order to achieve efficiencies and economies for both the division and the regulated community by the use of electronic filing for certain application and reporting requirements of this chapter and National Pollution Discharge Elimination System permits, the division and the Pollution Prevention Assistance Division of the department shall jointly work toward implementing such an electronic filing and reporting system as soon as practicable and allowable under federal regulations.

# Insert Tab 3 State Waters

# Back of Tab







#### **Definition**

Per O.C.G.A. 12-7-3(16)

"State waters" includes any and all rivers, streams, creeks, branches, lakes, reservoirs, ponds, drainage systems, springs, wells, and other bodies of surface or subsurface water, natural or artificial, lying within or forming a part of the boundaries of the state, which are not entirely confined and retained completely upon the property of a single individual, partnership, or corporation.

4

## Agency Roles

GA Environmental Protection Division

- Reviews buffer variance applications
- Issues buffer variances for statemandated buffers
- State waters determinations (where there is no certified LIA)

Local Issuing

- Can incorporate additional stream buffers (more stringent than state buffers)
  Can issue variances
- for their own buffers
- State water determinations

5

#### Who Determines State Waters?

- ▶ For projects <u>regulated</u> by a certified Local Issuing Authority (LIA), the LIA is responsible for determining State Waters
- For projects that are <u>exempt</u> from local Erosion & Sediment Control Ordinances and <u>not</u> <u>regulated</u> by a LIA, the GA EPD is responsible for determining State Waters
- The Buffer Variance application must include a letter from the LIA, stating that the LIA has visited the site and determined the presence of State Waters that require a buffer

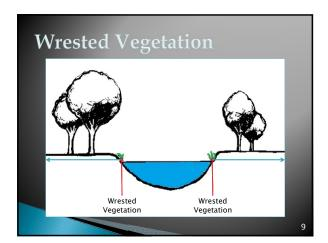
#### **Important Terms - Buffer**

- The State-mandated buffer requirements apply to State Waters that have wrested vegetation by normal stream flow
- Buffer (Per O.C.G.A. 12-7-3(2))
   "The area of land immediately adjacent to the banks of State Waters in its natural state of vegetation, which facilitates, when properly vegetated, the protection of water quality and aquatic habitat."
- ▶ The State-mandated stream buffers are measured horizontally from the point where vegetation has been wrested by "normal stream flow" or "wave action"

7


#### Important Terms - Wrested Vegetation


- The State mandated buffer requirements apply to State Waters that have wrested vegetation by normal stream flow
- Wrested vegetation = movement of water that removes soil, debris, and vegetation, creating a clear demarcation between water flow and vegetative growth









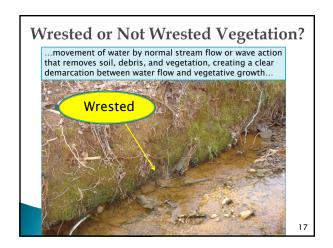















# ...movement of water by normal stream flow or wave action that removes soil, debris, and vegetation, creating a clear demarcation between water flow and vegetative growth... The absence of wrested vegetation can be due to completely vegetated banks and/or bottoms (excluding aquatic vegetation), rip rap or a solid bulkhead, seawall, or retaining wall.

#### Important Terms - Normal Stream Flow

- The State mandated buffer requirements apply to State Waters that have wrested vegetation by normal stream flow
- Normal Stream Flow (Per Rule 391-3-7-.01(w))
  - For non-trout waters only, any stream flow that consists solely of base flow or consists of both base flow and direct runoff during any period of the year
    - Base Flow the discharge that enters the stream channel through the soil. This includes spring flow into streams.
    - Direct runoff the water entering stream channels promptly after rainfalls or snow melts

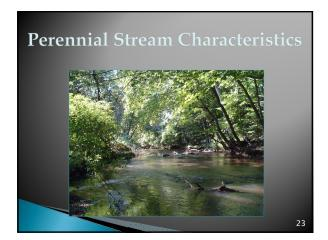
20



#### **Perennial Stream Characteristics**

- Base flow that <u>maintains</u> stream flow throughout the year under normal circumstances
- Well-developed stream banks
- A channel that is almost always sinuous (winding)
- ▶ Evidence of fluctuating high water marks
- Evidence of soil and debris movement (scour) in the channel
- Presence of hydric soils
- Presence of wetland vegetation

22



#### **Intermittent Stream Characteristics**

- ▶ Base flow that is <u>seasonally</u> present
- Presence of crayfish burrows and aquatic insects
- Well-developed stream banks
- ▶ Evidence of fluctuating high water marks
- Evidence of soil and debris movement (scour) in the channel
- ▶ Presence of hydric soils
- Presence of wetland vegetation



#### **Ephemeral Stream Characteristics**

- ▶ Flows only in <u>direct response to precipitation</u>
- If there is no flowing water within 48 hours of a rain event, the drainage feature is most probably ephemeral
- No well-defined channel
- ▶ Absence of riffles/pools
- A flow area that is almost always straight
- Lack of groundwater-induced base flows
- Lack of hydric soils that dominate the banks
- Lack of wetland vegetation



# **Common Misconceptions**

- These factors are <u>not to be considered</u> in State Water Determinations:
  - Whether a stream appears on a topo map as a solid or dashed blue line
  - Whether the stream originates on the property
  - Whether a stream that originates on the property flows into another stream before it leaves the property
  - The duration of flow in the stream
  - The absence of observable aquatic life

28

# Steps for Determining the Presence of State Waters and Buffer Requirements on a Site

Field Guide for Determining the Presence of State Waters That Require a Buffer

GEORGIA WATERSHED PROTECTION BRANCH NONPOINT SOURCE PROGRAM



The Guidance does not change or modify any requirements in the Erosion and Sedimentation Act of 1975 O.C.G.A. 12-7 or DNR Rules on Buffer Variance Procedures and Criteria 391-3-7-.05, as

amended.
This field guide supersedes any previous manuals, memos, or guidance issued by the Georgia Environmental Protection Division on the identification of State Waters that require a buffer. It does not supersede the requirements of any Rule or Law. APRIL 2017

29

#### Steps for Determining the Presence of State Waters

- 1. Review topography on ES&PC Plan
- 2. Physically visit the site & walk the entire length of waterbody
- 3. If determined a State Water, then determine if a buffer is required
- Look for presence of wrested vegetation
  - No wrested vegetationNo buffer required



#### Steps for Determining the Presence of State Waters

- 5. Look for presence of base flow
  - Base flow present during site visit = a perennial or intermittent stream = buffer required
  - No base flow evident = an ephemeral or intermittent stream
    - · Ephemeral Trout Stream requires a buffer
  - Ephemeral Non-Trout Stream does not require a buffer
- & 7. Ephemeral stream determination requires further investigation
- Presence of wrested vegetation and base flow indicates a buffer is required. Buffer is measured from the point of wrested vegetation.
- Document the process/determination

31

#### **Stream Buffer Requirements**

#### Non-trout

#### Warm water perennial and intermittent streams:

25-ft buffer

#### Trout

- Cold water perennial, intermittent and ephemeral streams:
- 50-ft buffer

Measured horizontally from point where vegetation has been *wrested* by normal stream flow or wave

Local Issuing Authorities may require additional buffers in the local ordinance!

32

#### **Trout Streams**

- Primary Trout Waters
  - Streams supporting a <u>self-sustaining population</u> of Rainbow, Brown, or Brook Trout
- ▶ Secondary Trout Waters
  - Streams with <u>no evidence</u> of natural trout reproduction but capable of supporting trout throughout the year (i.e. water temperatures will support introduced trout, whether or not the fish reproduce)
- The list of Primary & Secondary trout waters is maintained by the GA EPD. Designations are listed by individual stream segments or watershed.

#### **Stream Buffer Exemptions**

- Stream crossings for water & sewer lines provided
  - It is within 25° of perpendicular to the stream
    And the disturbance is not more than 50 ft. within the
- Construction of public water system reservoirs
- ▶ Drainage Structures warm water streams only
- Roadway Drainage Structures
- Construction of bulkheads or seawalls <u>only on</u>:
   Lake Sinclair & Lake Oconee

34

# **Drainage Structure**

A device composed of a virtually non-erodible material such as concrete, steel, plastic or other such material that conveys water from one place to another by intercepting the flow and carrying it to a release point for

storm water management, drainage control, or flood control purposes.



35

#### **Roadway Drainage Structure**

A device such as a bridge, culvert, or ditch, composed of a virtually non-erodible material such as concrete, steel, plastic, or other such material that conveys water under a roadway by intercepting the flow on one side of a traveled roadway consisting of one or more defined lanes,

with or without Shoulder areas, and carrying water to a release point on the other side.



#### **Buffer Variance**

- The minimum 25-ft or 50-ft undisturbed State-mandated stream buffers shall be maintained, except where the GA EPD Director determines to allow a variance that is at least as protective of natural resources and the environment.
- A buffer variance <u>application</u> must be submitted and will only be considered for the applicable criteria (a-k) as delineated in the E&SC Rules & Regulations.
- ▶ The GA EPD receives ~220 buffer variance applications/year.

37

#### General Variance

- A general variance is provided for the piping of trout streams with an average annual flow of 25 GPM or less provided
  - · The total length of stream that is piped on any one property shall not exceed 200 ft
  - The downstream end of the pipe shall terminate at least 25 ft. before the property
  - · Piping of more than 200 ft. will require an individual variance for the entire project

38

#### **Public Notice**

- Within 60 days of receipt of a complete buffer variance application, the GAEPD will either provide written comments to the applicant or propose to issue a variance.
- The public shall have 30 days from the date of publication of the public notice to comment on the proposed buffer variance.
- The public notice shall
  - sscribe:
    The proposed buffer encroachment
    The location of the project
    Where the public can view the site plans
    Where comments should be sent



#### **Coastal Marshlands**

- Marshlands any marshland intertidal area, mud flat, tidal water bottom, or salt marsh in the State within the estuarine area of the state, whether or not the tidewaters reach the littoral areas through natural or artificial watercourses (O.C.G.A 12-5-282(3)).
- The established 25-foot buffer applies along all coastal marshlands and is measured horizontally from the coastal-marshlandsupland interface as determined in accordance with the Coastal Marshlands Protection Act of 1970

41

Steps for Determining the Presence of Marshlands and Buffer Requirements on a Site

Field Guide for Identifying and Permitting Coastal Marshlands That Require a Buffer Coastal Marshlands That Require a Buffer MONPOINT SOURCE PROGRAM

This guidance addresses the identification and permitting of coastal marshlands a defined in Coastal marshlands selfmed in Coastal marshlands and requirements apply to all coastal marshlands a selfmed in Coastal marshlands selfmed in Coastal marshlands and require a buffer. This field guide superneds any previous manuals, memos, or guidance issued by the Googia Environmental Protection Division on the identification of coastal marshlands that require a buffer. It does not superneds the requirements of any Rule or Law. APRIL. 2017

#### Steps for Determining the Presence of Marshlands and Buffer Requirements on a Site

- 1. Review topography on ES&PC Plan
- A Jurisdictional Determination (JD) is needed for any land disturbing activity below the 2-meter elevation
- Determination of exemption by the LIA or FPD

No exemption = Buffer variance is required

- 4. Document the process/determination
- Buffer variance application or variance by rule application to GA EPD (if needed)





| _ |
|---|
|   |
|   |

#### Waters of the U.S.

- Navigable watersOceans, bays, inlets
- Tributaries
  Rivers, creeks,
  ephemeral &
  intermittent
  streams, lakes,
  ponds
- Interstate bodies of water or wetlands
- Wetlands adjacent to the waters listed here
- Special aquatics sites Sanctuaries and refuges, wetlands, mudflats, vegetated shallows, coral reefs, riffle and pool complexes

46

# Definitions Navigable waters Waters subject to the ebb and flow of the tide Has a connection to transportation of interstate commerce Interstate commerce Defined as had been used, being used presently, or potential to be used for interstate commerce

#### Section 10 Rivers & Harbors Act

- Purpose
  - To protect and preserve the navigability of navigable waters
- Requires that you obtain a permit from the USACE Regulatory Branch for:
  - Any structure or work in, over or under a navigable water of the U.S.
- The list of Section 10 waters in Georgia is maintained by the USACE

#### **Section 10 Regulated Activities**

- **Buoys**
- ▶ Floats
- Marinas
- **Bulkheads**
- Breakwaters
- Dredging
- ▶ Fill

- Piers
- Piling
- Boatlifts
- Boat ramps
- Marine railways
- Disposal dredged material

49

#### Section 404 Clean Water Act

- ▶ Objective
  - To restore and maintain the chemical, physical, and biological integrity of the waters of the U.S.
- Establishes a program to regulates the discharge of dredged or fill material into waters of the U.S., including wetlands
- A permit must be obtained before any dredged or fill material may be discharged into waters of the U.S.

50

# Discharge of Fill Material ▶ Fill Material effect of: Replacing any portion of a water of the U.S. with dry land Changing the bottom elevation of any portion of a water of the U.S. Wood chips Overburden from

| Discharge of Dredged Material   |                      |  |
|---|----------------------|--|
| Mechanized land clearing     Grading     Excavation with associated discharge |                      |  |
|   | nching in<br>etlands |  |
|   | 52                   |  |

### 404 Regulated Activities

- Placement of fill material
- Ditching activities when the excavated material is cast aside
- Levee and dike construction
- Mechanized land clearing
- Land leveling
- Most road construction
- Dam construction
- Slab-on-grade foundations
- Grading and Landscaping
- Certain pilesupported structures

53

#### Wetlands

#### Definition

- Those areas inundated or saturated by surface or ground water at a frequency and duration to support, and that under normal circumstances do support a prevalence of vegetation adapted for life in saturated soil conditions
- Wetlands generally include marshes, swamps, bogs, and similar areas; also includes special aquatic sites such as riffle and pool complexes and submerged vegetation

#### **Important Wetland Functions**

- ▶ Food chain production
- ▶ Habitat, spawning sites, rearing and resting sites for both land and aquatic species
- ▶ Protection from wave action and erosion
- ▶ Storage area for storm and flood waters
- Natural recharge areas
- Provide natural water filtration and purification

55




#### How are Wetlands Determined?

- ▶ Vegetation Indicators Hydrophytic Vegetation
- Cattails, bulrushes, cordgrass, sphagnum moss, arrowheads, willows, mangroves, sedges, rushes, water plantains, bald cypress, and gum
- ▶ Soil Indicators Hydric soils
  - Soils that were developed in conditions where soil oxygen is limited by the presence of saturated soil for long periods during the growing season
- ▶ Hydrology Indicators
  - The presence of water at or above the soil surface for a sufficient period of the year to significantly influence the plant types and soils in the area

### **Summary**

- Make no assumption when it comes to working near "State waters" or "Waters of the U.S."
- Plan Ahead
   Most buffer variances and permits take 3-4 months to be issued
- ▶ Buffer variances are issued by the GA EPD
- Permits for working within the flow of the water are issued by the USACE
- Contact information for each Regulatory agency can be found in the "Resource Information" section



# **Insert Yellow Sheet**

# **Back of Yellow Sheet**

#### Rules and Regulations of the State of Georgia Department 391: Rules of Georgia Department of Natural Resources Subject 391-3-7: Erosion and Sedimentation Control

\*\*\*current through June 2018\*\*\*

#### **Rule 391-3-7-.01 Definitions**

The following definitions shall apply in the interpretation and enforcement of these rules and regulations unless otherwise specifically stated.

- (a) "Best Management Practices" means a collection of structural measures and vegetative practices which, when properly designed, installed and maintained, will provide effective erosion and sedimentation control and are designed in accordance with the design specifications contained in the "Manual for Erosion and Sediment Control in Georgia." Best Management Practices also include, but are not limited to, design specifications from the most recent publications of the Georgia Stormwater Management Manual and Coastal Stormwater Supplement to the Georgia Stormwater Management Manual.
- (b) "Certification" means an action by the Division that states in writing that a local issuing authority has met the criteria established in these rules and regulations.
- (c) "Certified Personnel" means any person who meets or exceeds the education and training requirements of Code Section <u>12-7-19</u>.
- (d) "Coastal Marshlands" shall have the same meaning as in Code Section 12-5-282.
- (e) "Complaint Investigation Process" means a process followed by a local issuing authority or the Division when dealing with inquiries, complaints or concerns about land disturbing activities.
- (f) "Decertification" means an action by the Division that states in writing that a local issuing authority has failed to meet the criteria established in these rules and regulations.
- (g) "Department" means the Department of Natural Resources of the State of Georgia.
- (h) "Director" means the Director of the Environmental Protection Division.
- (i) "District" means the appropriate local Soil and Water Conservation District.
- (j) "Division" means the Environmental Protection Division of the Department of Natural Resources.
- (k) "Erosion" means the process by which land surface is worn away by the action of wind, water, ice, or gravity.
- (I) "Erosion, Sedimentation and Pollution Control Plan" or "Plan" means a plan for the control of soil erosion and sediment resulting from a land disturbing activity.
- (m) "Infrastructure Project" means construction activities that are not part of a common development that include the construction, installation and maintenance of roadway and railway projects and conduits, pipes, pipelines, substations, cables, wires, trenches, vaults,

- manholes, and similar or related structures or devices for the conveyance of natural gas (or other types of gas), liquid petroleum products, electricity, telecommunications (telephone, data television, etc.), water or sewage.
- (n) "Land Disturbing Activity" means any activity which may result in soil erosion and the movement of sediments into State waters or onto lands within the State, including but not limited to clearing, dredging, grading, excavating, transporting, and filling of land, but not including those practices to the extent described in O.C.G.A. 12-7-17.
- (o) "Local Issuing Authority" means the governing authority of any county or municipality that is certified pursuant to these rules and regulations and O.C.G.A. 12-7-8(a).
- (p) "Maintenance" means actions necessary or appropriate for retaining or restoring a currently serviceable improvement to the specified operable condition to achieve its maximum useful life. Maintenance includes emergency reconstruction of recently damaged parts of a currently serviceable structure so long as it occurs within a reasonable period of time after damage occurs. Maintenance does not include any modification that changes the character, scope or size of the original design.
- (q) "Major Buffer Impact" means any impact that does not meet the definition of "Minor Buffer Impact."
- (r) "Minor Buffer Impact" means an impact that upon completion yields no additional above ground, man-made materials or structures within the buffer, maintains the original grade, and results in less than 5,000 square feet of buffer impacts per stream crossing and/or less than 5,000 square feet of buffer impacts per individual area of encroachment for each project.
- (s) "Permit" means the authorization necessary to conduct a land disturbing activity under the provisions of these rules and regulations.
- (t) "Person" means any individual, partnership, firm, association, joint venture, public or private corporation, trust, estate, commission, board, public or private institution, utility, cooperative, State agency, municipality or other political subdivision or the State, any interstate body or any other legal entity.
- (u) "Project" means the entire area of the proposed development site, regardless of the size of the area to be disturbed.
- (v) "Sediment" means solid material, both organic and inorganic, that is in suspension, is being transported, or has been moved from its site of origin by wind, water, ice, or gravity as a product of erosion.
- (w) "Sedimentation" means the action or process of forming or depositing sediment.
- (x) "Serviceable" means usable in its current state or with minor maintenance but not so degraded as to essentially require reconstruction.
- (y) "Soil and Water Conservation District Approved Plan" means an erosion, sedimentation and pollution control plan approved in writing by the Soil and Water Conservation District in which the proposed land disturbing activity will take place.
- (z) "Stabilization" means the process of establishing an enduring soil cover of vegetation and/or mulch or other ground cover and/or installing temporary or permanent structures for the

- purpose of reducing to a minimum the erosion process and the resultant transport of sediment by wind, water, ice or gravity.
- (aa) "State Waters" means any and all rivers, streams, creeks, branches, lakes, reservoirs, ponds, drainage systems, springs, wells, and other bodies of surface or subsurface water, natural and artificial, lying within or forming a part of the boundaries of the State which are not entirely confined and retained completely upon the property of a single individual, partnership, or corporation, except as may be defined in O.C.G.A. 12-7-17(7).
- (bb) "Stream Bank" means the confining cut of a stream channel and is usually identified as the point where the normal stream flow has wrested the vegetation. For nontrout waters, the normal stream flow is any stream flow that consists solely of base flow or consists of both base flow and direct runoff during any period of the year. Base flow results from groundwater that enters the stream channel through the soil. This includes spring flows into streams. Direct runoff is the water entering stream channels promptly after rainfalls or snow melts.
- (cc) "Trout Streams" means all streams or portions of streams within the watershed as designated by the Division under the provisions of the Georgia Water Quality Control Act, O.C.G.A. 12-5-20 et seq. Streams designated as primary trout waters are defined as water supporting a self-sustaining population of rainbow, brown or brook trout. Streams designated as secondary trout waters are those in which there is no evidence of natural trout reproduction, but are capable of supporting trout throughout the year. First order trout waters are streams into which no other streams flow except springs.
- (dd) "Watercourse" means any natural or artificial waterway, stream, river, creek, channel, ditch, canal, conduit, culvert, drain, gully, ravine, or wash in which water flows either continuously or intermittently, having a definite channel, bed and bank, and includes any area adjacent thereto which is subject to inundation by reason of overflow or floodwater.
- (ee) "Water Quality" means the chemical, physical, and biological characteristics of the State's water resources.

Rule 391-3-7-.02 Repealed

Rule 391-3-7-.03 Repealed

Rule 391-3-7-.04 Repealed

#### Rule 391-3-7-.05 Buffer Variance Procedures and Criteria

- (1) Buffers on state waters are valuable in protecting and conserving land and water resources; therefore, buffers should be protected. The buffer variance process will apply to all projects legally eligible for variances and to all state waters having vegetation wrested from the channel by normal stream flow, provided that adequate erosion control measures are incorporated in the project plans and specifications and are implemented. Rule 391-3-7-.05 does not apply to coastal marshlands. The following activities do not require application to or approval from the Division:
  - (a) stream crossings for water lines or stream crossing for sewer lines that occur at an angle, as measured from the point of crossing, within 25 degrees of perpendicular to the stream and cause a width of disturbance of not more than 50 feet within the buffer; or
  - (b) where drainage structures must be constructed within the twenty-five (25) foot

- buffer area of any state water not classified as a trout stream; or
- (c) where roadway drainage structures must be constructed within the twenty-five (25) foot buffer area of any state waters or the fifty (50) foot buffer of any trout stream; or
- (d) construction of bulkheads or sea walls on Lake Oconee and Lake Sinclair where required to prevent erosion at the shoreline; or
- (e) construction of public water system reservoirs.
- (2) Variance applications will be reviewed by the Director only where the applicant provides reasonable evidence that impacts to the buffer have been avoided or minimized to the fullest extent practicable and only in the following cases:
  - (a) The project involves the construction or repair of an existing infrastructure project or a structure that, by its nature, must be located within the buffer. Such structures include, but are not limited to, dams, public water supply intake structures, detention/retention ponds, waste water discharges, docks including access ways, boat launches including access ways, and stabilization of areas of public access to water; or
  - (b) The project will result in the restoration or enhancement to improve water quality and/or aquatic habitat quality; or
  - Buffer intrusion is necessary to provide reasonable access to a property or properties; or
  - (d) The intrusion is for water and sewer lines that cannot reasonably be placed outside the buffer, and stream crossings and vegetative disturbance are minimized; or
  - (e) Crossing for utility lines, including but not limited to gas, liquid, power, telephone, and other pipelines, provided that the number of crossings and the amount of vegetative disturbance are minimized; or
  - (f) Recreational foot trails and viewing areas, providing that impacts to the buffer are minimal; or
  - (g) The project involves construction of one (1) single family home for residential use by the owner of the subject property and, at the time of adoption of this rule, there is no opportunity to develop the home under any reasonable design configuration unless a buffer variance is granted. Variances will be considered for such single family homes only if construction is initiated or local government approval is obtained prior to January 10, 2005; or
  - (h) For non-trout waters, the proposed land disturbing activity within the buffer will require a permit from the United States Army Corps of Engineers under Section 404 of the federal Water Pollution Control Act Amendment of 1972, 33 U.S.C. Section 1344, and the Corps of Engineers has approved a mitigation plan to be implemented as a condition of such a permit; or
  - (i) For non-trout waters, a plan is provided for buffer intrusion that shows that, even with the proposed land disturbing activity within the buffer, the completed project will

result in maintained or improved water quality downstream of the project; or

- (j) For non-trout waters, the project with a proposed land disturbing activity within the buffer is located in, or upstream and within ten linear miles of, a stream segment listed as impaired under Section 303(d) of the federal Water Pollution Control Act Amendment of 1972, 33 U.S.C. Section 1313(d) and a plan is provided that shows that the completed project will result in maintained or improved water quality in such listed stream segment and that the project has no adverse impact relative to the pollutants of concern in such stream segment; or
- (k) The proposed land disturbing activity within the buffer is not eligible for a permit from the United States Army Corps of Engineers under Section 404 of the federal Water Pollution Control Act Amendment of 1972, 33 U.S.C. Section 1344, but includes required mitigation in accordance with current EPD "Stream Buffer Variance Mitigation Guidance" document, and involves:
  - 1. piping, filling, or re-routing of non-trout waters that are not jurisdictional Waters of the U.S.; or
  - 2. stream buffer impacts due to new infrastructure projects adjacent to state waters (jurisdictional and non-jurisdictional Waters of the U.S.). This criterion shall not apply to maintenance and/or modification to existing infrastructure, which are covered under 391-3-7.05(2)(a).
- (3) If the buffer impact will be minor, the buffer variance request shall include the following information at a minimum:
  - (a) Site map that includes locations of all state waters, wetlands, floodplain boundaries and other natural features, as determined by field survey.
  - (b) Description of the shape, size, topography, slope, soils, vegetation and other physical characteristics of the property.
  - (c) Dated and numbered detailed site plan that shows the locations of all structures, impervious surfaces, and the boundaries of the area of soil disturbance, both inside and outside of the buffer. The exact area of the buffer to be impacted shall be accurately and clearly indicated.
  - (d) Description of the project, with details of the buffer disturbance, including estimated length of time for the disturbance and justification for why the disturbance is necessary.
  - (e) Calculation of the total area and length of the buffer disturbance.
  - (f) Letter from the issuing authority (if other than the Division and as applicable) stating that the issuing authority has visited the site and determined the presence of state waters that require a buffer and that a stream buffer variance is required as per the local erosion and sedimentation control ordinance.
  - (g) Erosion, sedimentation and pollution control plan.
  - (h) Re-vegetation plan as described in the most recent publication of the Division's quidance book, "Streambank and Shoreline Stabilization" and/or a plan for

- permanent vegetation as per the "Manual for Erosion and Sedimentation Control in Georgia."
- (i) For projects within the buffer of or upstream and within one linear mile of impaired stream segments on Georgia's "305(b)/303(d) List Documents (Final)," documentation that the project will have no adverse impacts relative to the pollutants of concern and if applicable, documentation that the project will be in compliance with the TMDL Implementation Plan(s).
- (j) Any other reasonable information related to the project that the Division deems necessary to effectively evaluate the variance request.
- (k) Applications must be on the most current forms provided by the Division.
- (4) If the buffer impact will be major, the buffer variance request shall include all of the information in Sections (3)(a) thru (k) above, with the exception of (3)(h). A buffer variance request for major buffer impacts shall also include the following additional information:
  - (a) For variance requests made under Section (2)(h):
    - 1. Joint Public Notice (JPN), if it is an individual permit;
    - 2. Pre-Construction Notification (PCN), if it is a Nationwide Permit;
    - 3. Mitigation calculations; and
    - 4. Permit approval from the United States Army Corps of Engineers.
  - (b) Buffer mitigation plan addressing impacts to critical buffer functions, including water quality and floodplain, watershed and ecological functions based on an evaluation of existing buffer conditions and predicted post construction buffer conditions pursuant to Section (7)(c) herein.
  - (c) Plan for stormwater control once site stabilization is achieved, when required by a local stormwater ordinance.
  - (d) For variance requests made under Sections (2)(i) and (2)(j), the application shall include the following water quality information:
    - Documentation that post-development stormwater management systems to conform to the minimum standards for water quality, channel protection, overbank flood protection and extreme flood protection as established in the Georgia Stormwater Management Manual or the equivalent and if applicable, the Coastal Stormwater Supplement to the Georgia Stormwater Management Manual.
    - 2. Documentation that existing water quality will be maintained or improved based on predicted pollutant loading under pre- and post-development conditions as estimated by models accepted by the Division.
  - (e) For variance requests made under Section (2)(j), if the proposed project is in, or upstream and within ten linear miles of impaired stream segments on Georgia's "305(b)/303(d) List Documents (Final)," documentation that the project will have no

- adverse impacts relative to the pollutants of concern and if applicable, documentation that the project will be in compliance with the TMDL Implementation Plan(s).
- (f) For variance requests made under Section (2)(k)1., the application shall include documentation from the United States Army Corps of Engineers verifying the water bodies identified in the application are non-jurisdictional waters of the United States under Section 404 of the Clean Water Act.
- (5) Upon receipt of a completed application in accordance with Sections <u>391-3-7-.05(3)</u> or <u>391-3-7-.05(4)</u>, the Division shall consider the completed application and the following factors in determining whether to issue a variance:
  - (a) Locations of state waters, wetlands, floodplain boundaries and other natural features as determined by field surveys.
  - (b) Shape, size, topography, slope, soils, vegetation and other physical characteristics of the property.
  - (c) Location and extent of buffer intrusion.
  - (d) Whether reasonable alternative project designs, such as the use of retaining walls, are possible which do not require buffer intrusion or which require less buffer intrusion.
  - (e) Whether issuance of the variance, with the required mitigation plan, re-vegetation plan and/or plan for permanent vegetation, is at least as protective of natural resources and the environment (including wildlife habitat).
  - (f) The current condition of the existing buffer, to be determined by:
    - 1. The extent to which existing buffer vegetation is disturbed;
    - 2. The hydrologic function of the buffer; and
    - 3. Stream characteristics such as bank vegetative cover, bank stability, prior channel alteration or sediment deposition.
  - (g) The extent to which the encroachment into the buffer may reasonably impair buffer functions.
  - (h) The value of mitigation activities conducted pursuant to this rule, particularly Subsections 391-3-7-.05(7)(c) and 391-3-7-.05(7)(d) herein, and shall take regional differences into consideration on-site or downstream, to be determined by development techniques or other measures that will contribute to the maintenance or improvement of water quality, including the use of low impact designs and integrated best management practices, and reduction in effective impervious surface area.
  - (i) The long-term water quality impacts of the proposed variance, as well as the construction impacts. And for applications made under Subsections 391-3-7.05(2)(i) and 391-3-7-.05(2)(j), the following criteria, which reflect regional differences in the state, shall be used by the Director to assist in determining whether the project

seeking a variance will, when completed and with approved mitigation, result in maintained or improved water quality downstream of the project and minimal net impact to the buffer:

- Division will assume that the existing water quality conditions are commensurate with an undeveloped forested watershed unless the applicant provides documentation to the contrary. If the applicant chooses to provide baseline documentation, site and/or stream reach specific water quality, habitat, and/or biological data would be needed to document existing conditions. If additional data are needed to document existing conditions, the applicant may need to submit a monitoring plan and have it approved by the Division prior to collecting any monitoring data. Existing local data may be used, if available and of acceptable quality to the Division.
- 2. The results of the predicted pollutant loading under pre- and post-development conditions as estimated by models accepted by the Division indicate that existing water quality conditions will be maintained or improved.
- (j) For applications made under Section 391-3-7-.05(2)(j), for which a land disturbing activity is proposed within the buffer of a 303(d) listed stream, or upstream and within 10 linear miles of a 303(d) listed stream, the results of the model demonstrate that the project has no adverse impact relative to the pollutants of concern in such stream segment.
- (6) Within 60 days of receipt of a complete buffer variance application, the Division will either provide written comments to the applicant or propose to issue a variance. When the Division proposes to issue a variance, it will issue a public notice. The public notice shall describe the proposed buffer encroachment, the location of the project, where the public can review site plans, and where comments should be sent. The public shall have 30 days from the date of publication of the public notice to comment on the proposed buffer variance.
- (7) In all cases in which a buffer variance is issued, the following conditions shall apply:
  - (a) The variance shall be the minimum reduction in buffer width necessary to provide relief. Streams shall not be piped if a buffer width reduction is sufficient to provide relief.
  - (b) Disturbance of existing buffer vegetation shall be minimized.
  - (c) Mitigation is required for all major buffer impacts and shall offset the buffer encroachment and any loss of buffer functions. Where lost functions cannot be replaced, mitigation shall provide other buffer functions that are beneficial. Buffer functions include, but are not limited to:
    - temperature control (shading);
    - 2. streambank stabilization;
    - 3. trapping of sediments, if any;
    - 4. removal of nutrients, heavy metals, pesticides and other pollutants;

- 5. aquatic habitat and food chain;
- 6. terrestrial habitat, food chain and migration corridor; and
- 7. buffering of flood flows.
- (d) Mitigation should be on-site when possible. Depending on site conditions, acceptable forms of mitigation may include but are not limited to:
  - 1. Restoration of the buffer to a naturally vegetated state to the extent practicable, or to current existing conditions;
  - 2. Bioengineering of channels to reduce bank erosion and improve habitat;
  - 3. Creation or restoration of wetlands;
  - 4. Stormwater management systems to better maintain the pre-development flow regime (with consideration given to downstream effects) that exceeds the requirements of applicable ordinances at the time of application;
  - 5. Reduction in pollution sources, such as on-site water quality treatment or improving the level of treatment of septic systems;
  - 6. Other forms of mitigation that protect or improve water quality and/or aquatic wildlife habitat;
  - 7. An increase in buffer width elsewhere on the property;
  - 8. Mitigation as required under a Clean Water Act Section 404 or Nationwide permit issued by the U.S. Army Corps of Engineers;
  - 9. Stormwater management systems described in the most recent publication of the Georgia Stormwater Management Manual and the Coastal Stormwater Supplement to the Georgia Stormwater Management Manual;
  - 10. Mitigation as described in the most recent publication of the Division's guidance document, Stream Buffer Mitigation Guidance.
- (e) Forms of mitigation that are *not* acceptable include:
  - 1. Activities that are already required by the Georgia Erosion and Sedimentation Act, such as the minimal use of best management practices;
  - 2. Activities that are already required by other federal, state and local laws, except as described in 391-3-7.05(7)(d) above. U.S. Army Corps of Engineers mitigation is acceptable.
- (f) The Division will not place a condition on a variance that requires a landowner to deed property or the development rights of property to the state or to any other entity. The landowner may voluntarily preserve property or the development rights of property as a mitigation option with the agreement of the Division.

(8) If the approved buffer impacts are not completed within five years of the date issued, buffer variances issued on or after the effective date of this rule will become null and void.

The applicant may request a buffer variance time extension only if the approved buffer impacts will not be completed prior to the buffer variance expiration date. The buffer variance time extension, if granted, can be for a period of up to five years. If the applicant can demonstrate that a time extension for a period of greater than five years is reasonable, the Director may grant a buffer variance time extension for a reasonable period of greater than five years. A buffer variance time extension may be issued only once.

The buffer variance time extension must be requested in writing at least 90 calendar days prior to the buffer variance expiration date with justifiable cause demonstrated. Once an approved buffer variance expires, it is no longer eligible for a time extension.

Time extension requests will be reviewed by the Division. The Division will either provide written comments to the applicant or propose to issue a buffer variance time extension within 60 days of receipt of a time extension request. If there are any other changes to the original buffer variance application, the Division shall issue a public notice in accordance with Section 391-3-7-.05(6).

If a variance issued by the Director is acceptable to the issuing authority, the variance shall be included as a condition of permitting and therefore becomes a part of the permit for the proposed land disturbing activity project. If a stream buffer variance is not acceptable to the issuing authority, the issuing authority may issue a land disturbing permit without allowing encroachment into the buffer.

- (9) A general variance is provided for piping of trout streams with an average annual flow of 25 gpm or less.
- (10) To obtain this general variance in Section 391-3-7.05(9) for encroaching on the buffer of a trout stream, the applicant must submit information to the issuing authority or EPD if there is no issuing authority demonstrating that the average annual flow in the stream is 25 gpm or less. There are two acceptable methods for making this determination.
  - (a) The USGS unit area runoff map may be used to determine the threshold acreage that will produce an average annual flow of 25 gpm or less.
  - (b) The applicant may submit a hydrologic analysis certified by a Registered Professional Engineer or Geologist that presents information sufficient to estimate that the average annual flow of each stream to be piped is 25 gpm or less with a high level of certainty.
- (11) Any stream piping performed in accordance with this general variance in Section 391-3-7.05(9) shall be subject to the following terms:
  - (a) The total length of stream that is piped in any one property shall not exceed 200 feet.
  - (b) Any project that involves more than 200 ft of piping will require an individual variance for the entire project. The general variance may not be applied to a portion of a project; e.g., it is not permissible to pipe 200 ft of a stream under the general variance and seek an individual variance for an additional length of pipe.

- (c) The downstream end of the pipe shall terminate at least 25 ft before the property boundary.
- (d) The applicant for a Land Disturbing Activity Permit shall notify the appropriate issuing authority of the precise location and extent of all streams piping as part of the land disturbing activity permit application. The issuing authority (if other than the Division) shall compile this information and convey it to the Division annually.
- (e) Where piping of a stream increases the velocity of stream flow at the downstream end of the pipe, appropriate controls shall be employed to reduce flow velocity to the predevelopment level. Plans for such controls must be submitted as part of the land disturbing activity permit.

#### **Rule 391-3-7-.06 Turbidity Limits for Stormwater Runoff Discharges**

Turbidity of stormwater runoff discharges shall be controlled to the extent that the limits established in O.C.G.A. 12-7-6 shall not be exceeded.

#### Rule 391-3-7-.07 Inspection and Compliance

- (1) The Division may periodically inspect the site of any land disturbing activity for which a permit has been issued to determine if such activity is being conducted in accordance with the permit and to evaluate the effectiveness of the erosion and sediment control measures employed.
- (2) The Division shall have the authority to conduct such investigations as it may reasonable deem necessary to carry out its duties as prescribed by O.C.G.A. 12-7-1 et seq., and these rules and regulations and for this purpose to enter at reasonable times upon any property, public or private, for the purpose of investigating and inspecting the sites of land disturbing activities. The Division shall make its best efforts to contact a local issuing authority prior to any site inspection of a project within that local issuing authority's jurisdiction, provided however, that the Division shall, if contact was not prior made, contact the local issuing authority not more than five (5) business days after the site visit.
- (3) No person shall refuse entry or access to any authorized representative of the Division who requests entry for purposed of inspection and who presents appropriate credentials, nor shall any person obstruct, hamper or interfere with any such representative while in the process of carrying out assigned official duties.

#### Rule 391-3-7-.08 Enforcement

- (1) The administration and enforcement of these rules and regulations shall be in accordance with the Erosion and Sedimentation act of 1975, O.C.G.A. 12-7-1 et seq.; the Executive Reorganization Act of 1972, O.C.G.A. 12-2-1 et seq., and the Georgia Administrative Procedure Act, O.C.G.A. 50-13-1 et seq., all as amended, but also includes the authority to require corrective action and/or remediation of conditions creating adverse water quality impacts, or otherwise in violation of these rules, regulations and authorizing statutes.
- (2) When the Division seeks to enforce the requirements of these rules or the requirements of O.C.G.A. 12-7-1 et. seq., as amended, in a jurisdiction covered by a certified local issuing authority, the Division should coordinate enforcement with the local issuing authority. However, coordination with a local issuing authority is not a prerequisite for enforcement by

#### Rule 391-3-7-.09 Local Issuing Authorities

#### (1) Criteria for Certification.

- (A) City or county has adopted an ordinance which demonstrates compliance with the provisions in Title 12, Chapter 7 of the Official Code of Georgia.
- (B) City or county has inspection personnel, who are or will be qualified personnel (within 6 months of date of hire) in erosion and sediment control.
- (C) Required Documentation. A city or county shall provided the following documentation to the Division:
  - 1. A letter from the city or county requesting certification as a Local Issuing Authority; and
  - 2. A listing of the number of inspectors employed by the City or County that will be responsible for land disturbance activity inspections and documentation of the training for each inspector; and
  - 3. Documentation of the geographic size of the jurisdiction; and
  - 4. Documentation of the estimated workload and inspection frequency schedule for the inspectors; and
  - 5. A copy of the ordinance which demonstrates compliance with the provisions in Title 12, Chapter 7 of the Official Code of Georgia.
- (D) The Division shall provide written notification to the city or county of the Director's decision no later than 60 days after receipt of request for certification. In the case of a denial of local issuing authority certification, the Division shall explain the deficiencies causing the denial. The denial of certification by the Division shall not preclude a city or county from making any subsequent application for certification.

#### (2) Responsibilities of Certified Local Issuing Authorities.

- (A) City or county demonstrates adequate program administration, record keeping and enforcement as evidenced by:
  - 1. Processing land disturbing activity applications, issuing permits and compliance with stream buffer variance requirements; and
  - 2. Maintaining a list of open land disturbance permits; and
  - 3. Conducting inspections and maintaining reports of inspections including violations; and
  - 4. Enforcing the ordinance and keeping record of written notification of violations, stop-work orders, court actions, etc.
- (B) City or county must follow a Complaint Investigation Process which:

- 1. Includes an investigation of the complaint by the local issuing authority within 5 business days; and
- Includes a mechanism for referral of unresolved complaints to the Division;
- 3. Includes a monthly log of complaints and inquiries, including actions taken.
- (C) City or county with a Memorandum of Agreement (MOA) with the appropriate local Soil and Water Conservation District to review and approve an Erosion and Sedimentation Control Plan shall approve or disapprove a revised Plan submittal within 35 days of receipt. Failure of the city or county to act within 35 days shall be considered an approval of the revised Plan submittal.

#### (3) De-certification of a Local Issuing Authority.

- (A) Recommendation for De-certification Investigation. The Division shall begin an investigation for de-certification upon request with adequate documentation by the local Soil and Water Conservation District or Georgia Soil and Water Conservation Commission or on its own initiative if any of the following occurs:
  - 1. City or county no longer has an ordinance which demonstrates compliance with the provisions in Title 12, Chapter 7 of the Official Code of Georgia; or
  - 2. City or county no longer has inspection personnel who are or will be qualified personnel (within 6 months of date of hire) in erosion and sediment control; or
  - 3. City or county does not utilize their Complaint Investigation Process pursuant to 391-3-7-.09 (2)(A); or
  - 4. City or county no longer has adequate program administration, record keeping and enforcement pursuant to <u>391-3-7-.09</u> (2)(B).
- (B) De-certification Investigation. Within 60 days of receipt of the de-certification request, the Division shall initiate an investigation by providing written notice of the recommendation for de-certification to the local issuing authority and detailing the perceived deficiencies enumerated in the recommendation. Prior to any decertification of a local issuing authority, the Division must perform an on-site evaluation of the program.

The city or county shall have 30 days in which to respond in writing to the Division and:

- 1. Acknowledge the noted deficiencies and agree to comply; or
- 2. Offer explanation of why deficiency or omission has occurred and establish a target deadline to comply; or
- 3. Disagree with some or all of the noted deficiencies and recommendations for improvement and request mediation between the city or county and the

Division.

- (C) Review Local Issuing Authority Response. The Director or his/her designee will review any response received from the local issuing authority. The Director may then uphold, modify, suspend or dismiss the de-certification recommendation. The determination of the Director shall be made within 30 days from receipt of the response from the local issuing authority.
- (D) Final Decision and Appeal. A determination made by the Director to uphold, modify, suspend or dismiss the de-certification is a final action of the Director and may be appealed in accordance with subsection (c) of Code Section 12-2-2.

#### (4) Continuing Certification.

A local issuing authority shall submit documentation showing continued compliance with the criteria for certification established at <u>391-3-7-.09</u> (1)(A) and (B) to the Division whenever an event requiring the Division to evaluate a local issuing authority for continuing compliance with the certification requirements occurs.

#### Rule 391-3-7-.10 Site Visit Required

- (1) All applications shall contain a certification stating that the plan preparer or his or her designee has visited the site prior to creation of the plan.
- (2) Plans submitted shall contain the following certification:

"I certify under penalty of law that this Plan was prepared after a site visit to the locations described herein by myself or my authorized agent, under my direct supervision."

#### Rule 391-3-7-.11 Coastal Marshlands Buffer Variance Procedures and Criteria

- (1) Buffers on state waters are valuable in protecting and conserving land and water resources. Therefore, there is established a 25 foot buffer along coastal marshlands, as measured horizontally from the coastal marshland-upland interface, except:
  - (a) Where the Director determines to allow a variance that is at least as protective of natural resources and the environment under the variance criteria in 391-3-7-.11 (2) through (7) or under the variance by rule criteria in 391-3-7-.11 (9); or
  - (b) Where otherwise allowed by the Director pursuant to O.C.G.A § 12-2-8; or
  - (c) Where an alteration within the buffer area has been authorized pursuant to O.C.G.A.  $\S 12-5-286$ ; or
  - (d) For maintenance of any currently serviceable structure, landscaping, or hardscaping, including bridges, roads, parking lots, golf courses, golf cart paths, retaining walls, bulkheads, and patios; provided, however, that if such maintenance requires any land-disturbing activity, adequate erosion control measures are incorporated into the project plans and specifications and such measures are fully implemented; or
  - (e) Where a drainage structure or roadway drainage structure is constructed or

maintained; provided, however, that adequate erosion control measures are incorporated into the project plans and specifications and such measures are fully implemented; or

- (f) On the landward side of any currently serviceable shoreline stabilization structure; or
- (g) For the maintenance of any manmade storm-water detention basin, golf course pond, or impoundment that is located entirely within the property of a single individual, partnership, or corporation; provided, however, that adequate erosion control measures are incorporated into the project plans and specifications and such measures are fully implemented; or
- (h) Crossings for utility lines that cause a width of disturbance of not more than 50 feet within the buffer; provided, however, that adequate erosion control measures are incorporated into the project plans and specifications and such measures are fully implemented; or
- (i) Any land-disturbing activity conducted pursuant to and in compliance with a valid and effective land-disturbing permit issued subsequent to April 22, 2014, and prior to December 31, 2015; provided, however, that adequate erosion control measures are incorporated into the project plans and specifications and such measures are fully implemented; or
- (j) Any lot for which the preliminary plat has been approved prior to December 31, 2015 if roadways, bridges, or water and sewer lines have been extended to such lot prior to the effective date of this Act and if the requirement to maintain a 25 foot buffer would consume at least 18 percent of the high ground of the platted lot otherwise available for development; provided, however, that adequate erosion control measures are incorporated into the project plans and specifications and such measures are fully implemented.
- (2) The buffer variance process will apply to all projects legally eligible for variances, provided that adequate erosion control measures are incorporated in the project plans and specifications and are implemented. Variance applications will be reviewed by the Director only in the following cases:
  - (a) The project involves the construction or repair of an existing infrastructure project or a structure that, by its nature, must be located within the buffer. Such structures include, but are not limited to, dams, public water supply intake structures, detention/retention ponds, waste water discharges, docks including access ways, boat launches including access ways and stabilization of areas of public access to water; or
  - (b) The project will result in the restoration or enhancement to improve water quality and/or aquatic habitat quality; or
  - (c) Buffer intrusion is necessary to provide reasonable access to a property or properties; or
  - (d) The intrusion is for utility lines within or adjacent to existing utility or transportation right of ways or that cannot reasonably be placed outside the buffer, and crossings and vegetative disturbance are minimized; or

- (e) Crossing for utility lines, including but not limited to gas, liquid, power, telephone, and other pipelines, provided that the number of crossings and the amount of vegetative disturbance are minimized; or
- (f) Recreational foot trails and viewing areas, providing that impacts to the buffer are minimal; or
- (g) The project involves construction of one (1) single family home for residential use by the owner of the subject property and, at the time of adoption of this rule, there is no opportunity to develop the home under any reasonable design configuration unless a buffer variance is granted. Variances will be considered for such single family homes only if construction is initiated or local government approval is obtained prior to January 10, 2005; or
- (h) The proposed land disturbing activity within the buffer will require a permit from the United States Army Corps of Engineers under Section 404 of the federal Water Pollution Control Act Amendment of 1972, 33 U.S.C. Section 1344, and the Corps of Engineers has approved a mitigation plan to be implemented as a condition of such a permit; or
- (i) A plan is provided for buffer intrusion that shows that, even with the proposed land disturbing activity within the buffer, the completed project will result in maintained or improved water quality; or
- (j) The proposed land disturbing activity includes an alteration within the buffer that has been authorized pursuant to a permit issued by the United States Army Corps of Engineers under Section 404 of the Federal Water Pollution Control Act of 1972, as amended, or Section 10 of the Rivers and Harbors Act of 1899; or
- (k) The proposed land disturbing activity within the buffer is not eligible for a permit from the United States Army Corps of Engineers under Section 404 of the federal Water Pollution Control Act Amendment of 1972, 33 U.S.C. Section 1344, and involves:
  - 1. Piping, filling, or re-routing of waters that are not jurisdictional Waters of the U.S.; or
  - 2. Buffer impacts due to new infrastructure projects adjacent to state waters (jurisdictional and non-jurisdictional Waters of the U.S.). This criterion shall not apply to maintenance and/or modification to existing infrastructure.
- (3) Except as provided in <u>391-3-7-.11</u> (9), if the buffer impact will be minor, the buffer variance request shall include the following information at a minimum:
  - (a) Site map that includes locations of all state waters, wetlands, floodplain boundaries and other natural features, as determined by field survey.
  - (b) Description of the shape, size, topography, slope, soils, vegetation and other physical characteristics of the property.
  - (c) Dated and numbered detailed site plan that shows the locations of all structures, impervious surfaces, and the boundaries of the area of soil disturbance, both inside and outside of the buffer. The exact area of the buffer to be impacted shall be

- accurately and clearly indicated.
- (d) Description of the project, with details of the buffer disturbance, including estimated length of time for the disturbance and justification for why the disturbance is necessary.
- (e) Calculation of the total area and length of the buffer disturbance.
- (f) Letter from the issuing authority (if other than the Division and as applicable) stating that the issuing authority has visited the site and determined the presence of coastal marshlands that require a buffer and that a buffer variance is required.
- (g) Erosion, sedimentation and pollution control plan.
- (h) Re-vegetation plan as described in the most recent publication of the Division's guidance book, "Streambank and Shoreline Stabilization", or the "Hydromodification Best Management Practice Manual for Coastal Georgia," and/or a plan for permanent vegetation as per the "Manual for Erosion and Sedimentation Control in Georgia."
- (i) For projects within the buffer of or upstream and within one linear mile of an impaired water body on Georgia's "305(b)/303(d) List Documents (Final)," documentation that the project will have no adverse impacts relative to the pollutants of concern and if applicable, documentation that the project will be in compliance with the TMDL Implementation Plan(s).
- (j) Applications must be on the most current forms provided by the Division.
- (4) If the buffer impact will be major, the buffer variance request shall include all of the information in 391-3-7-.11 (3)(a) through (j) above, with the exception of 391-3-7-.11 (3)(h). A buffer variance request for major buffer impacts shall also include the following additional information:
  - (a) For variance requests made under 391-3-7-.11 (2)(h) or (j):
    - 1. Joint Public Notice (JPN), if it is an individual permit;
    - 2. Pre-Construction Notification (PCN), if it is a Nationwide Permit;
    - 3. Mitigation calculations; and
    - 4. Permit approval from the United States Army Corps of Engineers.
  - (b) Buffer mitigation plan addressing impacts to critical buffer functions, including water quality and floodplain, watershed and ecological functions based on an evaluation of existing buffer conditions and predicted post construction buffer conditions pursuant to 391-3-7-.11 (7)(c) herein.
  - (c) Plan for stormwater control once site stabilization is achieved, when required by a local stormwater ordinance.
  - (d) For variance requests made under <u>391-3-7-.11</u> (2)(i), the application shall include the following water quality information:

- Documentation that post-development stormwater management systems to conform to the minimum standards for water quality, channel protection, overbank flood protection and extreme flood protection as established in the Georgia Stormwater Management Manual or the equivalent and if applicable, the Coastal Stormwater Supplement to the Georgia Stormwater Management Manual.
- 2. Documentation that existing water quality will be maintained or improved based on predicted pollutant loading under pre- and post-development conditions as estimated by models accepted by the Division.
- (e) For variance requests made under 391-3-7-.11 (2)(k) 1., the application shall include documentation from the United States Army Corps of Engineers verifying the water bodies identified in the application are non-jurisdictional waters of the United States under Section 404 of the Clean Water Act.
- (5) Upon receipt of a complete application, the Division shall consider the complete application and the following factors in determining whether to issue a variance:
  - (a) Locations of state waters, wetlands, coastal marshlands, floodplain boundaries and other natural features as determined by field surveys.
  - (b) Shape, size, topography, slope, soils, vegetation and other physical characteristics of the property.
  - (c) Location and extent of buffer intrusion.
  - (d) Whether reasonable alternative project designs, such as the use of retaining walls are possible which do not require buffer intrusion or which require less buffer intrusion.
  - (e) Whether issuance of the variance, with the required mitigation plan, re-vegetation plan and/or plan for permanent vegetation, is at least as protective of natural resources and the environment.
  - (f) The current condition of the existing buffer, to be determined by:
    - 1. The extent to which existing buffer vegetation is disturbed;
    - 2. The hydrologic function of the buffer; and
    - 3. Hydrologic functional characteristics such as bank vegetative cover, bank stability, or prior channel alteration.
  - (g) The extent to which the encroachment into the buffer may reasonably impair buffer functions.
  - (h) The value of mitigation activities conducted pursuant to this rule, particularly 391-3-7-.11 (7)(c) and (d) herein, development techniques or other measures that will contribute to the maintenance or improvement of water quality, including the use of low impact designs and integrated best management practices, and reduction in effective impervious surface area.

- (i) The long-term water quality impacts of the proposed variance, as well as the construction impacts. And for applications made under 391-3-7-.11 (2)(i), the following criteria shall be used by the Director to assist in determining whether the project seeking a variance will, when completed and with approved mitigation, result in maintained or improved water quality downstream of the project and minimal net impact to the buffer:
  - 1. The Division will assume that the existing water quality conditions are commensurate with an undeveloped maritime forested watershed unless the applicant provides documentation to the contrary. If the applicant chooses to provide baseline documentation, site specific water quality, habitat, and /or biological data would be needed to document existing conditions. If additional data are needed to document existing conditions, the applicant may need to submit a monitoring plan and have it approved by the Division prior to collecting any monitoring data. Existing local data may be used, if available and of acceptable quality to the Division.
  - 2. The results of the predicted pollutant loading under pre- and post-development conditions as estimated by models accepted by the Division indicate that existing water quality conditions will be maintained or improved.
- (j) For applications made under <u>391-3-7-.11</u> (2)(i), for which a land disturbing activity is proposed within the buffer of a 303(d) listed water body, or upstream and within one linear mile of a 303(d) listed water body, the results of the model demonstrate that the project has no adverse impact relative to the pollutants of concern.
- (6) Within 60 days of receipt of a complete buffer variance application, the Division will either provide written comments to the applicant or propose to issue a variance. When the Division proposes to issue a variance, it will issue a public notice. The public notice shall describe the proposed buffer encroachment, the location of the project, where the public can review site plans, and where comments should be sent. The public shall have 30 days from the date of publication of the public notice to comment on the proposed buffer variance.
- (7) In all cases in which a buffer variance is issued, the following conditions shall apply:
  - (a) The variance shall be the minimum reduction in buffer width necessary to provide relief.
  - (b) Disturbance of existing buffer vegetation shall be minimized.
  - (c) Mitigation is required for all major buffer impacts and shall offset the buffer encroachment and any loss of buffer functions. Where lost functions cannot be replaced, mitigation shall provide other buffer functions that are beneficial. Buffer functions include, but are not limited to:
    - temperature control (shading);
    - 2. bank stabilization;
    - 3. trapping of sediments, if any;
    - 4. removal of nutrients, heavy metals, pesticides and other pollutants;

- 5. aquatic habitat and food chain;
- 6. terrestrial habitat, food chain and migration corridor;
- 7. buffering of flood flows; and
- 8. maintenance of salinity through buffering of freshwater flows.
- (d) Mitigation should be on-site when possible. Depending on site conditions, acceptable forms of mitigation may include, but are not limited to:
  - Restoration of the buffer to a naturally vegetated state to the extent practicable, or to current existing conditions. Information on natural vegetation in Coastal Georgia is available from the University of Georgia Marine Extension Service at <a href="http://marex.uga.edu/ecoscapes/">http://marex.uga.edu/ecoscapes/</a> or http://www.caes.uga.edu/extension/bryan/anr/documents/nativeplantlist.pdf;
  - 2. Bioengineering of channels to reduce bank erosion and improve habitat;
  - 3. Creation or restoration of wetlands;
  - 4. Stormwater management systems to better maintain the pre-development flow regime (with consideration given to downstream effects) that exceeds the requirements of applicable ordinances at the time of application;
  - 5. Reduction in pollution sources, such as on-site water quality treatment or improving the level of treatment of septic systems;
  - 6. Other forms of mitigation that protect or improve water quality and/or aquatic wildlife habitat;
  - 7. An increase in buffer width elsewhere on the property;
  - 8. Mitigation as required under a Clean Water Act Section 404 or Nationwide permit issued by the U.S. Army Corps of Engineers; or
  - 9. Stormwater management systems described in the most recent publication of the Georgia Stormwater Management Manual and the Coastal Stormwater Supplement to the Georgia Stormwater Management Manual.
- (e) Forms of mitigation that are *not* acceptable include:
  - 1. Activities that are already required by the Georgia Erosion and Sedimentation Act, such as the minimal use of best management practices;
  - 2. Activities that are already required by other federal, state and local laws, except as described in <u>391-3-7-.11</u> (7)(d) above. U.S. Army Corps of Engineers mitigation is acceptable.
- (f) The Division will not place a condition on a variance that requires a landowner to deed property or the development rights of property to the state or to any other entity. The landowner may voluntarily preserve property or the development rights of

property as a mitigation option with the agreement of the Division.

- (g) If a variance issued by the Director is acceptable to the issuing authority, the variance shall be included as a condition of permitting and therefore becomes a part of the permit for the proposed land disturbing activity project. If a buffer variance is not acceptable to the issuing authority, the issuing authority may issue a land disturbing permit without allowing encroachment into the buffer.
- (8) A buffer variance will expire five years after the effective date, unless a request for an extension is submitted prior to the expiration date, with justifiable cause demonstrated.

The applicant may request a buffer variance time extension only if the approved buffer impacts will not be completed prior to the buffer variance expiration date. The buffer variance time extension, if granted, can be for a period of up to five years. If the applicant can demonstrate that a time extension for a period of greater than five years is reasonable, the Director may grant a buffer variance time extension for a reasonable period of greater than five years.

Time extension requests will be reviewed by the Division. The Division will either provide written comments to the applicant or propose to issue a buffer variance time extension within 60 days of receipt of a time extension request. If there are any significant changes to the original buffer variance application, the Division shall issue a public notice in accordance with 391-3-7-.11 (6).

#### (9) Variance By Rule

- (a) Notwithstanding any other provision of these Rules, the following activities have minimal impact on the water quality or aquatic habitat of the adjacent coastal marshland and therefore are deemed to have an approved buffer variance.
  - 1. Activities where the area within the buffer is not more than 500 square feet.
  - 2. Activities that have a "Minor Buffer Impact" as defined in 391-3-7-.01 (r), provided that the total area of buffer impacts is less than 5,000 square feet. A proposed development site may not be subdivided into smaller projects or phases to circumvent the 5,000 square feet limitation.
- (b) Bank and shoreline stabilization structures are not eligible for coverage under the variance by rule.
- (c) Notification shall be made at least 14 days prior to the commencement of land-disturbing activities to provide the Division an opportunity to review the activity to ensure it meets the applicable criteria. Unless notified by the Division to the contrary, an applicant who submits a notification in accordance with 391-3-7-.11 (9) is authorized to encroach into the buffer 14 days after the notification form is received by the Division. A buffer variance by rule expires if the buffer impacts are not completed within two years after the notification form is received by the Division. The Director may deny coverage under this variance by rule and require submittal of an application for an individual variance based on the review of the documentation submitted or other information. Persons failing to notify the Director of such activities shall be deemed to be operating without a variance.
- (d) Notification for a variance by rule is to be submitted by return receipt certified mail

(or similar service that provides confirmation of receipt) to both the Division and to the Local Issuing Authority in jurisdictions authorized to issue Land Disturbance Permits.

- (e) An individual variance will be required for any activity that does not qualify for a variance by rule.
- (f) Any notification for a variance by rule shall include the following:
  - 1. Description of the activity, with details of the buffer disturbance, including area and length of the buffer to be impacted and estimated length of time for the disturbance.
  - 2. Photographs of the area that will be affected by the proposed activity.
  - 3. Notice of a land-disturbing activity to be covered by a variance by rule must be on the most current forms provided by the Division.
- (g) Any variance by rule shall be subject to the following requirements:
  - 1. The following information shall be maintained onsite until final stabilization of the site is complete:
    - i. Site plan that shows the locations of all structures, impervious surfaces, and the boundaries of the area of soil disturbance, both inside and outside of the buffer. The exact area and length of the buffer to be impacted shall be accurately and clearly indicated.
    - ii. Documentation that adequate erosion control measures are incorporated into the project plans and specifications.
  - 2. Disturbance of existing buffer vegetation shall be minimized.
  - 3. Final stabilization of the site must include a re-vegetation plan as described in the most recent publication of the Division's guidance book, "Streambank and Shoreline Stabilization." It is recommended that vegetation be native riparian vegetation.
  - 4. Temporary vegetative measures must be implemented within 14 calendar days following the completion of any soil disturbance and the site shall be stabilized at the end of every day until project completion.
  - 5. Proper and full implementation of the erosion control measures in  $\underline{391-3-7-.11}$  (9)(g) 1.ii.
  - 6. Post construction stormwater management practices should be considered. Best management practices can be found in the latest edition of the Georgia Stormwater Management Manual or the Coastal Supplement to the Georgia Stormwater Management Manual.
  - 7. All other applicable federal, state, and local laws, rules and ordinances, including erosion and sedimentation control must be fully complied with prior to commencement of project construction.

- 8. For a variance by rule under  $\underline{391-3-7-.11}$  (9)(a) 1., cumulative impacts shall not exceed 500 square feet within a 5 year period.
- 9. Any activity that does not meet the requirements of  $\underline{391-3-7-.11}$  (9)(g) is in violation of the variance by rule.

# **Insert Yellow Sheet**

# **Back of Yellow Sheet**

#### WRESTED VEGETATION

Examples of situations that usually do not require a buffer due to lack of wrested vegetation are:

- 1. Freshwater Wetlands
- 2. Concrete Channels
- 3. Bulkheads, Seawalls or Retaining Walls
- Rip Rap
- 5. Vegetated Waterways (excluding aquatic vegetation)
- 6. Impoundments with completely vegetated banks

Note: Structures that are in disrepair may require a buffer if vegetation has been reestablished.

#### Freshwater Wetlands



Concrete Channel



Bulkhead



Rip Rap Bank



Vegetated Waterway



Grassed Impoundment



#### DEFINITIONS

- "Base Flow" means the discharge that enters a stream channel mainly from groundwater, but also from lakes during periods when no precipitation occurs.
- "Buffer" means the area of land immediately adjacent to the banks of State Waters in its natural state of vegetation, which facilitates, when properly vegetated, the protection of water quality and aquatic habitat (O.C.G.A. 12-7-3(2)).
- "Ephemeral Stream" means a stream that typically has no well-defined channel, and which flows only in direct response to precipitation with runoff. (O.C.G.A. 12-7-6(b)(15))
- d. "Intermittent Stream" means a stream that flows in a well-defined channel during wet seasons of the year but not for the entire year.
- e. "Land Disturbing Activity" means any activity which may result in soil erosion and the movement of sediments into State Waters or onto lands within the State, including but not limited to grubbing, dredging, grading, excavation, transporting, and filling of land, but not including those practices to the extent described in O.C.G.A. 12-7-17 (O.C.G.A. 12-7-3(9)).
- f. "Normal Stream Flow" for non-trout waters only, means any stream flow that consists solely of base flow or consists of both base flow and direct runoff during any period of the year. Base flow results from groundwater that enters the stream channel through the soil. This includes spring flows into streams. Direct runoff is the water entering stream channels promptly after rainfalls or snow melts (Rule 391-3-7-.01(bb)).
- g. "Perennial Stream" means a stream that flows in a well-defined channel throughout most of the year under normal climatic conditions
- h. "State Waters" means any and all rivers, streams, creeks, branches, lakes, reservoirs, ponds, drainage systems, springs, wells, and other bodies of surface or subsurface water, natural and artificial, lying within or forming a part of the boundaries of the State which are not entirely confined and retained completely upon the property of a single individual, partnership, or corporation, except as may be defined in O.C.G.A. 12-7-17(8) (O.C.G.A. 12-7-3(16).
- i. "Stream Bank" means the confining cut of a stream channel and is usually identified as the point where the normal stream flow has wrested the vegetation (Rule 391-3-7-.01(bb)).
- "Wrested Vegetation" means movement of water that removes soil, debris and vegetation, creating a clear demarcation between water flow and vegetative growth.


#### **Contact Information:**

Georgia Environmental Protection Division Watershed Protection Branch NonPoint Source Program 2 Martin Luther King Jr. Drive Suite 1462 East Atlanta, Georgia 30334 404-463-1511 www.epd.georgia.gov

The publication of this document was supported by the Georgia Department of Resources, Environmental Protection Division and was financed in part through a grant from the US Environmental Protection Agency under the provisions of Section 319(h) of the Federal Clean Water Act of 1987, as amended.

April 2017

# Field Guide for Determining the Presence of State Waters That Require a Buffer



The Guidance does not change or modify any requirements in the Erosion and Sedimentation Act of 1975 O.C.G.A. 12-7 or DNR Rules on Buffer Variance Procedures and Criteria 391-3-7-.05, as amended.

This field guide supersedes any previous manuals, memos, or guidance issued by the Georgia Environmental Protection Division on the identification of State Waters that require a buffer. It does not supersede the requirements of any Rule or Law.



**ENVIRONMENTAL PROTECTION DIVISION** 

WATERSHED PROTECTION BRANCH NONPOINT SOURCE PROGRAM This guidance is based on the Rules for Erosion and Sedimentation Control (Rules), 391-3-7, promulgated under the Georgia Erosion and Sedimentation Act (Act), O.C.G.A. 12-7.

This guidance only addresses the identification of rivers, streams, creeks, branches, canals, and impoundments that require a buffer. The State mandated buffer requirements apply to these State Waters that have wrested vegetation by normal stream flow. Coastal marshlands are addressed in a separate document and have state mandated buffers that are measured from the Jurisdictional Determination (JD) Line established by the Coastal Marshland Protection Act and implemented by the Coastal Resources Division (CRD).

For the purposes of this guidance, Normal Stream Flow is defined as "any stream flow that consists solely of base flow or consists of both base flow and direct runoff during any period of the year. Base flow results from groundwater that enters the stream channel through the soil. Direct runoff is the water entering stream channels promptly after rainfalls or snow melts." This definition is found in the definition of Stream Bank in the Rules, and only applies to non-trout streams. Streams that have Normal Stream Flow as defined in the Rules have characteristics that are not normally associated with ephemeral streams.

#### Please note the following:

- 1. The definition of Normal Stream Flow that appears in the guidance applies only to non-trout streams. Ephemeral trout streams are not exempt from buffer requirements, but may be eligible for the General Stream Buffer Variance in 391-3-7-.05(9) of the Rules for Erosion and Sedimentation Control. Refer to the Georgia Water Quality Control Rules (391-3-6-.03) for a listing of trout streams. DNR Wildlife Resources Division trout maps should not be used.
- Ponds, lakes and other impoundments located within a trout stream watershed may be subject to trout stream buffer requirements (50 foot buffers).
- 3. Detention, retention and other water quality/water quantity ponds may be subject to buffer requirements.
- 4. Draining a pond may not eliminate the buffer. In addition, if the pond is altered after draining the new buffer will be based on the new conditions of the feature, i.e.,( instead of a buffered pond there may be a buffered stream).
- 5. The buffer on an impoundment is measured from the point of "wrested vegetation." Normal pool elevation should not be used unless it coincides with the point of "wrested vegetation."
- 6. The buffer is 25 or 50 feet as measured horizontally from the point where "vegetation has been wrested by normal stream flow or wave action."
- Buffer requirements are included in the General NPDES Permit for Storm Water Discharges Associated With Construction Activities.
- Agricultural **activities**, such as the cultivation and harvesting products of the field or orchard, planting of pasture land, construction of a pond for agricultural purposes, dairy operations, and livestock and poultry operations, are exempt from the buffer requirements (O.C.G.A. 12-7-17(5)). However, the construction of **agricultural buildings**, **such as poultry houses** may be subject to the buffer requirements included in the NPDES General Permits for Stormwater Discharges Associated With Construction Activities.
- Contact DNR, Coastal Resources Division for guidance involving any land disturbing activity within the coastal marshland itself.
- State Waters may also be classified as Waters of the U.S. and may require a U.S. Army Corps of Engineers Section 404 permit.

# STEPS FOR DETERMINING THE PRESENCE OF STATE WATERS AND BUFFER REQUIREMENTS ON A SITE

Please note that this guidance is primarily written to assist local issuing authorities with their determinations of State waters and buffer requirements. However, it is also a tool for plan preparers and environmental consultants to use in the preparation of accurate Erosion, Sedimentation and Pollution Control Plans.

- Step 1 Review the topography of the Erosion, Sedimentation and Pollution Control Plan for natural or artificial features that may indicate the presence of State Waters.
- Step 2 Walk the entire length of the river, stream, creek, branch or canal until it exits the property to verify that the feature is not completely contained upon the property of a single individual, partnership or corporation. If the feature is an impoundment then the perimeter should be inspected for an inlet and/or outlet and property lines identified to verify that the feature is not completely contained upon the property. If a feature is completely contained upon the property of a single individual, partnership or corporation and there is no inflow/outflow, the feature is not a State Water and is not buffered.
- Step 3 If it is determined that the feature is a State water the next step is to determine if the feature is a buffered State water. This involves determining if the feature has wrested vegetation and base flow. The buffer determination should be made at least 48 hours after the last rain event to accurately identify base flows.
- Step 4 The feature should first be inspected for wrested vegetation. If there is no point of wrested vegetation, the feature is not buffered. The absence of wrested vegetation can be due to completely vegetated banks and/or bottoms (excluding aquatic vegetation), rip rap or a solid bulkhead, seawall or retaining wall.
- Step 5 If there is flowing water in the wrested vegetated channel 48 hours after a rain event the feature is either perennial or intermittent and will require a buffer. If there is no water in the channel the feature is either ephemeral or intermittent. NOTE: Ephemeral non-trout streams do not require buffers so great care should be exercised when conducting field investigations for ephemeral and intermittent stream determinations. Ephemeral trout streams are buffered if they have wrested vegetation, regardless of the presence of base flows.
- Step 6 Further investigation is required if the feature has wrested vegetation and is dry at the time of the site inspection. In such conditions inspections should be accomplished by professionals trained or otherwise familiar with methods used to determine whether the stream is in a season where base flows may not be observable, or if the stream is ephemeral and simply flows in direct response to precipitation.
- Step 7 The most current version of the "North Carolina Division of Water Quality Stream Identification Method" should be used to verify whether the stream is ephemeral. For impoundments a test hole should be dug upland of the high water mark and a few inches below the elevation of the existing water level. The water level in the test hole should stabilize at the same elevation of the subject feature if there is a ground water component.
- Step 8 If it is determined that there is both wrested vegetation and base flow present on the site then a State-mandated buffer exists and the buffer is measured from the point of wrested vegetation. Please note that ephemeral trout streams are buffered regardless of the presence of base flow
- Step 9 The determination should be documented in writing. Photo documentation is strongly recommended.

#### PERENNIAL STREAM CHARACTERISTICS



North Georgia Perennial



**Piedmont Perennial** 



Coastal Perennial

All perennial streams flow throughout the year in a normal climatic year. Site inspections should result in visually discernible stream flows as evidence of base flow contribution between rain events, even in low flow conditions. After confirming perennial flow regimes, the presence of one or more of the following characteristics indicates that the drainage feature is a perennial stream:

- 1. Base flow that maintains stream flow throughout the year under normal
- 2. Well-developed stream banks and channels include riffles/pools.
- A channel that is almost always sinuous (winding, snake-like, etc.) The
  degree of sinuosity is specific to physiographic regions. For example, in
  geographic regions that have mountainous terrain, or in the coastal plain
  where many streams have been channelized, the channels are less
  sinuous.
- 4. Presence of iron oxidizing bacteria in the streambed.
- 5. Evidence of soil and debris movement (scouring) in the stream channel. Leaf litter is usually transient or temporary in the flow channel.
- 6. Algae and wetland or hydrophytic vegetation are usually associated with the stream channel. However, perennial streams with deeply incised or "down-cut" channels will usually have wetland vegetation present along the banks or flood-prone zone. Examples include sedges, rushes, mosses, ferns, and the riparian grasses, shrubs and other woody species.
- Stream bank soils with hydric conditions, including dominant black/gray (gleying) and/or redoximorphic features evident in the exposed stream bank profiles at or above the low flow conditions.
- Exposure of rock or gravel or sand in a continuous or nearly continuous low lying channel. In the coastal plain, the soils may be sandy with veins of black.
- The presence of aquatic mollusks, crayfish, amphibians, aquatic insects (in any life phase) or fish (For help identifying insects as aquatic, use the GA Adopt-A-Stream Aquatic Macroinvertebrate Field Guide, <a href="http://www.georgiaadoptastream.com/db/index.html">http://www.georgiaadoptastream.com/db/index.html</a>).

#### INTERMITTENT STREAM CHARACTERISTICS



North Georgia Intermittent



**Piedmont Intermittent** 



**Coastal Intermittent** 

After confirming whether base flows are seasonally present, one or more of the following characteristics indicates that the drainage feature is an intermittent stream:

- Well-developed stream bank and defined channel. Riffles/pools channel morphology is evident.
- 2. Presence of iron oxidizing bacteria in the streambed.
- Evidence of soil and debris movement (scouring) in the stream channel.
   Leaf litter is usually transient or temporary in the flow channel.
- 4. Algae and wetland or hydrophytic vegetation are usually associated with the stream channel or flow area. Intermittent streams with deeply incised or "down-cut" channel will usually have wetland vegetation present along the banks or flood prone zone. Examples include sedges, rushes, mosses, ferns, and the riparian grasses, shrubs and other woody species.
- Exposure of rock or gravel or sand in a continuous or nearly continuous low lying channel.
- 6. Stream bank soils with hydric conditions, including dominant black/gray (gleying) and/or redoximorphic features evident in the exposed stream bank profiles at or above the low flow conditions. In the coastal plain, the soils may be sandy with veins of black.
- 7. Exposure of rock or gravel or sand in a continuous or nearly continuous low lying channel
- 8. The presence of aquatic mollusks, crayfish, amphibians, aquatic insects (in any life phase) or fish (For help identifying insects as aquatic, use the GA Adopt-A-Stream Aquatic Macroinvertebrate Field Guide, (http://www.georgiaadoptastream.com/db/index.html).

#### EPHEMERAL STREAM CHARACTERISTICS



North Georgia Ephemeral



Piedmont Ephemeral



#### Coastal Ephemeral

The most reliable method for differentiating between intermittent and ephemeral stream types during drier conditions requires investigation of the stream bank (i.e., from the stream bed to the top of the bank).

Intermittent stream banks typically are dominated by soils with hydric indicators, such as: visually confirmed oxidized rhizospheres in the stream bank, matrix of gray or black soils, reducing conditions present and confirmed by a redox meter, or the stream banks otherwise include indicators of hydric soils as determined by the most current list of *Regional Indicators of Soil Saturation* as produced by the National Technical Committee for Hydric Soils.

Ephemeral streams usually have poor channel development and lack groundwaterinduced base flows that normally result in hydric soils dominating the banks of intermittent and perennial streams.

The prerequisite for a drainage feature to be classified as ephemeral is there must be no evidence of base flows in the stream bank (see methods discussed in intermittent stream characteristics). After meeting the prerequisite above, the presence of one or more of the following characteristics indicates that the drainage feature is an ephemeral stream:

- 1. Poorly developed stream banks.
- 2. Absence of riffles/pools.
- 3. A flow area that is almost always straight and either "flattens" out at the bottom of the slope or grades into intermittent or perennial streams.
- 4. Absence of iron oxidizing bacteria in the streambed.
- An abundant amount of leaf litter in the flow areas. Usually sparse or no algae and/or wetland (hydrophytic) vegetation present.
- 6. Fibrous roots and/or rooted upland plants in the streambed. Side slope soils with characteristics typical of the surrounding landscape. Soil texture usually more loamy than the surrounding upslope landscape and usually has a clay subsurface.

# **Insert Yellow Sheet**

# **Back of Yellow Sheet**



Two Meter Elevation Map for Coastal Counties with Marshlands

#### PLEASE NOTE THE FOLLOWING:

- Buffer requirements are included in the General NPDES Permit for Storm Water Discharges Associated with Construction Activities.
- Agricultural activities, such as the cultivation and harvesting products of the field or orchard, planting of pasture land, construction of a pond for agricultural purposes, dairy operations, and livestock and poultry operations, are exempt from the buffer requirements (O.C.G.A. 12-7-17(5)). However, the construction of agricultural buildings may be subject to the buffer requirements included in the NPDES General Permits for Stormwater Discharges Associated with Construction Activities.
- Contact the DNR, Coastal Resources Division, for guidance involving any land disturbing activity within the marshland itself.
- State waters may also be classified as Waters of the U.S. and may require a U.S. Army Corps of Engineers Section 404 permit.

#### **CONTACT INFORMATION**

Coastal Resources Division Georgia Department of Natural Resources One Conservation Way Brunswick, GA 31520 Phone: 912-264-7218 http://coastalgadnr.org/msp/jd

US Army Corps of Engineers
Savannah District
Regulatory Division
100 W. Oglethorpe Avenue
Savannah, GA 31401-3640
Phone: 912-652-5347 or
1-800-448-2402
<a href="http://www.sas.usace.army.mil/Regulatory">http://www.sas.usace.army.mil/Regulatory</a>

Georgia Environmental Protection Division Watershed Protection Branch 2 Martin Luther King Jr. Drive Suite 1462 East, Atlanta, Georgia 30334 Phone: 404-463-1511. www.epd.georgia.gov

#### **ADDITIONAL RESOURCES:**

Coastal Marshlands Protection Act <a href="http://coastalgadnr.org/sites/uploads/crd/pdf/permitapps">http://coastalgadnr.org/sites/uploads/crd/pdf/permitapps</a> 2011/CMPAlaw.pdf

Rules for Erosion and Sedimentation Control <a href="http://rules.sos.ga.gov/gac/391-3-7">http://rules.sos.ga.gov/gac/391-3-7</a>

Georgia Erosion and Sedimentation Act <a href="http://www.lexisnexis.com/hottopics/gacode/Default.as">http://www.lexisnexis.com/hottopics/gacode/Default.as</a>

The following documents can be found at <a href="http://epd.georgia.gov/erosion-and-sedimentation">http://epd.georgia.gov/erosion-and-sedimentation</a>:

"Streambank and Shoreline Stabilization Guidance"

Local Issuing Authorities List

"Minor Land Disturbing Guidance"

http://epd.georgia.gov/erosion-and-sedimentation-forms

Coastal Marshland Buffer Variance Application

Coastal Marshland Variance by Rule Notification Form

Field Guide for Identifying and Permitting Coastal Marshlands That Require a Buffer April 2017



This guidance addresses the identification and permitting of coastal marshlands (including impoundments) that require a buffer. The State mandated buffer requirements apply to all coastal marshlands as defined in Code Section 12-5-282 (Coastal Marshland Protection Act).

This field guide supersedes any previous manuals, memos, or guidance issued by the Georgia Environmental Protection Division on the identification of coastal marshlands that require a buffer. It does not supersede the requirements of any Rule or Law.



#### ENVIRONMENTAL PROTECTION DIVISION

The publication of this document was supported by the Georgia Department of Natural Resources, Environmental Protection Division and was financed in part through a grant from the U.S. Environmental Protection Agency under the provisions of Section 319(h) of the Federal Clean Water Act of 1987, as amended.

This guidance is based on the Rules for Erosion and Sedimentation Control (Rules), 391-3-7, promulgated under the Georgia Erosion and Sedimentation Act (GESA), O.C.G.A. 12-7.

The Act defines State waters as "any and all rivers, streams, creeks, branches, lakes, reservoirs, ponds, drainage systems, springs, wells and other bodies of surface or subsurface water, natural or artificial, lying within or forming a part of the boundaries of the State, which are not entirely confined and retained completely upon the property of a single individual, partnership or corporation." Coastal marshlands meet this definition and therefore are State waters.

# STEPS FOR DETERMINING THE PRESENCE OF MARSHLANDS AND BUFFER REQUIREMENTS ON A SITE

Please note that this guidance is primarily written to assist Local Issuing Authorities (LIAs) with their determinations of coastal marshlands and buffer requirements. However, it is also a tool for plan preparers and environmental consultants to use in the preparation of accurate Erosion, Sedimentation and Pollution Control Plans. Coastal marshlands are buffered if they meet the definition in O.C.G.A. 12-5-282 and are not otherwise exempted.

STEP 1 Review the topography of the Erosion, Sedimentation and Pollution Control Plan for features that may indicate the presence of coastal marshlands.

STEP 2

For any proposed land disturbance activity below the 2 meter elevation (see map for more information) the owner should contact the Georgia Department of Natural Resources (DNR), Coastal Resources Division (CRD) for a jurisdictional determination. If CRD takes jurisdiction, the owner will need to provide EPD and/or the LIA documentation of a CRD verified Jurisdictional Determination Line. CRD should be contacted by the owner or the owner's agent to establish the location of the JD Line. Alternately, the owner or owner's agent may do their own topographical survey or plant survey and present that information to CRD for verification of the JD line. If CRD does not take jurisdiction the owner will need to provide EPD and/or the LIA with written verification.

**April 2017** 

#### STEP 3

The LIA or EPD (if the activity is not regulated by an LIA) should then determine if the proposed activity meets one of the exemptions in the Georgia Erosion and Sedimentation Act (O.C.G.A. 12-7-17). If the activity is not exempt the project will require a buffer variance based on the JD line established by CRD. Coastal marshlands have a 25 foot buffer as measured horizontally from the coastal marshland-upland interface (JD Line), as determined in accordance with Part 4 of Article 4 of Chapter 5 of the Coastal Marshlands Protection Act (CMPA).

#### STEP 4

The determination should be documented in writing. Photo documentation and/or a survey plat are strongly recommended. It is the responsibility of the project owner to retain this documentation for permitting purposes.

#### STEP 5

If it is determined that a buffer variance is required a buffer variance application or variance by rule notification (with supporting documentation) should be submitted to the Georgia Environmental Protection Division, Watershed Protection Branch, 2 Martin Luther King Jr. Drive, Suite 1462 East, Atlanta, GA 30334, 404-463-1511.

THE FOLLOWING ACTIVITIES DO NOT REQUIRE A BUFFER VARIANCE. THESE EXEMPTIONS ARE ONLY APPLICABLE TO THE COASTAL MARSHLANDS (O.C.G.A. 12-7-6(b)(17):

- Where an alteration within the buffer area has been authorized pursuant to Code Section 12-5-286 (Coastal Marshland Protection Act).
- Maintenance of any currently serviceable structure, landscaping, or hardscaping, including bridges, roads, parking lots, golf courses, golf cart paths, retaining walls, bulkheads, and patios.
- Where a drainage structure or a roadway drainage structure is constructed or maintained.
- On the landward side of any currently serviceable shoreline stabilization structure.
- Maintenance of any manmade storm-water detention basin, golf course pond, or impoundment that is located entirely within the property of a single individual, partnership, or corporation.

- Crossings for utility lines that cause a width of disturbance of not more than 50 feet within the buffer.
- Any land disturbing activity conducted pursuant to and in compliance with a valid and effective land-disturbing permit issued subsequent to April 22, 2014 and prior to December 31, 2015.
- Any lot for which the preliminary plat has been approved prior to December 31, 2015 if roadways, bridges, or water and sewer lines have been extended to such lot prior to December 31, 2015 and if the requirement to maintain a 25 foot buffer would consume at least 18 percent of the high ground of the platted lot otherwise available for development.

# COASTAL MARSHLANDS VARIANCE BY RULE (391-3-7-11(9) MAY BE USED FOR:

- 1. Activities where the area within the buffer is not more than 500 square feet, or
- 2. Activities that have a "Minor Buffer Impact" as defined in 391-3-7-.01(r) (no additional above ground, man-made materials or structures within the buffer, and maintains the original grade), provided that the total area of buffer impacts is less than 5,000 square feet.

PLEASE NOTE THAT BANK AND SHORELINE STABILIZATION STRUCTURES ARE NOT ELIGIBLE FOR COVERAGE UNDER THE VARIANCE BY RULE

# THE VARIANCE BY RULE IS SUBJECT TO THE FOLLOWING REQUIREMENTS:

- Disturbance of existing buffer vegetation shall be minimized.
- Final stabilization must include a re-vegetation plan as described in the most recent publication of the Division's "Streambank and Shoreline Stabilization" guidance. Native riparian vegetation is recommended.
- Temporary vegetative measures must be implemented within 14 calendar days following the completion of any soil disturbance and the site shall be stabilized at the end of every day until project completion.
- Proper and full implementation of the erosion control measures in 391-3-7-.11(9)(g)1.ii of the Rules.
- Post construction stormwater management practices should be considered. Best Management practices can be found in the latest edition of the Georgia Stormwater Management

- Manual or the Coastal Supplement to the Georgia Stormwater Management Manual.
- All other applicable federal, state and local laws, rules and ordinances, including erosion and sedimentation control must be fully complied with prior to commencement of project construction.

# THE FOLLOWING INFORMATION MUST BE MAINTAINED ON-SITE UNTIL FINAL STABILIZATION OF THE SITE IS COMPLETE:

- Site Plan that shows the locations of all structures, impervious surfaces and the boundaries of the area of soil disturbance both inside and outside of the buffer. The exact area and length of the buffer to be impacted shall be accurately and clearly indicated.
- Documentation that adequate erosion control measures are incorporated into the project plans and specifications.

ANY ACTIVITY THAT DOES NOT MEET THE REQUIREMENTS OF 391-3-7-.11(9)(g) WILL BE CONSIDERED IN VIOLATION OF THE VARIANCE BY RULE

# VARIANCE BY RULE NOTIFICATION REQUIREMENTS

Notification of Variance by Rule form must be submitted to the Department of Natural Resources, Environmental Protection Division for review at least 14 days prior to the commencement of land-disturbing activities. Unless notified by the EPD to the contrary, the applicant is authorized to encroach into the buffer 14 days after the notification form is received by the EPD. Notification must be submitted by return receipt mail (or similar service) to both EPD and the Local Issuing Authority (if applicable).

#### **DEFINITIONS**


- a. "Buffer" means the area of land immediately adjacent to the banks of State Waters in its natural state of vegetation, which facilitates, when properly vegetated, the protection of water quality and aquatic habitat (O.C.G.A. 12-7-3(2)).
- b. "Coastal Marshlands" shall have the same meaning as in Code Section 12-5-282.

- c. "Land Disturbing Activity" means any activity which may result in soil erosion and the movement of sediments into State Waters or onto lands within the State, including but not limited to grubbing, dredging, grading, excavation, transporting, and filling of land, but not including those practices to the extent described in O.C.G.A. 12-7-17 (O.C.G.A. 12-7-3(9)).
- d. "Maintenance" means actions necessary or appropriate for retaining or restoring a currently serviceable improvement to the specified operable condition to achieve its maximum useful life. Maintenance includes emergency reconstruction of recently damaged parts of a currently serviceable structure so long as it occurs within a reasonable period of time after damage occurs. Maintenance does not include any modification that changes the character, scope or size of the original design.
- e. "Serviceable" means usable in its current state or with minor maintenance but not so degraded as to essentially require reconstruction.
- f. "State Waters" means any and all rivers, streams, creeks, branches, lakes, reservoirs, ponds, drainage systems, springs, wells, and other bodies of surface or subsurface water, natural and artificial, lying within or forming a part of the boundaries of the State which are not entirely confined and retained completely upon the property of a single individual, partnership, or corporation, except as may be defined in O.C.G.A. 12-7-17(8) or (O.C.G.A. 12-7-3(16)).



# Insert Tab 4 NPDES

# Back of Tab





# What is NPDES? National Pollutant Discharge Elimination System Created by the Federal Clean Water Act to control water pollution by regulating the discharge of pollutants to surface waters The GA EPD has been "authorized" by the EPA to issue NPDES General Permits within the State

#### **3 NPDES General Permits**

GAR100001 – Stand Alone GAR100002 – Infrastructure

GAR100003 - Common Development

- The Permits became effective on August 1, 2018
   Valid for 5 years (Expires July 31, 2023)
- Permits are available at:
- www.epd.georgia.gov
- www.gaswcc.georgia.gov

4

# Part I. Coverage Under The Permit Permit Area Eligibility Definitions

## **Coverage Under the Permit**

- Permit Area
- These permits regulate point source discharges of storm water to the waters of the State of Georgia from construction activities
- ▶ Eligibility
- Construction activities that will result in land disturbance equal to or greater than one (1) acre
- Construction activities involving <u>less than one (1)</u> <u>acre</u> which are a part of a larger common development (i.e. greater than one (1) acre)

Part I.A. & I.C.

6

# "Construction Activity"

- The disturbance of soils associated with clearing, grading, excavating, filling of land, or other similar activities
- Does not include agricultural and silvicultural practices, but does include agricultural buildings

Part I.B.

#### "Stand Alone Construction"

(GAR100001)

Construction activities that are not part of a common development where the primary permittee chooses not to use secondary permittees

COLLAG CINEDAS

Part I.B.

#### "Infrastructure Construction"

(GAR100002)

Construction activities that are not part of a common development that include the construction, installation, and maintenance of roadway and railway projects and conduits, pipes, pipelines, substations, cables, wires, trenches, vaults, manholes, and similar or related structures for the conveyance of natural gas, liquid petroleum products, electricity, telecommunications, water, storm water, or sewage

Part I.B



### **Infrastructure Eligibility**

- Infrastructure construction projects that will result in <u>contiguous land disturbance</u> equal to or greater than one (1) acre
- Contiguous areas of land disturbances includes those areas of land disturbances solely separated by:
  - Drilling & Boring activities
  - Waters of the State and adjacent State buffers
  - Roadways and/or Railways and/or Intersections

Part I.C.1.a. & b.

#### **Infrastructure Exemptions**

- Coverage under this permit is **not** required for infrastructure construction projects that consist solely of <u>routine maintenance</u> for the original purpose of the facility that is performed to maintain the original line and grade and the <u>hydraulic capacity</u>
- Must comply with the following conditions:
  - No mass grading
  - Stabilized by the end of each day
  - Duration of < 120 calendar days</li>
  - Final Stabilization at the end of the project

Part I.C.1.c

#### **Infrastructure Exemptions**

- Coverage under this permit is **not** required for infrastructure road construction projects that consist solely of <u>routine maintenance</u> for the original purpose of the facility that is performed to maintain the original line and grade and <u>vehicular capacity</u>
- Must comply with the following conditions:
- No mass grading
- Stabilized by the end of each day
- Duration of < 120 calendar days</li>
- Final Stabilization at the end of the project

Part I.C.1.d.

#### **Infrastructure Exemptions**

- Coverage under this permit is **not** required for railroad construction projects and emergency re-construction that consist solely of <u>routine maintenance</u> for the original purpose of the facility that is performed to maintain the original line and grade and the hydraulic capacity
- Must comply with:
- The Federal Railway Safety Act
- The Interstate Commerce Commission Termination

Part I.C.1.e.

#### **Infrastructure Exemptions**

- Coverage under this permit is not required for infrastructure road construction projects that consist solely of the installation of cable barriers and guard rail for an existing facility within the existing rights-of-way
- Must comply with the following conditions:
  - No mass grading
- Stabilized by the end of each day
- · Final stabilization at the end of the project

Part I.C.1.f. 15

#### **Infrastructure Exemptions**

- Coverage under this permit is **not** required for infrastructure construction projects that consist of the installation of buried utility lines and comply with the following conditions:
  - (1) solely installed via vibratory plow,
  - (2) the conduit does not exceed 4 inches in diameter, and
  - (3) occurs within an existing stabilized right-of-way
- Must comply with the following conditions:
- No mass grading
- No tree clearing
- No change in grade
- Stabilized by the end of each day
- Final stabilization at the end of the project

Part I.C.1.g.

16

### "Common Development"

(GAR100003)

A contiguous area where multiple, separate, and distinct construction activities will be taking place at different times on different schedules under one plan of development on or after August 1, 2000



Part I R 17

#### **Permittees**

- Any entity that has submitted a Notice of Intent (NOI) and obtained permit coverage
  Primary Permittee"
- - The Owner or Operator or both of a tract of land for a construction site subject to the permit
- Secondary Permittee
  - An owner, individual builder, utility company, or utility contractor that conducts a construction activity within a common development with an <u>existing</u> primary permittee
- Tertiary Permittee
  - The Owner or Operator of remaining lot(s) within a common development conducting a construction activity where the primary permittee and all secondary permittees have submitted a Notice of Termination or where a primary permittee does not exist

18

# "Best Management Practices"

- Prohibitions of practicesMaintenance procedureTreatment requirements

- Practices to control spillage or leaks, sludge or drainage from raw
- Sound conservation and engineering practices to prevent and minimize erosion and resultant sedimentation

Part I.B.

19

### "Design Professional"

- A professional licensed in the State of Georgia in the field of:
  - Engineering
  - Architecture
  - Landscape Architecture
  - Forestry
  - Geology
  - · Land Surveying
- A person that is a Certified Professional in Erosion & Sediment Control (CPESC) with a current certification by EnviroCert International, Inc.

Part I.B.

20

#### "Certified Personnel"

- A person who has successfully completed the appropriate certification course approved by GSWCC
  - Level 1A Contractors, Builders, Superintendents, Consultants
  - <u>Level 1B</u> Regulatory Inspectors
  - <u>Level II</u> Design Professionals or Plan Reviewers

A "Certified Person" shall be on-site at all times when land-disturbing activities are being conducted

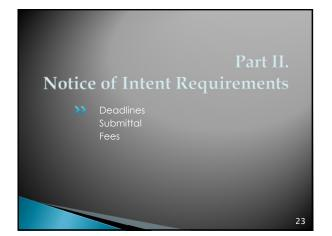
Part I.B.


21


#### "Normal Business Hours"

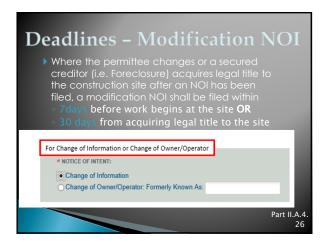
- Monday thru Friday, 8:00 a.m. to 5:00 p.m.
- Excluding:
  - Non-working Saturday
  - Non-working Sunday
- Non-working Federal Holiday


Part I.B. 22













#### Responsible Official and Preparer

- A duly authorized representative for the facility

  Only the RO account can
- Only the RO account can certify and submit applications in GEOS. Generally, for an RO to submit an application, they must first be approved by the EPD as the RO for that facility.
- facility.

   An RO can request additional Account Types through the GEOS system

- A preparer is someone who is assigned by a RO to create and prepare applications for their
- The preparer has no right to actually submit an application but can prepare applications for a single or multiple ROs that they have been associated with. The types of application and the facilities that the preparer can prepare applications for are all defined by the RO.
- An RO can be associated as a preparer for another RO.

#### Submittal

- All NOI types for primary, secondary, and tertiary permittees must be submitted to the EPD using the Georgia EPD Online System (GEOS)
  - A NOI for secondary permittee coverage can be submitted either concurrently with or after the submittal of the NOI by the primary permittee.
- ▶ The permittee shall retain a copy of the proof of submittal at the construction site or be readily available at a designated alternative location
- A copy of the NOI is to be submitted to the LIA where Land Disturbance Activity permits are issued

Part II.C. 30

#### **Tertiary Permittee Submittal Options**

- ▶ Option (1)
  - The permittee may submit a NOI for each individual lot and a new ES&PC Plan for each individual lot.
     For each NOI submitted, the Tertiary Permittee must submit a Notice of Termination
- Doption (2)
  - If the permittee's total land disturbance with the construction site is less than 5 acres and the total land disturbance within the individual lot(s) is less than 1 acre, the permittee may submit a single NOI and ES&PC Plan for a typical individual lot(s). A Notice of Termination is required for each individual lot

31

#### **Tertiary Permittee Submittal Options**

- Option (3)
  - The permittee may submit a <u>single NOI</u> Initial Notification for the entire construction site and a new ES&PC plan for the entire construction site
- The permittee may submit the NOI Initial Notification as either a Primary or Tertiary
- · A single Notice of Termination is required at the end
- The Primary Permittee must notify the legal title holders of each remaining lot(s) that these lot Owners will become Tertiary Permittee(s) – applicable to all lots, including lots that are less than one acre

32

#### **Utility Companies Submittal Options**

- A Utility Company may submit an annual Blanket Notice of Intent covering all construction activities within common developments statewide on or before January 15th of the year in which coverage is desired
- A copy of the <u>Blanket NOI</u> shall be provided to the primary permittee no less than seven (7) days prior to the commencement of construction activities by the Utility Company at each site

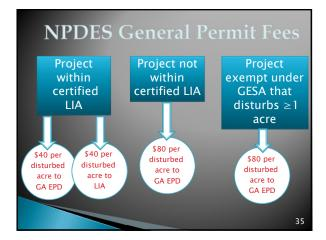
Part II.B.2(I)

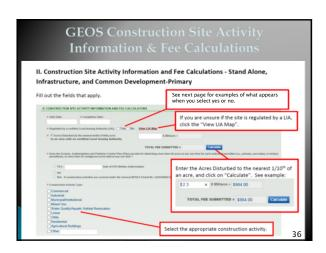
33

#### **NPDES General Permit Fees**

The Primary Permittee is solely responsible for the payment of fees for all planned land disturbing activities, including all land disturbing activities within a Common Development that will be conducted by the Secondary Permittees and/or Tertiary Permittees.

Part II.D. 34









# Discharges into, or within one mile upstream of and within the same watershed as, any portion of a Biota Impaired Stream Segment Impaired Stream Segment(s) with criteria: Bio F (Impaired Fish Community) and/or Bio M (Impaired Macroinvertebrate Community) within Category 4a, 4b, or 5 and the potential cause is Either "NP" (nonpoint source) or "UR" (urban runoff)

Part III.C. 39

#### **Impaired Streams**

- The ES&PC Plan must include at least four (4) BMPs for those areas of the site which discharge to the Impaired Stream Segment
- ▶ Part III.C.2. (a) (v)



- Additional Plan Requirements (a-v

  a. During all construction activities as defined in this permit, double the width of the 25 foot undisturbed vegetated buffer along all State waters requiring a bu and the 50 foot undisturbed vegetated buffer along all State waters (classified "trout streams" requiring a buffer. During construction activities, EPD will not grant variances to any such buffers that are increased in width pursuant to this section.

  - Use baffles in all temporary sediment basins and retrofitted stormwater management basins to at least double the conventional flow path length to the outlet structure.
  - A large sign (minimum 4 feet x 8 feet) must be posted on site by the actual start date of construction. The sign must be visible from a public roadway. The sign must identify the following: (1) the construction site, (2) the permittee(s), (3) the contact person(s) along with their telephone number(s), and (4) the permittee-hosted website where the Plan can be viewed. The permittee-hosted website where the Plan can be viewed must be provided on the submitted NOI. The sign must remain on site and the Plan must be available on the provided website until a NOT has been submitted.

    Part III.C.2. 41

Part III.C.2. 41

#### Additional Plan Requirements (a-v

- Use flocculants or coagulants and/or mulch to stabilize all areas left disturbed for more than seven (7) calendar days in accordance with Part III.D.1. of this permit.
- Conduct turbidity sampling after every rain event of 0.5 inch or greater within any 24 hour period, recognizing the exceptions specified in Part IV.D.6.d. of th permit.
- Comply with the applicable end-of-pipe turbidity effluent limit, without the "B defense" as provided for in O.C.G.A. 12-7-6(a)(1).

- Use "Dirt II" techniques available on the EPD website, to model and manage all construction stormwater runoff (including sheet flow). All calculations must be included on the Plan.

|   | _ |
|---|---|
| 1 | 1 |
|   |   |

# Additional Plan Requirements (a-v) Add appropriate organic soil amendments (e.g., compost) and conduct pre-apost-construction soil sampling to a depth of six (6) inches to document improved levels of soil carbon after final stabilization of the construction site Use appropriate erosion control slope stabilization instead of concrete in all construction stormwater ditches and storm drainages designed for a 25 year, 24 hour rainfall event. Use flocculants or coagulants under a passive dosing method (e.g., flocculant blocks) within all construction stormwater ditches and storm drainages that fee into temporary sediment basins and retrofitted management basins. Install sod for a minimum 20 foot width (in lieu of seeding) after final grade has been achieved, along the site perimeter wherever construction stormwater (including sheet flow) may be discharged. Conduct soil tests to identify and to implement site-specific fertilizer needs.

# Additional Plan Requirements (a-v

- Apply the appropriate compost blankets (minimum depth 1.5 inches) to protect so surfaces until vegetation is established during the final stabilization phase of the construction activity.
- Use alternative BMPs whose performance has been documented to be superior to conventional BMPs as certified by a Design Professional (unless disapproved by EPD of the Georgia Soil and Water Conservation Commission).

  Limit the total planned site disturbance to less than 15% impervious surfaces (excluding any State-mandated buffer areas from such calculations). All calculations must be included in the Plan.

- Install Post Construction BMPs (e.g., runoff reduction BMPs) which remove 80% TSS as outlined in the Georgia Stormwater Management Manual known as the Blue Book or ar equivalent or more stringent design manual.

Part III.C.2.

44

### **Exclusions**

- ▶ These impaired stream requirements are not applicable to the following:
- Tertiary permittees with a Plan(s) for a typical individual lot(s), if the total land disturbance within the construction site is less than five (5) acres and the total land disturbance within each lot is less than one (1) acre
- Utility companies and utility contractors if they are secondary permittees provided that they implement the BMPs detailed in the primary permittee's Plan
- Those discharges located within one (1) linear mile, but are not located within the watershed of any portion of that impaired stream segment

Part III.C. 45

# **Resource Information**

- Georgia's 305(b)/303(d) List Documents (Approved) can be viewed at: http://epd.georgia.gov/georgia-305b303d-list-documents
- Georgia's 305(b)/303(d) Impaired Streams can be viewed at:
- http://www.gaswcc.org/maps2/
- GIS Data Sets are available on the GA EPD website in ESRI ArcGIS 10.0 Shapefile and KMZ file format at:

http://epd.georgia.gov/geographic-informationsystems-gis-databases-and-documentation

46



# **TMDL Implementation Plan**

TMDL = Total Maximum Daily Load

The ES&PC Plan must address any site-specific conditions or requirements included in the TMDL Implementation Plan if the TMDL Implementation Plan for <u>sediment</u> was finalized at least 6 months prior to the permittee's submittal of the NOI

The list of TMDL Implementation Plans can viewed on the GA EPD website at www.epd.georgia.gov

Part III.C.1.

# TMDL Implementation Plan

TMDL = Total Maximum Daily Load

If no site-specific conditions or requirements have been included in the TMDL Implementation Plan for the applicable stream segments:

"NPDES construction activities are considered a significant source of pollution and compliance with the Permits should lead to sediment loading for construction sites at or below applicable targets"

Part III.C.1

49

# Part IV. ES&PC Plan

Stream Buffer Exemptions Compliance Contents of the ES&PC Plar Inspections Sampling

50


# **Stream Buffer Exemptions**

- Stream crossings for water & sewer lines and buffer crossings for fences <u>provided</u>
  - It is within 25° of perpendicular to the stream
    And the disturbance is not more than 50 ft. wide within the buffer
- ▶ Ephemeral Streams excluding Trout streams
- Drainage Structures warm water streams only
- ▶ Roadway Drainage Structures
- Construction of bulkheads or seawalls only on:

  Lake Sinclair & Lake Oconee

Part IV.(i-ii)







# **Stream Buffer Exemptions**

- Stream crossings for Utility Lines for any EMC, municipal electrical system (MES) or public utility under the regulatory jurisdiction of the PSC and/or FERC or any Cable Television System
- Right-of-Way Posts, Guy Wires, Anchors, Survey Markers and the replacement or maintenance of existing utility structures (1) undertaken by any EMC/MES or public utility under the regulatory jurisdiction of the PSC and/or FERC or (2) undertaken by DOT, GA Highway Authority, State Road & Tollway Authority or any municipality or county.

Part IV.(i-ii) 55

# **Stream Buffer Exemptions**

Maintenance, repair and/or upgrade of SWCD Watershed Dams when under the technical supervision of USDA-NRCS



Part IV.(i-ii) 56

## **Coastal Marshlands Buffer Exemptions**

- ▶ Public drinking water system reservoirs
- Utility line crossings
  - Not more than 50 ft. width of disturbance within the buffer
- ▶ Aerial utility line crossings
- Does not exceed 100 linear ft.
- Constructed to minimize the number of crossings
- Disturbance to underlying vegetation is minimized
- · Vegetation is re-established in bare areas
- ▶ Fences

Part IV.(i-iii) 57

| • | $\sim$ |
|---|--------|
|   |        |
|   |        |

### **Coastal Marshlands Buffer Exemptions**

Right-of-Way Posts, Guy Wires, Anchors, Survey Markers and the replacement or maintenance of existing utility structures (1) undertaken by any EMC/MES or public utility under the regulatory jurisdiction of the PSC and/or FERC or (2) undertaken by DOT, GA Highway Authority, State Road & Tollway Authority or any municipality or county.

> Part IV.(i-iii) 58

# **ES&PC Plan**

- A site-specific <u>Erosion</u>, <u>Sedimentation and Pollution Control</u> Plan shall be designed, installed, and maintained for the entire construction activity
- The ES&PC Plan must be prepared by a certified "design professional" as defined by the permit

John Doe

Level II Certified Delgn Professional

CERTIFICATION NUMBER 99999

ISSUED 07/2020 EXPIRES 07/2023

59

# Signature

- The ES&PC Plan shall be <u>signed</u> in accordance with Part IV. and be retained on site (or a readily accessible location)
- The primary permittee of a common development shall ensure
  - That each secondary permittee is provided with a copy of the Plan
  - That each secondary permittee signs the Plan
  - That each secondary permittee <u>understand their</u> <u>role</u> in implementing the Plan

Part IV.B.1

# **Keeping Plans Current**

- The primary, secondary, or tertiary permittee(s) shall amend their Plan whenever there is a change in design, construction, operation, or maintenance, which has a significant effect on BMPs with a hydraulic component
- Amendments must be certified by the "design professional"
- ▶ Hydraulic Component
  - BMPs where the design is based upon rainfall intensity, duration and return frequency of storms

Part IV.C.

### **BMP** Deficiencies or Failures

- Applies to failed or deficient BMPs (beyond routine maintenance)
- Resulted in sediment deposition into State waters
- Permittee shall immediately take all reasonable steps to address the condition, including cleaning up any contaminated surfaces
- ▶ Summary of violations to be sent to EPD

Part III.D.6 62

### **BMP** Deficiencies or Failures

- Correct BMPs as follows:
  - When the repair does not require a new or replacement BMP or significant repair, the BMP failure or deficiency must be repaired within two (2) business days from the time of discovery
  - When repair requires a new or replacement BMP or significant repair, the installation of the new or modified BMP must be completed and BMP must be operational by no later than seven (7) days from the time of discovery.
  - If it is infeasible to complete installation or repair within seven (7) days, permittee must document why plus a schedule for installing or repairing the BMP to make the BMP operational

| _ |     |
|---|-----|
| า | 1   |
| _ | - 1 |

# Erosion & Sediment Control: Covering of Building & Waste Materials

- Cover materials to minimize exposure to precipitation and minimize the discharge of pollutants
- Materials to cover:
  - building materials, building products, construction wastes, trash, landscape materials, fertilizers, pesticides, herbicides, detergents, sanitary waste and other materials present on the site
- Measures to provide cover:
  - plastic sheeting or temporary roofs
- Not required when exposure will not result in or pose little risk of a discharge of pollutants

Part IV.D.3.c.(2)

64

# 50+ Acre Sites

- > Stand Alone
  - $^{\circ}$  The Plan shall limit the amount of disturbed area to no greater than 50 acres at any one time
- ▶ Infrastructure
  - There is no limitation on the amount of disturbed
- Common Development
  - The Plan shall limit the amount of disturbed area to no greater than 50 acres for each individual permittee at any one time, and <u>no more than 50</u> contiguous acres total at any one time

Part IV.D.3.

65

# 50+ Acre Sites

- The GA EPD will approve or disapprove such requests within 35 days of receipt
- If the GA EPD approves a request to disturb 50 acres or more at any one time, at least four (4) BMPs from Part III.C.2. (a) – (v) shall be included on the Plan

Part IV.D.3.

# 7-Day Letter

- For <u>Stand Alone</u>, <u>Common Development</u> & <u>non-linear Infrastructure</u> construction activities, the "design professional" who prepared the ES&PC Plan must inspect the installation of the initial sediment storage requirements and perimeter control BMPs within seven (7) days after installation
- The "design professional" must report the results of the inspection to the permittee within seven (7) days and the permittee must correct all deficiencies within two (2) business days of receipt of the inspection report.

Part IV.A.5. 67

# 7-Day Letter

- Alternatively, for <u>linear Infrastructure</u> construction activities, the "design professional" who prepared the ES&PC Plan must inspect the installation of the sediment storage installation of the sediment storage requirements and perimeter control BMPs for the INITIAL SEGMENT (≥ 10% of total disturbed area but not < one (1) acre) of the linear infrastructure project and ALL SEDIMENT BASINS within seven (7) days after installation.

  The "design professional" must report the results of the inspection to the permittee within seven (7) days and the permittee must correct all deficiencies within two (2) business days of receipt of the inspection report.
- receipt of the inspection report.

68

# Contents of the Plan Part IV.D 69

# **Permittee Inspections**

### Daily

- Petroleum storage
- Locations where vehicles enter and exit the site
- exit the site
  Measure & record
  rainfall within
  disturbed areas that
  have not met final
  stabilization every 24
  hours except any
  non-working
  Saturday, Sunday and
  Federal Holiday,
  (N/A for Secondary
  Permittee)

### Weekly & After ≥½' Rainfall

- Disturbed areas
  Areas used for storage of materials that are exposed to precipitation
- Structural control measures (BMPs)
   Discharge points
- For Infrastructure
  Construction projects,
  these inspections are
  required every 14 days
  and after ≥½ rainfall

### Monthly

- Areas of the site that have undergone "final stabilization"
- Discharge Points

Part IV.D.4.a-c.(1-6)

70

|            |                                 | Daily Rainfall Log   |
|------------|---------------------------------|--|
| Project Na | ame'                            |  |
| Project Lo |                                 |  |
| Month:     | readon.                         | Year:  |
| Type of D  | evice Used to Measure Rainfall: |  |
| Device Lo  |                                 |  |
|            | Di                              | aily Rainfall Monit  |
| Date       | Rainfall Amount, Inches         | Time Reported By   |
| Date       | Ka man Ameun, mene              | No. of the last of |
|            |                                 |  |
|            |                                 |  |
|            |                                 |  |
|            |                                 |  |
|            |                                 |  |
|            |                                 |  |
|            |                                 |  |
|            |                                 |  |
|            |                                 |  |

# **Secondary Permittee Daily Inspections**

- Utility Companies & Contractors
  - Areas disturbed by the utility company or contractor which have not undergone final stabilization.
- Areas used by the utility company or contractor for storage of materials exposed to precipitation that have not undergone final stabilization
- Structural control measures identified in the ES&PC Plan
- Not applicable when utility company or contractor are performing service line installations or conducting repairs on existing line installations.

Part IV.D.4.b.(2)

# **Permittee Inspection Results**

- If BMP deficiencies are identified during an inspection, the BMP deficiencies should be documented and corrected as soon as
  - If corrective action requires a revision to the Plan, the Plan must be revised within 7 calendar days of the inspection.
  - Any Plan revisions must be implemented within 7 calendar days of the inspection.

Part IV.D.4.a-c.(5)

73

# **Permittee Inspection Results**


- If BMP deficiencies are identified during a Secondary Permittee inspection, the Secondary Permittee must notify the Primary Permittee of any suspected BMP design deficiencies within 24 hours
  - Primary Permittee must evaluate any suspected BMP design deficiencies within 48 hours of notice.
  - If corrective action requires a revision to the Plan, the Plan must be revised within 7 calendar days of notification.
  - Any Plan revisions affecting their site(s) must be implemented by the Secondary Permittee within 48 hours of notice by the Primary Permittee.

74

Part IV.D.4.a-c.(5)

# **Permittee Inspection Reports**


- All inspection reports must be retained at the site (or readily available at a designated alternative location)
  All permit violations (Part V.A.(2)) must be documented in the site records within 7 days of discovery and a report of these violations must be submitted to the appropriate GA EPD District Office within 14 days of discovery.

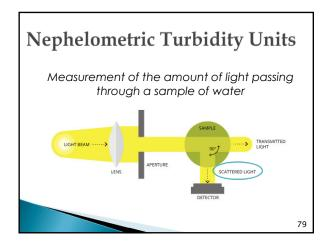


# **Sampling Requirements**

- These permits require the sampling of nephelometric turbidity in <u>receiving</u> <u>water(s)</u>, <u>outfalls</u>, or <u>combination</u> thereof
- Applicable to
- Primary permittees Total planned disturbance equal to or greater than one (1) acre
- Secondary permittees N/A
- Tertiary permittees Total planned disturbance equal to or greater than <u>five (5) acres</u>

Part IV.D.6. 77





# Sampling Methodology

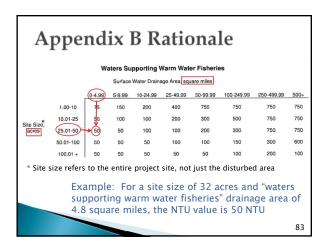
- The analytical method included on the ES&PC Plan must include quality control/quality assurance procedures
- The narrative on the ES&PC Plan must include a precise sampling methodology for each sampling location
- All sampling shall be collected by "grab samples" and analyzed in accordance with the methodology and test procedures established by 40 CFR Part 136 & "NPDES Storm Water Sampling Guidance Document, EPA 833-8-92-011"

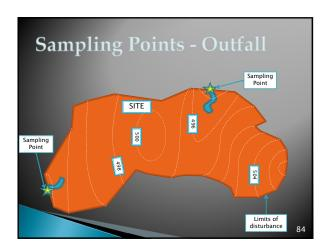
Part IV.D.6. 80

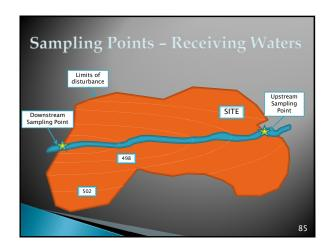
# Sampling Containers should be labeled prior to collection Large, well cleaned glass or plastic jars should be used for collecting samples The samples should be taken from the center of the receiving water The container should be held so that it faces upstream The samples should be kept free of floating debris Samples should be analyzed within 48 hours after collection Part IV.D.6.

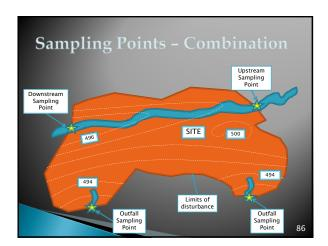
### Sample Methodology Outfall Sampling Methodology Receiving Waters Methodology A rationale must be ▶ The <u>increase</u> in included on the Plan turbidity from the Upstream sample to for the NTU limit(s) the Downstream selected from sample shall not be Appendix B rationale more than: 10 NTUs (Cold Water) 25 NTUs (Warm Water)

Part III.D.4. & 5.









# **Sampling Frequency**

- Samples from the following qualifying events shall be taken <u>no more than twelve (12) hours</u> after the beginning of the storm water discharge:
  - The first rain event that reaches or exceeds 0.5 inch <u>after all clearing and grubbing operations</u> have been completed, but prior to completion of mass grading operations
  - The first rain event that reaches or exceeds 0.5 inch either ninety (90) days after the first sampling event or after all mass grading operations have been completed, but prior to submittal of a NOT

Part IV.D.6.d.3(a-b)

# **Additional Sampling**

If any BMPs on site are not properly designed, installed, and maintained, turbidity samples shall be taken for <u>each subsequent</u> rain event that reaches or exceeds 0.5 inch until the selected turbidity standard is attained <u>OR</u> inspections determine that BMPs have been installed and maintained properly

Part IV.D.6.d.3(c)

# **Sampling Frequency**

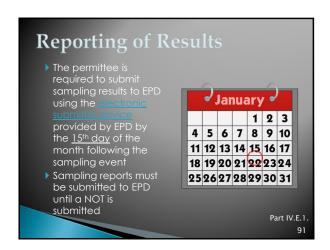
Where sampling is required but not possible (or not required because there was no discharge), the primary permittee, or the tertiary permittee, must include a written justification in the inspection report of why sampling was not performed. Providing this justification does not relieve the permittee of any subsequent sampling obligations

Part IV.D.6.d.3(d) 89

# **Reporting of Results**

- ▶ Sampling reports must be submitted to EPD using the electronic submittal service provided by EPD
- Reports should include the following:
  - a. The rainfall amount, date, location and time of sampling
  - b. The name of the certified personnel who performed the sampling
  - c. The date the analyses were performed
- d. The time the analyses were performed
- e. The name of the certified personnel who performed the analyses
- f. References and written procedures for analytical techniques
- g. Results of the analyses, including instrument readouts
- h. Results which exceed 1000 NTU shall be reported as "exceeds 1000 NTU"
- Certification statement that sampling was conducted per the Plan
  Part IV.E.2.(a

. س





# **Retention of Records**

- The following records shall be retained at the site or be made readily available at a alternative location:
  - Notice of Intent
  - ES&PC Plan
  - Design Professional 7-Day Inspection Letter (N/A for Secondary)
  - Sampling Results & Reports (N/A for Secondary)
  - Inspection Reports
  - Violation Reports
  - Daily Rainfall Information (N/A for Secondary)

Part IV.F.1.(a-g) & Part IV.F.2.(a-d)

# **Retention of Records**

- ▶ All of the previous records plus the Notice of Termination must be retained by the permittee who either produced or used it for a period of at least three (3) years from the date the NOT is submitted
- This period may be extended by request of the GA EPD at any time

Part IV.F.4.

**Termination of Coverage** 

# **Notice** of Termination

- Eligibility for all permits
   All planned construction activities have been completed
  - Where the entire site has undergone final stabilization
  - All storm water discharges have ceased
  - The site is in compliance with the permit All temporary BMPs have been removed

Part VI.A.1.

# **Termination Eligibility**

### Common Development

- May submit a Notice of Termination, even if all planned construction activities <u>have not</u> <u>been completed</u>, if and only if in addition to the above:
  - Construction activities have ceased for ninety (90) days
  - Final stabilization has been implemented by the primary and all secondary permittees
  - All secondary permittees have submitted a NOT

Part VI.A.1 97

# **Termination Eligibility**

### Infrastructure Construction

- Primary permittee may submit a Notice of Termination for each phase of the project, not to exceed four (4) phases
- The disturbed acreage for each phase must be equal or greater than 25% of the total disturbed acreage – except for the final phase
- For the final phase, the disturbed acreage must be equal to or greater than 10% of the total estimated disturbed acreage

Part VI.A.1. 98

# "Final Stabilization"

All soil disturbing activities at the site have been completed, and that for unpaved areas and areas not covered by permanent structures, 100% of the soil surface is uniformly covered in permanent vegetation with a density of 70% or greater, or landscaped according to the Plan (uniformly covered with landscaping materials in planned landscaped areas), or equivalent permanent stabilization measures as defined in the Manual (excluding a crop of annual vegetation and seeding of target perennials appropriate for the region)

Part I.B. 99

|  | For Notice of Termination, Select the appropriate reason  |
|--|---|
| * PERMIT TYPE:   | for termination.  |
| GAR100001 - Stand Alone GAR100002 - Infrastructure GAR100003 - Common Development  |   |
| NOTICE OF TERMINATION ELIGIBILITY:   |   |
| * Please select:   |   |
| Construction Activities Ceased and Final Stabilization Co<br>Final stabilization means that 100% of the soil surface is o<br>removed.  | explained  versed in permanent vegetation with a density of 70% or greater or landscaped according to the plan and all temporary ISAPs  |
| O No Longer Owner and/or Operator of Facility/Construction   | n Site  |
| O Partial Termination (applicable only to NPDES General Pr   | rmit No. GAR100002)   |
| CERTIFICATIONS:  |   |
| * [Applicable only to NPDE'S General Permit No. GARSSI   | 002) 1 certify under penuity of law that either: (a) all storm water discharges associated with construction activity authorized by this contraction activity authorized by this contraction activity authorized by the contraction of the contraction activity authorized by the contraction of the contr  |
| period have ceased, the site is in compliance with this per<br>or Operator has assumed operational control of the period<br>influstrature construction project is not required under Pra-<br>activity to selens of Georgia is uniswell under the Georgia<br>of Certify with the site of law that this document and all<br>personnel property gathers and control the influencation use.  | \$20.7 Levely under possibly of there that offers: (i) all distant washer distribution accorded with construction activation plants by the contraction of the contraction activation of the contraction activation of the contraction of the contr |
| period have ceased, the side an constitution of the period or Operation has assumed operational control of the period influential control of the period influential constitution project is not required under Practicity to waters of Concepts in outselful under the Groups activity to waters of Concepts in outselful under the Groups are the Concepts of | and off several gibbs have been also did to the singuin of several of Colonia of the Several of Sev  |
| period have cossen, the sits as a complainer self that per<br>or operator has assumed operational control of the period<br>inflamination constriction project is not require under Pro-<br>scriber to waters of Concigos is undered under the Concigos<br>activity to waters of Concigos in undered under the Concigos<br>— It entity would be used to be the situation of the<br>personnel property garber than a facility the information sati<br>personnel property garber to the plant this document and all<br>personnels, including the possibility of feet to a formation<br>advantagles, including the possibility of feet to a formation  | and the desiration of the control of  |
| period have cased, the six as a complainer set that per<br>or operation has assumed operational control of the period<br>inflamination constriction project is not require under the<br>activity is walker of Concigita is underliked under the Concig-<br>ation of the concision of the concision of the concept<br>of the control of the concept of the concept of the<br>personnel property garber than a facility the information and<br>advantagine, including the possibility of feets and increases   | and off several gibbs have been also did to the singuin of several of Colonia of the Several of Sev  |
| period have cased, the six as a complainer set that per<br>or operation has assumed operational control of the period<br>inflamination constriction project is not require under the<br>activity is walker of Concigita is underliked under the Concig-<br>ation of the concision of the concision of the concept<br>of the control of the concept of the concept of the<br>personnel property garber than a facility the information and<br>advantagine, including the possibility of feets and increases   | and the desiration of the control of  |

### **Contents**

- The NPDES permit number ex.) GAR100001
- The project site name and location must correspond to NOI
- The owner/operator's legal name, address, telephone, and email
- Indication whether permittee is primary, secondary, or tertiary
- The name of the receiving water(s)
- Copies of all sampling reports not previously submitted to EPD
- ▶ Signed Certification Statement

Part VI.B. 101

# Submittal

All Notices of Termination shall be submitted to EPD using the electronic submittal service provided by EPD AND a copy to the Local Issuing Authority (LIA) in jurisdictions authorized to issue Land Disturbing Activity (LDA) permits

Part VI.C. 102

# **Summary**

- NPDES Permits govern land disturbance of one (1) acre or more and individual lots within a common development
- Notice of Intent has to be submitted fourteen (14) days prior to the commencement of construction activities
- All ES&PC Plan contents can be found in Part IV. of the permits
- Notice of Termination can only be filed once the site has reached final stabilization



# **Insert Yellow Sheet**

# **Back of Yellow Sheet**



### Richard E. Dunn, Director

### **Watershed Protection Branch**

2 Martin Luther King, Jr. Drive Suite 1152, East Tower Atlanta, Georgia 30334 404-463-1511

### **FACT SHEET**

APPLICATION FOR GENERAL NATIONAL POLLUTANT DISCHARGE ELIMINATION SYSTEM PERMITS NO. GAR100001, NO. GAR100002, AND NO. GAR100003 FOR STORM WATER DISCHARGES ASSOCIATED WITH CONSTRUCTION ACTIVITY

May 4, 2018

### **Regulatory Background**

The 1972 amendments to the Federal Clean Water Act (CWA), also referred to as the Federal Water Pollution Control Act (FWPCA), prohibit the discharge of any pollutant to the waters of the United States from a point source unless the discharge is authorized by a National Pollutant Discharge Elimination System (NPDES) permit. Initial efforts to improve water quality under the NPDES program focused on reducing pollutants in discharges of industrial process wastewater and from municipal sewage treatment plants.

In response to the need for comprehensive NPDES requirements for discharges of stormwater, Congress amended the CWA in 1987 to require the U.S. Environmental Protection Agency (EPA) to establish phased NPDES requirements for stormwater discharges. EPA published an initial permit application and other requirements for certain categories of stormwater discharges associated with industrial activity, including construction activities, on November 16, 1990 (50 FR 47990) and on April 2, 1992 (57 FR 11394).

The CWA provisions are reflected in O.C.G.A. § 12-5-29 and O.C.G.A. § 12-5-30 and also in the Georgia Rules and Regulations for Water Quality Control (Rules) Chapter 391-3-6-.16 which specifies requirements for stormwater permits. In addition, the Rules Chapter 391-3-6-.03 defines waters of the state.

The Georgia Environmental Protection Division (EPD) amended the Georgia Rules and Regulations for Water Quality Control (Rules) in April 1990 to allow the issuance of general permits. EPD was granted the authority to issue NPDES general permits by EPA in January 1991. Georgia is a fully authorized State and administers its own NPDES program.

### **NPDES Permits**

A NPDES permit authorizes the discharge of a pollutant or pollutants into a receiving water under certain conditions. The NPDES program relies on two types of permits: individual permits and general permits. An individual permit is a permit specifically tailored for an individual

Page 2 of 7

discharger for a specific time period (not to exceed five (5) years). A general permit covers multiple facilities, sites, and activities within a specific category for a specific time period (not to exceed five (5) years). Both types of permits are subject to public comment prior to permit issuance. The Federal Regulations, 40 CFR Part 122.26, specify who must apply for NPDES coverage and the requirements that must be included in a NPDES permit.

### General NPDES Permits No. GAR100001, No. GAR100002 and GAR100003

NPDES General Permit No. GAR100000 (permit) for stormwater discharges associated with construction activity was issued in 2000 and regulated construction activities that disturbed five (5) or more acres. In 2003, in response to the December 1999 Phase II final rule, the permit was reissued as three general permits that regulate construction activities that disturb one (1) or more acres. NPDES Permit No. GAR100001 regulates stand-alone construction sites, NPDES Permit No. GAR100002 regulates infrastructure construction sites, and NPDES Permit No. GAR100003 regulates common development construction sites. These permits were reissued in 2008 and 2013. The current permits are scheduled to expire July 31, 2018.

# **Regulated Construction Activities**

NPDES General Permits No. GAR100001, No. GAR100002 and No. GAR100003 will authorize the discharge of stormwater from sites where construction activities will result in contiguous land disturbances equal to or greater than one (1) acre or tracts of less than one (1) acre that are part of a larger common plan of development with a combined disturbance one (1) acre or greater. EPD can require an applicant to submit a NPDES permit application for an individual NPDES permit upon written notification to the applicant. In addition to stormwater discharges, the proposed general NPDES permits authorize certain non-stormwater discharges such as fire fighting water and uncontaminated groundwater.

The proposed permit complies with the anti-degradation requirements in the EPD Rules and Regulations for Water Quality Control, subparagraph 391-3-6-.03. Existing water quality will not be degraded by the issuance of this permit. The issuance of this permit will protect and improve existing water quality and is consistent with EPD's antidegradation policy. The proposed permits are being issued pursuant to the authority contained in O.C.G.A. §§ 12-5-27 and 12-5-30.

### Permit Coverage

Permit coverage must be obtained by submitting a fully completed Notice of Intent (NOI). The NOI will include basic information about the construction site and the receiving waters where the discharges occur.

Upon issuance of the permit, all NOIs for coverage under the General Construction Permits must be submitted through EPD's electronic submittal portal as required by EPA's Electronic Reporting Rule. Existing construction sites must submit a new NOI within ninety (90) days after the effective date of the permits in order to obtain coverage. New sites that begin construction

activities after the effective date of the permits must submit the NOI form at least fourteen (14) days prior to beginning construction activities.

The permittee must specify on the NOI whether or not the facility discharges stormwater associated with construction activity into an Impaired Stream Segment, or within one (1) linear mile upstream of and within the same watershed as, any portion of an Impaired Stream Segment identified as "not supporting" its designated use(s) as shown on Georgia's most current "305(b)/303(d) List Documents (Approved)." Georgia's 305(b)/303(d) List Documents may be reviewed on EPD's website. All permittees are responsible for reviewing each new version of the 305(b)/303(d) List Documents during the term of the permits to check for new stream segment listings.

### Term of the Permit

The proposed permit will be valid for a term of five (5) years in accordance with Federal regulations, which limit NPDES permits to a maximum term of five (5) years. The EPD can require an applicant to submit an application for an individual NPDES permit or an alternative general NPDES permit upon written notification to the applicant

### **Permit Changes**

Summary of General Permit Changes throughout Permits No. GAR100001, No. GAR100002, and No. GAR100003

The General Construction Permits contain the following revisions throughout multiple parts of the permits:

- To improve accuracy and reduce the need for minor permit revisions, hyperlinks have been removed from the permits and can now be found on EPD's website in the document titled "NPDES General Construction Permit References".
- Miscellaneous redundant language has been removed from the permits.
- The term "projects" has been changed to "sites" for consistency with the permit definitions.
- The permits contain changes as a result of EPD's implementation of the NPDES Electronic Reporting Rule. Specific changes are listed below:
  - Beginning on the effective date of the permit, All Notices of Intent (NOIs), Modification NOIs and Notices of Termination (NOTs) must be submitted through EPD's electronic submittal portal.
  - o The term "change of information" has been replaced by "modification".

Page 4 of 7

- o The permittee will be required to submit sampling reports electronically.
- o ES&PC Plans required to be submitted to the EPD District Offices must now be submitted electronically through EPD's electronic submittal portal or as a PDF on CD-ROM or other storage device.

### Summary of Changes to Part I. Coverage Under This Permit

- In Part I.B., the following definitions have been revised for clarity and/or consistency with established Regulations: "Permittee", "Phase or Phased", and "Primary Permittee".
- In Part I.B., the definition of "Infeasible" was added as follows: "Infeasible" means not technologically possible, or not economically practicable and achievable in light of best industry practices. The definition was taken directly from EPA's May 2014 Effluent Limitations Guidelines and Standards for the Construction and Development Point Source Category final rule.
- In Part I.E., the continuing obligations of permittees has been revised for clarification.

### Summary of Changes to Part II. Notice of Intent Requirements

• Part II.B.1.e. (as well as Part II.B.2.g. & Part II.B.3.f. in GAR100003) has been revised to better align with the language in the 305(b)/303(d) List Documents.

## Summary of Changes to Part III. Special Conditions, Management Practices, Permit Violations and Other Limitations

- Part III.C. has been revised to better align with the language in the 305(b)/303(d) List Documents.
- In Part III.C.2., all references to anionic polyacrylamide (PAM) have been replaced by "flocculants or coagulants" and "matting or blankets" has been replaced with "slope stabilization" to be consistent with the most recent Manual for Erosion and Sediment Control.
- In Part III.C.2., BMP options which were no longer "over and beyond" have been removed from the options to address impaired waters.
- Part III.C.2.d. has been revised to require the permittee to host a website where the ES&PC Plan can be viewed in addition to posting a sign The sign must remain on site and the ES&PC Plan must be available on the provided website until a NOT has been submitted.
- Part III.C.2.u., EPD added the following BMP option to address impaired waters: "Conduct inspections during the intermediate grading and drainage BMP phase and

during the final BMP phase of the project by the design professional who prepared the Plan in accordance with Part IV.A.5. of the permit."

- In Part III.C.2.v., EPD added the following BMP option to address impaired waters: "Install Post Construction BMPs (e.g., runoff reduction BMPs) which remove 80% TSS as outlined in the Georgia Stormwater Management Manual known as the Blue Book or an equivalent or more stringent design manual."
- Part III.D.1. has been revised to include correct references to the Permit.
- Part III.D.3. has been revised for clarity and the following language has been added:
  - "6. Whenever a permittee finds that a BMP has failed or is deficient (beyond routine maintenance) and has resulted in sediment deposition into waters of the State, the permittee shall immediately take all reasonable steps to address the condition, including cleaning up any contaminated surfaces so the material will not discharge in subsequent storm events. The permittee shall submit a summary of the violations to EPD in accordance with Part V.A.2. of this permit and shall correct such BMP as follows:
    - a. When the repair does not require a new or replacement BMP or significant repair, the BMP failure or deficiency must be repaired within two (2) business days from the time of discovery;
    - b. When the repair requires a new or replacement BMP or significant repair, the installation of the new or modified BMP must be completed and the BMP must be operational by no later than seven (7) days from the time of discovery. If it is infeasible to complete the installation or repair within seven (7) days, the permittee must document why it is infeasible to complete the installation or repair within the seven (7) day timeframe and document the schedule for installing or repairing the BMPs and making the BMPs operational as soon as feasible after the seven (7) day timeframe."

# Summary of Changes to Part IV. Erosion, Sedimentation and Pollution Control Plan

- Part IV.D.3.a.(1).(b). has been removed from the permits to be consistent with the minimum Federal requirements for stabilization as outlined in EPA's May 2014 Effluent Limitations Guidelines and Standards for the Construction and Development Point Source Category final rule.
- In accordance with 40 CFR Section 450.21(d)(2), Part IV.D.3.c.(2). of the permits has been revised to require permittees to provide cover for on-site construction wastes and building materials such that exposure to precipitation and stormwater is minimized.

• For clarification, Part IV.D.4.a.(2) has been revised as follows: "Measure and record rainfall within disturbed areas of the site that have not met final stabilization once every 24 hours except any non-working Saturday, non-working Sunday and non-working Federal holiday. The data collected for the purpose of compliance with this permit shall be representative of the monitored activity."

Appendix A has been updated to reflect current addresses.

### Summary of Permit Changes Specific to Permit No. GAR100002

- In Part I.C., coverage under the permit for infrastructure construction projects is not required for discharges of stormwater associated with infrastructure construction projects that consist solely of the installation of cable barriers and guardrail within existing rights-of-way, and for the installation of buried utility lines via vibratory plow. To be eligible for the exemption, projects must avoid mass grading, provide temporary or permanent stabilization at the end of each day and achieve final stabilization at the end of the project.
- Part II.B.1.k. has been revised for clarity.

# Summary of Permit Changes Specific to Permit No. GAR100003

• In Part II.B.2.l., EPD corrected the language regarding the requirement for a secondary permittee to submit a blanket NOI to the primary permittee no less than seven (7) days prior to the commencement of construction activities.

### **Procedures for the Formulation of Final Determination**

### Comment Period

The draft permits and supporting documents were available for review at the EPD office located at 2 Martin Luther King Jr. Drive, Atlanta, Georgia, 30334, between the hours of 8:00 a.m. and 4:30 p.m., Monday through Friday (except official State holidays). The draft permits and public notice were also posted on EPD's website on December 15, 2017.

### Public Hearing

A public meeting regarding the permits was held on January 31, 2018 at 9:00 a.m., followed by a public hearing at 10:00 a.m., in EPD's Training Room located at 4244 International Parkway, Suite 114, Atlanta, Georgia, 30354. Both oral and written comments were accepted at the public hearing; however, for the accuracy of the record, written comments were encouraged. No oral statements were made during the public hearing. Several persons, industry trade groups, and environmental groups provided comments on the proposed NPDES permits both in writing and by email to <a href="mailto:EPDComments@dnr.ga.gov">EPDComments@dnr.ga.gov</a>. The public comment period ended on February 1, 2018. Comments were considered in developing the final permits, and a response to each question was provided.

Page 7 of 7

### Contested Hearings

Any person who is aggrieved or adversely affected by the issuance of denial of a permit by the Director of EPD may petition the Director for a hearing if such petition is filed in the office of the Director within thirty (30) days from the date of notice of such permit issuance. Such hearing shall be held in accordance with EPD Rules, Water Quality Control, subparagraph 391-3-6-.01.

Petitions for a contested hearing must include the following:

- 1. The name and address of the petitioner;
- 2. The grounds under which the petitioner alleges to be aggrieved or adversely affected by the issuance of a permit;
- 3. The reason or reasons why petitioner takes issue with the action of the Director;
- 4. All other matters asserted by petitioner which are relevant to the action in question

### Issuance of the Permit When No Public Hearing is Held

If no public hearing is held, and, after review of the written comments received, the Director determines that a permit should be issued and that his determinations as set forth in the proposed permit are substantially unchanged, the permit will be issued and will become final in the absence of a request for a contested hearing. Notice of issuance or denial will be circulated to those persons who submitted written comments to the Director on the proposed permit within thirty (30) days from the date of the public notice of such proposed permit, and to all persons or groups included on the EPD mailing list.

If no public hearing is held, but the Director determines, after a review of the written comments received, that a permit should be issued but that substantial changes in the proposed permit are warranted, public notice of the revised determinations will be given and written comments accepted in the same manner as the initial notice of application was given and written comments accepted pursuant to EPD Rules, Water Quality Control, subparagraph 391-3-6-.06(7)(b). The Director shall provide an opportunity for public hearing on the revised determinations. Such opportunity for public hearing and the issuance or denial of a permit thereafter shall be in accordance with the procedures set forth above.

# **Insert Yellow Sheet**

# **Back of Yellow Sheet**



# Authorization To Discharge Under The National Pollutant Discharge Elimination System Storm Water Discharges Associated With Construction Activity For Stand Alone Construction Projects

In compliance with the provisions of the Georgia Water Quality Control Act (Georgia Laws 1964, p.416, as amended), hereinafter called the "State Act," the Federal Clean Water Act, as amended (33 U.S.C. 1251 et seq.), hereinafter called the "Clean Water Act," and the Rules and Regulations promulgated pursuant to each of these Acts, new and existing stormwater point sources within the State of Georgia that are required to have a permit, upon submittal of a Notice of Intent, are authorized to discharge stormwater associated with construction activity to the waters of the State of Georgia in accordance with the limitations, monitoring requirements and other conditions set forth in Parts I through VI hereof.

This permit shall become effective on August 1, 2018.

This permit and the authorization to discharge shall expire at midnight, July 31, 2023.

Signed this <u>16th</u> day of <u>May</u> 2018.



Richard E. Dunn, Director Environmental Protection Division

Pill 28

# TABLE OF CONTENTS

| Section | 1  | Page |
|---------|--|------|
|         |  |      |
| Part I. | COVERAGE UNDER THIS PERMIT   |      |
|         | A. Permit Area   | 4    |
|         | B. Definitions   | 4    |
|         | C. Eligibility   |      |
|         | D. Authorization   | 10   |
|         | E. Continuing Obligations of Permittees                                      | 10   |
| Part II | . NOTICE OF INTENT REQUIREMENTS  |      |
|         | A. Deadlines for Notification  | 11   |
|         | B. Notice of Intent Contents   | 12   |
|         | C. Notice of Intent Submittal  |      |
|         | D. Fees  | 13   |
|         | E. Renotification  | 14   |
| VIOLA   | III. SPECIAL CONDITIONS, MANAGEMENT PRACTICES, ATIONS AND OTHER LIMITATIONS  |      |
|         | A. Prohibition on Non-Stormwater Discharges                                  | 14   |
|         | B. Releases in Excess of Reportable Quantities                               |      |
|         | C. Discharges into, or within One Mile Upstream of and within the Same Water |      |
|         | Any Portion of a Biota Impaired Stream Segment                               |      |
|         | D. Management Practices and Permit Violations                                | 17   |
| Part IV | V. EROSION, SEDIMENTATION AND POLLUTION CONTROL PLAN                         |      |
|         | A. Deadlines for Plan Preparation and Compliance                             |      |
|         | B. Signature and Plan Review   |      |
|         | C. Keeping Plans Current   | 26   |
|         | D. Contents of Plan  | 26   |
|         | 1. Checklist   | 26   |
|         | 2. Site Description  | 27   |
|         | 3. Controls  |      |
|         | 4. Inspections   | 31   |

| 5. Maintenance   | 33 |
|--|----|
| 6. Sampling Requirements                               |    |
| 7. Non-stormwater Discharges                           |    |
| E. Reporting   | 37 |
| F. Retention of Records                                | 38 |
| Part V. STANDARD PERMIT CONDITIONS                     |    |
| A. Duty to Comply                                      | 38 |
| B. Continuation of the Expired General Permit          | 39 |
| C. Need to Halt or Reduce Activity Not a Defense       |    |
| D. Duty to Mitigate                                    |    |
| E. Duty to Provide Information                         | 39 |
| F. Other Information                                   | 39 |
| G. Signatory Requirements                              | 39 |
| H. Oil and Hazardous Substance Liability               | 41 |
| I. Property Rights                                     | 41 |
| J. Severability  | 41 |
| K. Other Applicable Environmental Regulations and Laws | 41 |
| L. Proper Operation and Maintenance                    |    |
| M. Inspection and Entry                                |    |
| N. Permit Actions                                      | 42 |
| Part VI. TERMINATION OF COVERAGE                       |    |
| A. Notice of Termination Eligibility                   | 42 |
| B. Notice of Termination Contents                      | 43 |
| C. Notice of Termination Submittal                     | 43 |
| APPENDIX A. EPD District Offices                       | 44 |
| APPENDIX B. Nephelometric Turbidity Unit (NTU) Table   | 46 |

#### Part I. COVERAGE UNDER THIS PERMIT

#### A. Permit Area.

This permit regulates point source discharges of stormwater to the waters of the State of Georgia from construction activities, as defined in this permit.

- **B. Definitions.** All terms used in this permit shall be interpreted in accordance with the definitions as set forth in the Georgia Water Quality Control Act (Act) and the Georgia Rules and Regulations for Water Quality Control Chapter 391-3-6 (Rules), unless otherwise defined in this permit:
- 1. "Best Management Practices" (BMPs) means schedules of activities, prohibitions of practices, maintenance procedures, and other management practices to prevent and minimize erosion and resultant sedimentation, which are consistent with, and no less stringent than, those practices contained in the "Manual for Erosion and Sediment Control in Georgia" (Manual) published by the Georgia Soil and Water Conservation Commission as of January 1 of the year in which the land-disturbing activity was permitted to prevent or reduce the pollution of waters of Georgia. BMPs also include treatment requirements, operating procedures, and practices to control site runoff, spillage or leaks, sludge or waste disposal, or drainage from raw material storage.
- 2. "Buffer" means the area of land immediately adjacent to the banks of State waters in its natural state of vegetation, which facilitates the protection of water quality and aquatic habitat.
- 3. "Certified Personnel" means a person who has successfully completed the appropriate certification course approved by the Georgia Soil and Water Conservation Commission.
- 4. "Commencement of Construction" means the initial disturbance of soils associated with clearing, grading, or excavating activities or other construction activities.
- 5. "Common Development" means a contiguous area where multiple, separate, and distinct construction activities will be taking place at different times on different schedules under one plan of development.
- 6. "Construction Activity" means the disturbance of soils associated with clearing, grading, excavating, filling of land, or other similar activities which may result in soil erosion. Construction activity does not include agricultural and silvicultural practices, but does include agricultural buildings.
- 7. "CPESC" means Certified Professional in Erosion and Sediment Control with current certification by EnviroCert International, Inc.
- 8. "Design Professional" means a professional licensed by the State of Georgia in the field of: engineering, architecture, landscape architecture, forestry, geology, or land surveying; or a person that is a Certified Professional in Erosion and Sediment Control (CPESC) with a current

certification by EnviroCert International, Inc. Design Professionals shall practice in a manner that complies with applicable Georgia law governing professional licensure.

- 9. "CWA" means Federal Clean Water Act (formerly referred to as the Federal Water Pollution Control Act or Federal Water Pollution Control Act Amendments of 1972).
- 10. "Director" means the Director of the Environmental Protection Division or an authorized representative.
- 11. "Division" means the Environmental Protection Division of the Department of Natural Resources.
- 12. "Erosion" means the process by which land surface is worn away by the action of wind, water, ice or gravity.
- 13. "Erosion, Sedimentation and Pollution Control Plan" or "Plan" means a plan for the control of soil erosion, sediment and pollution resulting from a construction activity.
- 14. "Filling" means the placement of any soil or solid material either organic or inorganic on a natural ground surface or an excavation.
- 15. "Final Stabilization" means that all soil disturbing activities at the site have been completed, and that for unpaved areas and areas not covered by permanent structures and areas located outside the waste disposal limits of a landfill cell that has been certified by EPD for waste disposal, 100% of the soil surface is uniformly covered in permanent vegetation with a density of 70% or greater, or landscaped according to the Plan (uniformly covered with landscaping materials in planned landscaped areas), or equivalent permanent stabilization measures as defined in the Manual (excluding a crop of annual vegetation and a seeding of target crop perennials appropriate for the region).
- 16. "General Contractor" means the operator of the stand alone construction or site.
- 17. "Impossible" means the monitoring location(s) are either physically or legally inaccessible, or access would cause danger to life or limb.
- 18. "Infeasible" means not technologically possible, or not economically practicable and achievable in light of best industry practices.
- 19. "Landfill" means an area of land or an excavation in which waste materials are placed for permanent disposal, and which is not a land application unit, surface impoundment, injection well or waste pile as defined by Georgia NPDES General Permit GAR050000, and which area of land or excavation must be certified by EPD before it can begin waste disposal operations.
- 20. "Landfill Cell(s)" means a defined area within a landfill where waste materials are permanently disposed and that must be certified by EPD for use before such cell(s) can begin

receiving waste materials after which those activities associated with waste receipt and disposal in the landfill cell(s) shall not be considered construction activity as defined by this permit.

- 21. "Local Issuing Authority" means the governing authority of any county or municipality which is certified pursuant to Official Code of Georgia Section 12-7-8(a).
- 22. "Mass Grading" means the movement of earth by mechanical means to alter the gross topographic features (elevations, slopes, etc.) to prepare a site for final grading and the construction of facilities (buildings, roads, parking, etc.).
- 23. "Nephelometric Turbidity Unit (NTU)" means a numerical unit of measure based upon photometric analytical techniques for measuring the light scattered by fine particles of a substance in suspension.
- 24. "NOI" means Notice of Intent to be covered by this permit (see Part II).
- 25. "Normal Business Hours" means Monday thru Friday, 8:00 AM to 5:00 PM, excluding any non-working Saturday, non-working Sunday and non-working Federal holiday.
- 26. "NOT" means Notice of Termination (see Part VI).
- 27. "Operator" means the entity that has the primary day-to-day operational control of those activities at the construction site necessary to ensure compliance with Erosion, Sedimentation and Pollution Control Plan requirements and permit conditions.
- 28. "Other Water Bodies" means ponds, lakes, marshes and swamps which are waters of the State.
- 29. "Outfall" means the location where stormwater, in a discernible, confined and discrete conveyance, leaves a facility or construction site or, if there is a receiving water on site, becomes a point source discharging into that receiving water.
- 30. "Owner" means the legal title holder to the real property on which is located the facility or site where construction activity takes place.
- 31. "Permittee" means any entity that has submitted a Notice of Intent and obtained permit coverage.
- 32. "Phase" or "Phased" means sub-parts or segments of construction sites where the sub-part or segment is constructed and stabilized prior to completing the entire construction site.
- 33. "Point Source" means any discernible, confined, and discrete conveyance, including but not limited to, any pipe, ditch, channel, tunnel, conduit, well, discrete fissure or container from which pollutants are or may be discharged. This term also means sheet flow which is later

conveyed via a point source to waters of the State. This term does not include return flows from irrigated agriculture or agricultural stormwater runoff.

- 34. "Primary Permittee" means the Owner or the Operator or both of a tract of land for a construction site subject to this permit.
- 35. "Proper design" and "properly designed" means designed in accordance with the design requirements and specifications contained in the "Manual for Erosion and Sediment Control in Georgia" (Manual) published by the Georgia Soil and Water Conservation Commission (GSWCC) as of January 1 of the year in which the land-disturbing activity was permitted and amendments to the Manual as approved by the GSWCC up until the date of NOI submittal.
- 36. "Receiving Water(s)" means all perennial and intermittent waters of the State into which the runoff of stormwater from a construction activity will actually discharge, either directly or indirectly.
- 37. "Roadway Project(s)" means traveled ways including but not limited to roads, sidewalks, multi-use paths and trails, and airport runways and taxiways. This term also includes the accessory components to a roadway project that are necessary for the structural integrity of the roadway and the applicable safety requirements. These accessory components include but are not limited to slopes, shoulders, stormwater drainage ditches and structures, guardrails, lighting, signage, cameras and fences and exclude subsequent landscaping and beautification projects.
- 38. "Sediment" means solid material, both organic and inorganic, that is in suspension, is being transported, or has been moved from its site of origin by, wind, water, ice, or gravity as a product of erosion.
- 39. "Sedimentation" means the action or process of forming or depositing sediment.
- 40. "Sheet flow" means runoff which flows over the ground surface as a thin, even layer, not concentrated in a channel.
- 41. "Site" or "Construction Site" means a facility of any type on which construction activities are occurring or are to occur which may result in the discharge of pollutants from a point source into the waters of the State.
- 42. "Stand Alone Construction" or "Stand Alone Construction Project" means construction activities that are not part of a common development where the primary permittee chooses not to use secondary permittees.
- 43. "Stormwater" means stormwater runoff, snow melt runoff, and surface runoff and drainage.
- 44. "Structural Erosion and Sediment Control Practices" means measures for the stabilization of erosive or sediment producing areas by utilizing the mechanical properties of matter for the

purpose of either changing the surface of the land or storing, regulating or disposing of runoff to prevent excessive sediment loss.

- 45. "Sub-contractor" means an entity employed or retained by the permittee to conduct any type of construction activity (as defined in this permit) at a stand alone construction site. Sub-contractors must complete the appropriate certification course approved by the Georgia Soil and Water Conservation Commission in accordance with the provisions of O.C.G.A. 12-7-19. Sub-contractors are not permittees unless they meet the definition of either a primary, secondary or tertiary permittee.
- 46. "Surface Water Drainage Area" means the hydrologic area starting from the lowest downstream point where the stormwater from the construction activity enters the receiving water(s) and following the receiving water(s) upstream to the highest elevation of land that divides the direction of water flow. This boundary will connect back with the stormwater entrance point. Boundary lines follow the middle of the highest ground elevation or halfway between contour lines of equal elevation.
- 47. "Trout Streams" means waters of the State classified as either primary trout waters or secondary trout waters, as designated in the Rules and Regulations for Water Quality Control, Chapter 391-3-6.
- 48. "Utility Company or Utility Contractor" means, for purposes of this Permit, an entity or sub-contractor that is responsible, either directly or indirectly, for the construction, installation, and maintenance of conduits, pipes, pipelines, cables, wires, trenches, vaults, manholes, and similar structures or devices for the conveyance of natural gas (or other types of gas), liquid petroleum products, electricity, telecommunications (telephone, data, television, etc.), water, stormwater or sewage.
- 49. "USGS Topographic Map" means a current quadrangle, 7½ minute series map prepared by the United States Department of the Interior, Geological Survey.
- 50. "Vegetative Erosion and Sediment Control Practices" means measures for the stabilization of erosive or sediment producing areas by covering the soil with: (1) permanent seeding, sprigging or planting, producing long-term vegetative cover; (2) temporary seeding, producing short-term vegetative cover; or (3) sodding, covering areas with a turf of perennial sod forming grass.
- 51. "Waters Supporting Warm Water Fisheries" means all waters of the State that sustain, or have the potential to sustain, aquatic life but excluding trout streams.
- 52. "Waters of Georgia" or "Waters of the State" means any and all rivers, streams, creeks, branches, lakes, reservoirs, ponds, drainage systems, springs, wells, wetlands, and all other bodies of surface or subsurface water, natural or artificial, lying within or forming a part of the boundaries of the State which are not entirely confined and retained completely upon the property of a single individual, partnership, or corporation.

## C. Eligibility.

- **1. Construction Activities.** This permit authorizes, subject to the conditions of this permit:
  - a. all discharges of stormwater associated with stand alone construction projects that will result in land disturbance equal to or greater than one (1) acre occurring on or before, and continuing after, the effective date of this permit, (henceforth referred to as existing stormwater discharges from construction activities) except for discharges identified under Part I.C.3.;
  - b. all discharges of stormwater associated with stand alone construction projects that will result in land disturbance equal to or greater than one (1) acre occurring after the effective date of this permit, (henceforth referred to as stormwater discharges from construction activities); and
  - c. coverage under this permit is not required for discharges of stormwater associated with minor land disturbing activities (such as home gardens and individual home landscaping, repairs, maintenance work, fences and other related activities which result in minor soil erosion) conducted outside of the 25 foot buffer along the banks of all State waters requiring a buffer and outside of the 50 foot buffer along the banks of all State waters classified as 'trout streams' requiring a buffer on individual residential lots sold to homeowners where all planned construction activities on that lot have been completed and have undergone final stabilization.
- **2. Mixed Stormwater Discharges.** This permit may only authorize a stormwater discharge from a construction site or construction activities mixed with a stormwater discharge from an industrial source or activity other than construction where:
  - a. the industrial source or activity other than construction is located on the same site as the construction activity and is an integral part of the construction activity;
  - b. the stormwater discharges associated with industrial activity from the areas of the site where construction activities are occurring are in compliance with the terms of this permit; and
  - c. stormwater discharges associated with industrial activity from the areas of the site where industrial activity other than construction are occurring are covered by a different NPDES general permit or individual permit authorizing such discharges and the discharges are in compliance with a different NPDES permit.
- **3. Limitations on Coverage.** The following stormwater discharges from construction sites are not authorized by this permit:

- a. stormwater discharges associated with an industrial activity that originate from the site after construction activities have been completed and the site has undergone final stabilization;
- b. discharges that are mixed with sources of non-stormwater other than discharges which are identified in Part III.A.2. of this permit and which are in compliance with Part IV.D.7. (non-stormwater discharges) of this permit;
- c. stormwater discharges associated with industrial activity that are subject to an existing NPDES individual or general permit. Such discharges may be authorized under this permit after an existing permit expires provided the existing permit did not establish numeric limitations for such discharges; and
- d. stormwater discharges from construction sites that the Director (EPD) has determined to be or may reasonably be expected to be contributing to a violation of a water quality standard.
- **4. Compliance with Water Quality Standards.** No discharges authorized by this permit shall cause violations of Georgia's in-stream water quality standards as provided by the Rules and Regulations for Water Quality Control, Chapter 391-3-6-.03.

#### D. Authorization.

- 1. Any person desiring coverage under this permit must submit a Notice of Intent (NOI) to the EPD and the NOI must be received by the EPD in accordance with the requirements of Part II, using the electronic submittal service provided by the EPD, in order for stormwater discharges from construction sites to be authorized.
- 2. Unless notified by the Director to the contrary, a permittee who submits an NOI in accordance with the requirements of this permit is authorized to discharge stormwater from construction sites under the terms and conditions of this permit fourteen (14) days after the date that the NOI is submitted and confirmation of submittal is received. The Director may deny coverage under this permit and require submittal of an application for an individual NPDES permit or alternative general NPDES permit based on a review of the NOI or other information. Should the Director deny coverage under this permit, coverage under this permit is authorized until the date specified in the notice of denial by the Director.
- 3. Where a new permittee is to begin work on-site after an NOI for the facility/construction site has been submitted, that new permittee must submit a new NOI in accordance with Part II.
- **E. Continuing Obligations of Permittees.** Unless and until responsibility for a site covered under this permit is properly terminated or ownership changes, according to the terms of the permit, the current permittee remains responsible for compliance with all applicable terms of the permit and for any violations of said terms.

## Part II. NOTICE OF INTENT REQUIREMENTS

#### A. Deadlines for Notification.

- 1. Except as provided in Part II.A.2., II.A.3. and II.A.5., Owners or Operators or both who intend to obtain coverage under this general permit for stormwater discharges from a construction site (where construction activities begin after issuance of this permit), shall submit a Notice of Intent (NOI) in accordance with the requirements of this Part at least fourteen (14) days prior to the commencement of construction activities.
- 2. For sites where construction activities, subject to this permit, are occurring on the effective date of this permit, the Owner or Operator or both shall submit a re-issuance NOI for an existing construction site in accordance with the requirements of this part no later than ninety (90) days after the effective date of this permit. Failure to comply with this requirement shall constitute a violation of the Georgia Water Quality Control Act for each day until the Owner or Operator or both submit an initial NOI for a new construction site in accordance with Part II.A.1., comply with the special conditions in Part III., prepare and submit a new Erosion, Sedimentation and Pollution Control Plan in accordance with Part IV., and pay all applicable fees in accordance with Part II.D.
- 3. A discharger is not precluded from submitting an NOI in accordance with the requirements of this part after the dates provided in Parts II.A.1. or II.A.2. of this permit. In such instances, EPD may bring an enforcement action for failure to submit an NOI in a timely manner or for any unauthorized discharges of stormwater associated with construction activity that have occurred on or after the dates specified in Part II.A.1. and II.A.2.
- 4. Where an Owner or an Operator or both changes after an NOI has been filed, the subsequent Owner or Operator or both must submit a modification NOI in accordance with this Part by the earlier to occur of (a) seven (7) days before beginning work at the facility/construction site or (b) thirty (30) days from acquiring legal title to the facility/construction site. In the event a lender or other secured creditor acquires legal title to the facility/construction site, such party must submit a modification NOI in accordance with this Part by the earlier to occur of (a) seven (7) days before beginning work at the facility/construction site; or (b) thirty (30) days from acquiring legal title to the facility/construction site. Stabilization and BMP installation and/or maintenance measures of a disturbed site, by the subsequent Owner or Operator, may occur in advance of filing a new NOI, without violation of this permit. Failure to comply with this requirement shall constitute a violation of the Georgia Water Quality Control Act for each day until the Owner or Operator or both submit an initial NOI for a new construction site in accordance with Part II.A.1., comply with the special conditions in Part III., prepare and submit a new Erosion, Sedimentation and Pollution Control Plan in accordance with Part IV., and pay all applicable fees in accordance with Part II.D.
- 5. For sites where construction activities will result in land disturbance equal to or greater than one (1) acre that are required as a result of storm- or emergency-related repair work, the Owner or Operator or both shall notify the appropriate EPD District Office within three (3) days of

commencement of said construction activities. The Owner or Operator or both shall submit the NOI to the appropriate EPD district office as soon as possible after the storm- or emergency-related event but no later than fourteen (14) days after the commencement of construction activities and shall submit the Plan in accordance with Part IV.A.6.

#### **B.** Notice of Intent Contents.

- **1. Primary Permittee.** A single Notice of Intent for the primary permittee (i.e., one NOI signed by the Owner or the Operator or both) shall be signed in accordance with Part V.G.1. of this permit and shall include the following information:
  - a. The project construction site name, GPS location (decimal degrees) of construction exit, construction site location (e.g., street address), city (if applicable) and county of the construction site for which the notification is submitted. The construction site location information must be sufficient to accurately locate the construction site;
  - b. The Owner's legal name, address, telephone number and email address; and if available, the Operator's legal name, address, telephone number and email address; and if applicable, the Duly Authorized Representative's legal name and/or position name, telephone number and email address;
  - c. The name, telephone number and email address of the individual to whom the permittee has assigned the responsibility for the daily operational control (i.e., construction superintendent, etc.) of the construction site;
  - d. The name of the initial receiving water(s) or if unnamed the first named blue line stream indicated on the appropriate USGS Topographic map, and when the discharge is through a municipal separate storm sewer system (MS4), the name of the local government operating the municipal separate storm sewer system and the name of the receiving water(s) which receives the discharge from the MS4, and the permittee's determination of whether the receiving water(s) supports warm water fisheries or is a trout stream as indicated in the Rules and Regulations for Water Quality Control, Chapter 391-3-6;
  - e. The name of the receiving water(s) located within one (1) linear mile upstream of and within the same watershed as, any portion of an Impaired Stream Segment identified as "not supporting" its designated use(s) shown on Georgia's most current "305(b)/303(d) List Documents (Approved)" for the criteria violated/cause, "Bio F" (Impaired Fish Community) and/or "Bio M" (Impaired Macroinvertebrate Community), within Category 4a, 4b or 5, and the potential cause is either "NP" (nonpoint source) or "UR" (urban runoff);
  - f. An estimate of project start date and completion date, a schedule for the timing of the various construction activities, the number of acres of the site on which soil will be disturbed, and the surface water drainage area (if applicable). For projects that began on

or before the effective date of this permit, the start date must be the actual start date of construction;

g. The following certification shall be signed in accordance with Part V.G.1. of this permit:

"I certify that to the best of my knowledge and belief, that the Erosion, Sedimentation and Pollution Control Plan (Plan) was prepared by a design professional, as defined by this permit, that has completed the appropriate certification course approved by the Georgia Soil and Water Conservation Commission in accordance with the provisions of O.C.G.A. 12-7-19 and that I will adhere to the Plan and comply with all requirements of this permit."

h. The type of construction activity category (from those listed on the NOI) conducted at the site;

- i. The location of the receiving water(s) or outfall(s) or a combination of receiving water(s) and outfall(s) to be sampled on a map or drawing of appropriate scale. When it is determined by the primary permittee that some or all of the outfall(s) will be sampled, the applicable nephelometric turbidity unit (NTU) selected from Appendix B (i.e., based upon the size of the construction site and the surface water drainage area) must be shown for each outfall to be sampled.
- j. NOIs may be submitted for separate phases of projects with a total planned disturbance greater than 5.0 acres, provided that each phase shall not be less than 1.0 acre. Phased NOIs shall include all documentation required by this permit for each phase, including fees; and
- k. Any other information specified on the NOI in effect at the time of submittal.
- **C. Notice of Intent Submittal.** NOIs are to be submitted to EPD using the electronic submittal service provided by EPD and a copy to the Local Issuing Authority in jurisdictions authorized to issue a Land Disturbance Activity permit for the permittee's construction site pursuant to O.C.G.A. 12-7-1, et seq. The permittee shall retain a copy of the proof of submittal at the construction site or the proof of submittal shall be readily available at a designated alternative location from commencement of construction until such time as a Notice of Termination (NOT) is submitted in accordance with Part VI.
- **D. Fees.** Any applicable fees shall be submitted by the **Primary Permittee** in accordance with Rules and Regulations for Water Quality Control (Rules) promulgated by the Board of Natural Resources. By submitting an NOI for coverage under this permit the primary permittee agrees to pay any fees required, now or in the future, by such Rules authorized under O.C.G.A. Section 12-5-23(a)(5)(A), which allows the Board of Natural Resources to establish a fee system. Fees may be assessed on land disturbing activity proposed to occur on or after the effective date of this permit and shall be paid in accordance with such Rules.

**E. Renotification.** Upon issuance of a new or different general permit for some or all of the stormwater discharges covered by this permit, the permittee is required to notify the EPD of their intent to be covered by the new or different general permit. The permittee must submit a renewal Notice of Intent in accordance with the notification requirements of the new or different general permit.

## PART III. SPECIAL CONDITIONS, MANAGEMENT PRACTICES, PERMIT VIOLATIONS AND OTHER LIMITATIONS

## A. Prohibition on Non-Stormwater Discharges.

- 1. Except as provided in Part I.C.2. and III.A.2., all discharges covered by this permit shall be composed entirely of stormwater.
- 2. The following non-stormwater discharges may be authorized by this permit provided the non-stormwater component of the discharge is explicitly listed in the Erosion, Sedimentation and Pollution Control Plan and is in compliance with Part IV.D.7.; discharges from fire fighting activities; fire hydrant flushing; potable water sources including water line flushing; irrigation drainage; air conditioning condensate; springs; uncontaminated ground water; and foundation or footing drains where flows are not contaminated with process materials or pollutants.
- 3. This permit does not authorize the discharge of soaps or solvents used in vehicle and equipment washing.
- 4. This permit does not authorize the discharge of wastewater from washout and cleanout of stucco, paint, form release oils, curing compounds and other construction materials.

#### B. Releases in Excess of Reportable Quantities.

- 1. The discharge of hazardous substances or oil in the stormwater discharge(s) from a site shall be prevented. This permit does not relieve the permittee of the reporting requirements of Georgia's Oil or Hazardous Material Spills or Releases Act (O.C.G.A. §§12-14-2, et seq.), 40 CFR Part 117 and 40 CFR Part 302. Where a release containing a hazardous substance in an amount equal to or in excess of a reporting quantity established under either Georgia's Oil or Hazardous Material Spills or Releases Act (O.C.G.A. §§12-14-2, et seq.), 40 CFR 117 or 40 CFR 302 occurs during a 24 hour period, the permittee is required to notify EPD at (404) 656-4863 or (800) 241-4113 and the National Response Center (NRC) at (800) 424-8802 in accordance with the requirements of Georgia's Oil or Hazardous Material Spills or Releases Act (O.C.G.A. §§12-14-2, et seq.), 40 CFR 117 and 40 CFR 302 as soon as he/she has knowledge of the discharge.
- 2. This permit does not authorize the discharge of hazardous substances or oil resulting from an on-site spill.

# C. Discharges into, or within One Mile Upstream of and within the Same Watershed as, Any Portion of a Biota Impaired Stream Segment.

Any permittee who intends to obtain coverage under this permit for stormwater discharges associated with construction activity into an Impaired Stream Segment, or within one (1) linear mile upstream of and within the same watershed as, any portion of an Impaired Stream Segment identified as "not supporting" its designated use(s), as shown on Georgia's most current "305(b)/303(d) List Documents (Approved)" at the time of NOI submittal, must satisfy the requirements of Part III.C. of this permit if the Impaired Stream Segment has been listed for criteria violated/cause, "Bio F" (Impaired Fish Community) and/or "Bio M" (Impaired Macroinvertebrate Community), within Category 4a, 4b or 5, and the potential cause is either "NP" (nonpoint source) or "UR" (urban runoff). Those discharges that are located within one (1) linear mile of an Impaired Stream Segment, but are not located within the watershed of any portion of that stream segment, are excluded from this requirement. Georgia's "305(b)/303(d) List Documents (Approved)" can be viewed on the EPD website.

- 1. If a Total Maximum Daily Load (TMDL) Implementation Plan for sediment has been finalized at least six (6) months prior to the permittee's submittal of the NOI, the Erosion, Sedimentation and Pollution Control Plan (Plan) must address any site-specific conditions or requirements included in the TMDL Implementation Plan that are applicable to the permittee's discharge(s) to the Impaired Stream Segment within the timeframe specified in the TMDL Implementation Plan establishes a specific numeric wasteload allocation that applies to a permittee's discharge(s) to the Impaired Stream Segment, then the permittee must incorporate that allocation into the Erosion, Sedimentation and Pollution Control Plan and implement all necessary measures to meet that allocation. A list of TMDL Implementation Plans can be viewed on the EPD website.
- 2. In order to ensure that the permittee's discharge(s) do not cause or contribute to a violation of State water quality standards, the Plan must include at least four (4) of the following best management practices (BMPs) for those areas of the site which discharge into or within one (1) linear mile upstream and within the same watershed as the Impaired Stream Segment:
  - a. During all construction activities as defined in this permit, double the width of the 25 foot undisturbed vegetated buffer along all State waters requiring a buffer and the 50 foot undisturbed vegetated buffer along all State waters classified as "trout streams" requiring a buffer. During construction activities, EPD will not grant variances to any such buffers that are increased in width pursuant to this section.
  - b. Increase all temporary sediment basins and retrofitted stormwater management basins to provide sediment storage of at least 3600 cubic feet (134 cubic yards) per acre drained.
  - c. Use baffles in all temporary sediment basins and retrofitted stormwater management basins to at least double the conventional flow path length to the outlet structure.

- d. A large sign (minimum 4 feet x 8 feet) must be posted on site by the actual start date of construction. The sign must be visible from a public roadway. The sign must identify the following: (1) the construction site, (2) the permittee(s), (3) the contact person(s) along with their telephone number(s), and (4) the permittee-hosted website where the Plan can be viewed. The permittee-hosted website where the Plan can be viewed must be provided on the submitted NOI. The sign must remain on site and the Plan must be available on the provided website until a NOT has been submitted.
- e. Use flocculants or coagulants and/or mulch to stabilize all areas left disturbed for more than seven (7) calendar days in accordance with Part III.D.1. of this permit.
- f. Conduct turbidity sampling after every rain event of 0.5 inch or greater within any 24 hour period, recognizing the exceptions specified in Part IV.D.6.d. of this permit.
- g. Comply with the applicable end-of-pipe turbidity effluent limit, without the "BMP defense" as provided for in O.C.G.A. 12-7-6(a)(1).
- h. Reduce the total planned site disturbance to less than 50% impervious surfaces (excluding any State-mandated buffer areas from such calculations). All calculations must be included on the Plan.
- i. Limit the amount of area disturbed at any one time to no greater than 25 acres or 50% of the total planned site, whichever is less. All calculations must be included on the Plan.
- j. Use "Dirt II" techniques available on the EPD website, to model and manage all construction stormwater runoff (including sheet flow). All calculations must be included on the Plan.
- k. Add appropriate organic soil amendments (e.g., compost) and conduct pre- and post-construction soil sampling to a depth of six (6) inches to document improved levels of soil carbon after final stabilization of the construction site.
- l. Use mulch filter berms, in addition to a silt fence, on the site perimeter wherever construction stormwater (including sheet flow) may be discharged. Mulch filter berms cannot be placed in waterways or areas of concentrated flow.
- m. Use appropriate erosion control slope stabilization instead of concrete in all construction stormwater ditches and storm drainages designed for a 25 year, 24 hour rainfall event.
- n. Use flocculants or coagulants under a passive dosing method (e.g., flocculant blocks) within all construction stormwater ditches and storm drainages that feed into temporary sediment basins and retrofitted management basins.

- o. Install sod for a minimum 20 foot width (in lieu of seeding) after final grade has been achieved, along the site perimeter wherever construction stormwater (including sheet flow) may be discharged.
- p. Conduct soil tests to identify and to implement site-specific fertilizer needs.
- q. Certified personnel shall conduct inspections at least twice every seven (7) calendar days and within 24 hours of the end of the storm that is 0.5 inches rainfall or greater in accordance with Part IV.D.4.a.(3).(a)–(c) of this permit.
- r. Apply the appropriate compost blankets (minimum depth 1.5 inches) to protect soil surfaces until vegetation is established during the final stabilization phase of the construction activity.
- s. Use alternative BMPs whose performance has been documented to be superior to conventional BMPs as certified by a Design Professional (unless disapproved by EPD or the Georgia Soil and Water Conservation Commission).
- t. Limit the total planned site disturbance to less than 15% impervious surfaces (excluding any State-mandated buffer areas from such calculations). All calculations must be included in the Plan.
- u. Conduct inspections during the intermediate grading and drainage BMP phase and during the final BMP phase of the project by the design professional who prepared the Plan in accordance with Part IV.A.5. of the permit.
- v. Install Post Construction BMPs (e.g., runoff reduction BMPs) which remove 80% TSS as outlined in the Georgia Stormwater Management Manual known as the Blue Book or an equivalent or more stringent design manual.

## D. Management Practices and Permit Violations.

- 1. Best management practices, as set forth in this permit, are required for all construction activities, and must be implemented in accordance with the design specifications contained in the "Manual for Erosion and Sediment Control in Georgia" (Manual) published by the Georgia Soil and Water Conservation Commission as of January 1 of the year in which the land-disturbing activity was permitted to prevent or reduce the pollution of waters of Georgia. Proper design, installation, and maintenance of best management practices shall constitute a complete defense to any action by the Director or to any other allegation of noncompliance with Part III.D.4. and Part III.D.5.
- 2. Except as required to install the initial sediment storage requirements and perimeter control BMPs as described in Part IV.D.3., the initial sediment storage requirements and perimeter control BMPs must be installed and implemented prior to conducting any other construction activities (e.g., clearing, grubbing and grading) within the construction site or when applicable,

within phased sub-parts or segments of the construction site. Failure to comply shall constitute a violation of this permit for each day on which construction activities occur. The design professional who prepared the Plan must inspect the initial sediment storage requirements and perimeter control BMPs in accordance with Part IV.A.5. within seven (7) days after installation.

- 3. Failure to properly design, install, or maintain best management practices shall constitute a violation of this permit for each day on which such failure occurs. BMP maintenance as a result of the permittee's routine inspections shall not be considered a violation for the purposes of this paragraph. If during the course of the permittees routine inspection BMP failures are observed which have resulted in sediment deposition into Waters of the State, the permittee shall correct the BMP failures and shall submit a summary of the violations to EPD in accordance with Part V.A.2. of this permit.
- 4. A discharge of stormwater runoff from disturbed areas where best management practices have not been properly designed, installed, and maintained shall constitute a separate violation for each day on which such discharge results in the turbidity of receiving water(s) being increased by more than ten (10) nephelometric turbidity units for waters classified as trout streams or more than twenty-five (25) nephelometric turbidity units for waters supporting warm water fisheries, regardless of a permittee's certification under Part II.B.1.i. This paragraph shall not apply to any land disturbance associated with the construction of single-family homes which are not part of a subdivision or planned common development unless five (5) acres or more will be disturbed.
- 5. When the permittee has elected to sample outfall(s), the discharge of stormwater runoff from disturbed areas where best management practices have not been properly designed, installed, and maintained shall constitute a separate violation for each day on which such condition results in the turbidity of the discharge exceeding the value selected from Appendix B applicable to the construction site. As set forth therein, the nephelometric turbidity unit (NTU) value shall be selected from Appendix B based upon the size of the construction site, the surface water drainage area and whether the receiving water(s) supports warm water fisheries or is a trout stream as indicated in the Rules and Regulations for Water Quality Control, Chapter 391-3-6.
- 6. Whenever a permittee finds that a BMP has failed or is deficient (beyond routine maintenance) and has resulted in sediment deposition into waters of the State, the permittee shall immediately take all reasonable steps to address the condition, including cleaning up any contaminated surfaces so the material will not discharge in subsequent storm events. The permittee shall submit a summary of the violations to EPD in accordance with Part V.A.2. of this permit and shall correct such BMP as follows:
  - a. When the repair does not require a new or replacement BMP or significant repair, the BMP failure or deficiency must be repaired within two (2) business days from the time of discovery;
  - b. When the repair requires a new or replacement BMP or significant repair, the installation of the new or modified BMP must be completed and the BMP must be operational by no later than seven (7) days from the time of discovery. If it is infeasible

to complete the installation or repair within seven (7) days, the permittee must document why it is infeasible to complete the installation or repair within the seven (7) day timeframe and document the schedule for installing or repairing the BMPs and making the BMPs operational as soon as feasible after the seven (7) day timeframe.

### Part IV. EROSION, SEDIMENTATION AND POLLUTION CONTROL PLAN

A site-specific Erosion, Sedimentation and Pollution Control Plan (Plan) shall be designed, installed and maintained for the entire construction activity covered by this permit. The Erosion, Sedimentation and Pollution Control Plan must be prepared by a design professional as defined by this permit. All persons involved in Plan preparation shall have completed the appropriate certification course, pursuant to O.C.G.A. 12-7-19(b), approved by the Georgia Soil and Water Conservation Commission. The design professional preparing the Plan must include and sign the following certification in the Plan:

"I certify that the permittee's Erosion, Sedimentation and Pollution Control Plan provides for an appropriate and comprehensive system of best management practices required by the Georgia Water Quality Control Act and the document "Manual for Erosion and Sediment Control in Georgia" (Manual) published by the Georgia Soil and Water Conservation Commission as of January 1 of the year in which the land-disturbing activity was permitted, provides for the sampling of the receiving water(s) or the sampling of the stormwater outfalls and that the designed system of best management practices and sampling methods is expected to meet the requirements contained in the General NPDES Permit No. GAR100001."

The Plan shall include any additional certifications regarding the design professional's site visit in accordance with the Rules for Erosion and Sedimentation Control promulgated by the Board of Natural Resources:

"I certify under penalty of law that this Plan was prepared after a site visit to the locations described herein by myself or my authorized agent, under my supervision."

The Plan shall include, as a minimum, best management practices, including sound conservation and engineering practices to prevent and minimize erosion and resultant sedimentation, which are consistent with, and no less stringent than, those practices contained in the "Manual for Erosion and Sediment Control in Georgia" (Manual) published by the Georgia Soil and Water Conservation Commission as of January 1 of the year in which the land-disturbing activity was permitted and O.C.G.A. 12-7-6, as well as the following:

(i). Except as provided in Part IV.(iii). below, no construction activities shall be conducted within a 25 foot buffer along the banks of all State waters, as measured horizontally from the point where vegetation has been wrested by normal stream flow or wave action, except where the Director has determined to allow a variance that is at least as protective of natural resources and the environment in accordance with the provisions of O.C.G.A. 12-7-6, or where a drainage structure or a roadway drainage structure must be constructed, provided that adequate erosion

control measures are incorporated in the project plans and specifications and are implemented, or along any ephemeral stream, or where bulkheads and seawalls must be constructed to prevent the erosion of the shoreline on Lake Oconee and Lake Sinclair. The buffer shall not apply to the following activities provided that adequate erosion control measures are incorporated into the project plans and specifications and are implemented:

- (1) public drinking water system reservoirs;
- (2) stream crossings for water lines and sewer lines, provided that the stream crossings occur at an angle, as measured from the point of crossing, within 25 degrees of perpendicular to the stream and cause a width of disturbance of not more than 50 feet within the buffer, and native riparian vegetation is re-established in any bare or disturbed areas within the buffer;
- (3) stream crossings for any utility lines of any electric membership corporation or municipal electrical system or any public utility under the regulatory jurisdiction of the Public Service Commission, any utility under the regulatory jurisdiction of the Federal Energy Regulatory Commission, any cable television system as defined in Code Section 36-18-1, or any agency or instrumentality of the United States engaged in the generation, transmission or distribution of power, provided that: (a) the stream crossings occur at an angle, as measured from the point of crossing, within 25 degrees of perpendicular to the stream and cause a width of disturbance of not more than 50 feet within the buffer, (b) native riparian vegetation is re-established in any bare or disturbed areas within the buffer and (c) the entity is not a secondary permittee for a project located within a common development or sale under this permit;
- (4) buffer crossing for fences, provided that the crossings occur at an angle, as measured from the point of crossing, within 25 degrees of perpendicular to the stream and cause a width of disturbance of not more than 50 feet within the buffer, and native riparian vegetation is re-established in any bare or disturbed areas within the buffer;
- (5) stream crossings for aerial utility lines, provided that: (a) the new utility line right-of-way width does not exceed 100 linear feet, (b) utility lines are routed and constructed so as to minimize the number of stream crossings and disturbances to the buffer, (c) only trees and tree debris are removed from within the buffer resulting in only minor soil erosion (i.e., disturbance to underlying vegetation is minimized), and (d) native riparian vegetation is re-established in any bare or disturbed areas within the buffer. The Plan shall include a description of the stream crossings with details of the buffer disturbance including area and length of buffer disturbance, estimated length of time of buffer disturbance, and justification;
- (6) right-of-way posts, guy-wires, anchors, survey markers and the replacement or maintenance of existing utility structures within the current right-of-way undertaken or financed in whole or in part by the Department of Transportation, the Georgia Highway Authority or the State Road and Tollway Authority or undertaken by any county or municipality, provided that: (a) the area of land disturbance does not exceed 100 square feet per structure, (b) the area of buffer vegetation to be cut (not grubbed) does not exceed 1,000 square feet per structure, (c) native riparian vegetation is re-established in any bare or disturbed areas within the buffer and (d) the entity is not a secondary permittee for a project located within a common development or sale under this permit;

- (7) right-of-way posts, guy-wires, anchors, survey markers and the replacement or maintenance of existing utility structures within the current right-of-way by any electric membership corporation or municipal electrical system or any public utility under the regulatory jurisdiction of the Public Service Commission, any utility under the regulatory jurisdiction of the Federal Energy Regulatory Commission, any cable television system as defined in Code Section 36-18-1, or any agency or instrumentality of the United States engaged in the generation, transmission or distribution of power, provided that: (a) the area of land disturbance does not exceed 100 square feet per structure, (b) the area of buffer vegetation to be cut (not grubbed) does not exceed 1,000 square feet per structure, (c) native riparian vegetation is re-established in any bare or disturbed areas within the buffer and (d) the entity is not a secondary permittee for a project located within a common development or sale under this permit; and
- (8) maintenance (excluding dredging), repair and/or upgrade of Soil and Water Conservation District watershed dams when under the technical supervision of the USDA Natural Resources Conservation Service.
- (ii). No construction activities shall be conducted within a 50 foot buffer, as measured horizontally from the point where vegetation has been wrested by normal stream flow or wave action, along the banks of any State waters classified as "trout streams" except when approval is granted by the Director for alternate buffer requirements in accordance with the provisions of O.C.G.A. 12-7-6, or where a roadway drainage structure must be constructed; provided, however, that small springs and streams classified as "trout streams" which discharge an average annual flow of 25 gallons per minute or less shall have a 25 foot buffer or they may be piped, at the discretion of the permittee, pursuant to the terms of a rule providing for a general variance promulgated by the Board of Natural Resources including notification of such to EPD and the Local Issuing Authority of the location and extent of the piping and prescribed methodology for minimizing the impact of such piping and for measuring the volume of water discharged by the stream. Any such pipe must stop short of the downstream permittee's property, and the permittee must comply with the buffer requirement for any adjacent trout streams. The buffer shall not apply to the following activities provided that adequate erosion control measures are incorporated into the project plans and specifications and are implemented:
  - (1) public drinking water system reservoirs;
  - (2) stream crossings for water lines and sewer lines, provided that the stream crossings occur at an angle, as measured from the point of crossing, within 25 degrees of perpendicular to the stream and cause a width of disturbance of not more than 50 feet within the buffer, and native riparian vegetation is re-established in any bare or disturbed areas within the buffer;
  - (3) stream crossings for any utility lines of any electric membership corporation or municipal electrical system or any public utility under the regulatory jurisdiction of the Public Service Commission, any utility under the regulatory jurisdiction of the Federal Energy Regulatory Commission, any cable television system as defined in Code Section 36-18-1, or any agency or instrumentality of the United States engaged in the generation, transmission or distribution of power, provided that: (a) the stream crossings occur at an angle, as measured from the point of crossing, within 25 degrees of perpendicular to the

- stream and cause a width of disturbance of not more than 50 feet within the buffer, (b) native riparian vegetation is re-established in any bare or disturbed areas within the buffer and (c) the entity is not a secondary permittee for a project located within a common development or sale under this permit;
- (4) buffer crossing for fences, provided that the crossings occur at an angle, as measured from the point of crossing, within 25 degrees of perpendicular to the stream and cause a width of disturbance of not more than 50 feet within the buffer, and native riparian vegetation is re-established in any bare or disturbed areas within the buffer;
- (5) stream crossings for aerial utility lines, provided that: (a) the new utility line right-of-way width does not exceed 100 linear feet, (b) utility lines are routed and constructed so as to minimize the number of stream crossings and disturbances to the buffer, (c) only trees and tree debris are removed from within the buffer resulting in only minor soil erosion (i.e., disturbance to underlying vegetation is minimized), and (d) native riparian vegetation is re-established in any bare or disturbed areas within the buffer. The Plan shall include a description of the stream crossings with details of the buffer disturbance including area and length of buffer disturbance, estimated length of time of buffer disturbance, and justification;
- (6) right-of-way posts, guy-wires, anchors, survey markers and the replacement or maintenance of existing utility structures within the current right-of-way undertaken or financed in whole or in part by the Department of Transportation, the Georgia Highway Authority or the State Road and Tollway Authority or undertaken by any county or municipality, provided that: (a) the area of land disturbance does not exceed 100 square feet per structure, (b) the area of buffer vegetation to be cut (not grubbed) does not exceed 1,000 square feet per structure, (c) native riparian vegetation is re-established in any bare or disturbed areas within the buffer and (d) the entity is not a secondary permittee for a project located within a common development or sale under this permit;
- (7) right-of-way posts, guy-wires, anchors, survey markers and the replacement or maintenance of existing utility structures within the current right-of-way undertaken by any electric membership corporation or municipal electrical system or any public utility under the, provided that: (a) the area of land disturbance does not exceed 100 square feet per structure, (b) the area of buffer vegetation to be cut (not grubbed) does not exceed 1,000 square feet per structure, (c) native riparian vegetation is re-established in any bare or disturbed areas within the buffer and (d) the entity is not a secondary permittee for a project located within a common development or sale under this permit; and
- (8) maintenance (excluding dredging), repair and/or upgrade of Soil and Water Conservation District watershed dams when under the technical supervision of the USDA Natural Resources Conservation Service.
- (iii). Except as provided in Part IV(iv) below, no construction activities shall be conducted within a 25 foot buffer along coastal marshlands, as measured horizontally from the coastal marshland-upland interface, as determined in accordance with Part 4 of Article 4 of Chapter 5 of Title 12, the Coastal Marshlands Protection Act of 1970, and the rules and regulations promulgated thereunder, except where the Director determines to allow a variance that is at least as protective of natural resources and the environment in accordance with the provisions of O.C.G.A. 12-7-6, or where otherwise allowed by the Director pursuant to Code Section 12-2-8,

or where an alteration within the buffer area has been authorized pursuant to Code Section 12-5-286, or for maintenance of any currently serviceable structure, landscaping, or hardscaping, including bridges, roads, parking lots, golf courses, golf cart paths, retaining walls, bulkheads, and patios, provided that adequate erosion control measures are incorporated into the project plans and specifications and such measures are fully implemented, or where a drainage structure or roadway drainage structure is constructed or maintained, provided that adequate erosion control measures are incorporated into the project plans and specifications and such measures are fully implemented, or on the landward side of any currently serviceable shoreline stabilization structure, or for the maintenance of any manmade stormwater detention basin, golf course pond, or impoundment that is located entirely within the property of a single individual, partnership, or corporation, provided that adequate erosion control measures are incorporated into the project plans and specifications and such measures are fully implemented. The buffer shall not apply to the following activities provided that adequate erosion control measures are incorporated into the project plans and specifications and such measures are fully implemented:

- (1) Public drinking water system reservoirs;
- (2) Crossings for utility lines that cause a width of disturbance of not more than 50 feet within the buffer:
- (3) Any land-disturbing activity conducted pursuant to and in compliance with a valid and effective land-disturbing permit issued subsequent to April 22, 2014, and prior to December 31, 2015;
- (4) Any lot for which the preliminary plat has been approved prior to December 31, 2015 if roadways, bridges, or water and sewer lines have been extended to such lot prior to the effective date of this Act and if the requirement to maintain a 25 foot buffer would consume at least 18 percent of the high ground of the platted lot otherwise available for development;
- (5) Buffer crossings for fences, provided that the crossings occur at an angle, as measured from the point of crossing, within 25 degrees of perpendicular to the Jurisdictional Line and cause a width of disturbance of not more than 50 feet within the buffer, and vegetation is re-established in any bare or disturbed areas within the buffer;
- (6) Crossings for aerial utility lines, provided that: (a) the new utility line right-of-way width does not exceed 100 linear feet, (b) utility lines are routed and constructed so as to minimize the number of crossings and disturbances to the buffer, (c) only trees and tree debris are removed from within the buffer resulting in only minor soil erosion (i.e., disturbance to underlying vegetation is minimized), and (d) vegetation is re-established in any bare or disturbed areas within the buffer. The Plan shall include a description of the crossings with details of the buffer disturbance including area and length of buffer disturbance, estimated length of time of buffer disturbance, and justification;
- (7) Right-of-way posts, guy wires, anchors, survey markers and the replacement or maintenance of existing utility structures within the current right-of-way undertaken or financed in whole or in part by the Department of Transportation, the Georgia Highway Authority or the State Road and Tollway Authority or undertaken by any county or municipality, provided that: (a) the area of land disturbance does not exceed 100 square feet per structure, (b) the area of buffer vegetation to be cut (not grubbed) does not exceed 1,000 square feet per structure, (c) vegetation is re-established in any bare or

- disturbed areas within the buffer and (d) the entity is not a secondary permittee for a project located within a common development or sale under this permit;
- (8) Right-of-way posts, guy wires, anchors, survey markers and the replacement or maintenance of existing utility structures within the current right-of-way by any electric membership corporation or municipal electrical system or any public utility under the regulator jurisdiction of the Public Service Commission, any utility under the regulatory jurisdiction of the Federal Energy Regulatory Commission, any cable television system as defined in Code Section 36-18-1, or any agency or instrumentality of the United States engaged in the generation, transmission or distribution of power, provided that (a) the area of land disturbance does not exceed 100 square feet per structure, (b) the area of buffer vegetation to be cut (not grubbed) does not exceed 1,000 square feet per structure, (c) vegetation is re-established in any bare or disturbed areas within the buffer and (d) the entity is not a secondary permittee for a project located within a common development or sale under this permit; and
- (9) maintenance (excluding dredging), repair and/or upgrade of Soil and Water Conservation District watershed dams when under the technical supervision of the USDA Natural Resources Conservation Service.
- (iv). Except as provided above, for buffers required pursuant to Part IV.(i). and (ii) and (iii), no construction activities shall be conducted within a buffer and a buffer shall remain in its natural, undisturbed, state of vegetation until all land-disturbing activities on the construction site are completed. During coverage under this permit, a buffer cannot be thinned or trimmed of vegetation and a protective vegetative cover must remain to protect water quality and aquatic habitat and a natural canopy must be left in sufficient quantity to keep shade on the stream bed or marsh.

The Erosion, Sedimentation and Pollution Control Plan shall identify all potential sources of pollution which may reasonably be expected to affect the quality of stormwater discharges from the construction site. In addition, the Plan shall describe and the applicable permittee shall ensure the implementation of practices which will be used to reduce the pollutants in stormwater discharges associated with construction activity at the site and to assure compliance with the terms and conditions of this permit. The applicable permittee must implement and maintain the provisions of the Plan required under this part as a condition of this permit.

Except as provided in Part IV.A.2., a single Erosion, Sedimentation and Pollution Control Plan must be prepared by the primary permittee for the stand alone construction project.

#### A. Deadlines for Plan Preparation and Compliance.

1. Except as provided in Part IV.A.2. and Part IV.A.6., the Erosion, Sedimentation and Pollution Control Plan shall be completed prior to submitting the NOI and prior to conducting any construction activity by any permittee.

- 2. For construction activities that began on or before the effective date of this permit and were subject to the regulations under the previous permit, the permittee(s) shall continue to operate under the existing Plan.
- 3. For construction activities that begin after the effective date of this permit, the primary permittee shall be required to prepare the Plan for that phase of the stand alone development that corresponds with the NOI being submitted and the primary permittee(s) shall implement the Plan on or before the day construction activities begin.

#### 4. Additional Plan Submittals.

- a. For all projects identified under Part I.C.1.b., which begin after the effective date of this permit, in a jurisdiction where there is no certified Local Issuing Authority regulating that project, a single copy of the Plan must be submitted to the EPD Watershed Protection Branch and a second copy of the Plan must be submitted to the appropriate EPD District Office prior to or concurrent with the NOI submittal. The second copy of the Plan must be submitted electronically as a Portable Document Format (PDF) file through the electronic submittal method provided by EPD, or by return receipt certified mail or similar service as a PDF on CD-ROM or other storage device to the appropriate EPD District Office. The permittee shall retain a copy of the proof of the submittal at the construction site or the proof of submittal shall be readily available at a designated alternative location from commencement of construction until such a time as a Notice of Termination (NOT) is submitted in accordance with Part VI. The EPD Watershed Protection Branch will review Plans for deficiencies using the applicable Erosion, Sedimentation and Pollution Control Plan Checklist established by the Georgia Soil and Water Conservation Commission as of January 1 of the year in which the land-disturbing activity was permitted.
- b. For all projects where the construction activity as indicated on the existing NOI has changed, the amended Plans must be submitted in accordance with Part IV.A.4.a. In addition, the permittee must submit a modification NOI in accordance with Part II.
- 5. For stand alone projects that begin construction activity after the effective date of this permit, the primary permittee must retain the design professional who prepared the Erosion, Sedimentation and Pollution Control Plan, or an alternative design professional approved by EPD in writing, to inspect the installation of the initial sediment storage requirements and perimeter control BMPs which the design professional designed within seven (7) days after installation. The design professional shall determine if these BMPs have been installed and are being maintained as designed. The design professional shall report the results of the inspection to the primary permittee within seven (7) days and the permittee must correct all deficiencies within two (2) business days of receipt of the inspection report from the design professional unless weather related site conditions are such that additional time is required.
- 6. For storm- or emergency-related repair work, the permittee shall implement appropriate BMPs and certified personnel (provided by the primary permittee) shall inspect at least once every

seven (7) calendar days and within 24 hours of the end of a storm that is 0.5 inches rainfall or greater. If the storm- or emergency-related repair work will not be completed within sixty (60) days of commencement of construction activity, a single copy of the Plan shall be submitted to EPD and the permittee shall comply with all requirements of this permit on the sixty-first (61st) day.

## B. Signature and Plan Review.

- 1. The Erosion, Sedimentation and Pollution Control Plan shall be signed in accordance with Part IV., and be retained on the site (or, if not possible, at a readily accessible location) which generates the stormwater discharge in accordance with Part IV.F. of this permit.
- 2. The primary permittee shall make Plans available upon request to the EPD; to designated officials of the local government reviewing soil Erosion, Sedimentation and Pollution Control Plans, grading plans, or stormwater management plans; or in the case of a stormwater discharge associated with construction activity which discharges through a municipal separate storm sewer system with an NPDES permit, to the local government operating the municipal separate storm sewer system.
- 3. EPD may notify the primary permittee at any time that the Plan does not meet one or more of the minimum requirements of this Part. Within seven (7) days of such notification (or as otherwise provided by EPD), the primary permittee shall make the required changes to the Plan and shall submit to EPD either the amended Plan or a written certification that the requested changes have been made.
- **C. Keeping Plans Current.** The primary permittee(s) shall amend their Plan whenever there is a change in design, construction, operation, or maintenance, which has a significant effect on BMPs with a hydraulic component (i.e., those BMPs where the design is based upon rainfall intensity, duration and return frequency of storms) or if the Plan proves to be ineffective in eliminating or significantly minimizing pollutants from sources identified under Part IV.D.3. Amendments to the Plan must be certified by a design professional as provided in this permit.
- **D.** Contents of Plan. The Erosion, Sedimentation and Pollution Control Plan shall include, as a minimum, best management practices, including sound conservation and engineering practices to prevent and minimize erosion and resultant sedimentation, which are consistent with, and no less stringent than, those practices contained in the "Manual for Erosion and Sediment Control in Georgia" (Manual) published by the Georgia Soil and Water Conservation Commission as of January 1 of the year in which the land-disturbing activity was permitted, as well as the following:
- **1. Checklist.** Each plan shall include a completed Erosion, Sedimentation and Pollution Control Plan Checklist established by the Georgia Soil and Water Conservation Commission (GSWCC) as of January 1 of the year in which the land-disturbing activity was permitted and amendments to the applicable Checklist as approved by the GSWCC up until the date of the NOI submittal. The applicable checklists are available on the GSWCC website.

- **2. Site description.** Each site-specific Plan shall provide a description of pollutant sources and other information as indicated:
  - a. A description of the nature of the construction activity;
  - b. A detailed description and chart or timeline of the intended sequence of major activities which disturb soils for major portions of the site (i.e., initial sediment storage requirements and perimeter BMPs, clearing and grubbing activities, excavation activities, grading activities, infrastructure activities, immediate and final stabilization activities);
  - c. Estimates of the total area of the site and the total area of the site that is expected to be disturbed by excavation, grading, or other activities;
  - d. An estimate of the runoff coefficient or peak discharge flow of the site prior to the construction activities and after construction activities are completed and existing data describing the soil or the quality of any discharge from the site;
  - e. A site-specific map indicating drainage patterns and approximate slopes anticipated after major grading activities, areas of soil disturbance, an outline of areas which are not to be disturbed, the location of major structural and nonstructural controls identified in the Plan, the location of areas where stabilization practices are expected to occur, surface waters (including wetlands), and locations where stormwater is discharged to a surface water; and
  - f. Identify the receiving water(s) and areal extent of wetland acreage at the site;
- 3. Controls. Each Plan shall include a description of appropriate controls and measures that will be implemented at the construction site including: (1) initial sediment storage requirements and perimeter control BMPs, (2) intermediate grading and drainage BMPs, and (3) final BMPs. For construction sites where there will be no mass grading and the initial sediment storage requirements and perimeter control BMPs, intermediate grading and drainage BMPs, and final BMPs are the same, the Plan may combine all of the BMPs into a single phase Plan. The Plan will include appropriate staging and access requirements for construction equipment. Plans submitted after the effective date of this permit shall limit the amount of disturbed area to no greater than 50 acres at any one time without prior written authorization from the appropriate EPD District Office according to the schedule in Appendix A of this permit. EPD will approve or disapprove such requests within 35 days of receipt. Failure of EPD to act within 35 days shall be considered an approval of such requests. If the EPD District Office approves a request to disturb 50 acres or more at any one time, the Plan must include at least four (4) of the best management practices listed in Part III.C.2. of this permit.

The Plan will clearly describe for each major activity identified in Part IV.D.2.b. appropriate control measures and the timing during the construction process that the measures will be implemented. The primary permittee is encouraged to utilize the document, Developing Your Stormwater Pollution Prevention Plan: A Guide for Construction Sites, EPA 833-R-060-04, May

2007, when preparing the Plan. The description and implementation of controls shall address the following minimum components:

#### a. Erosion and sediment controls.

- (1). Stabilization measures. A description of interim and permanent stabilization measures, including site-specific scheduling of the implementation of the measures. Site plans should ensure that existing vegetation is preserved and that disturbed portions of the site are stabilized. Stabilization measures may include: temporary seeding, permanent seeding, mulching, geotextiles, sod stabilization, vegetative buffer strips, protection of trees, preservation of mature vegetation, and other appropriate measures. A record of the dates when major grading activities occur, when construction activities temporarily or permanently cease on a portion of the site, and when stabilization measures are initiated shall be included in the Plan. Except as provided in paragraphs IV.D.3.(a).(1).(a). below, stabilization measures shall be initiated as soon as practicable in portions of the site where construction activities have temporarily or permanently ceased, but in no case more than 14 days after the construction activity in that portion of the site has temporarily or permanently ceased.
  - (a). Where the initiation of stabilization measures by the 14th day after construction activity temporarily or permanently cease is precluded by snow cover or other adverse weather conditions, stabilization measures shall be initiated as soon as practicable.
- (2). Structural practices. A description of structural practices to divert flows from exposed soils, store flows or otherwise limit runoff and the discharge of pollutants from exposed areas of the site to the degree attainable. Such practices may include silt fences, earth dikes, drainage swales, sediment traps, check dams, subsurface drains, pipe slope drains, level spreaders, storm drain inlet protection, rock outlet protection, reinforced soil retaining systems, gabions, and temporary or permanent sediment basins. Structural practices should be placed on upland soils to the degree attainable. The installation of these devices may be subject to Section 404 of the CWA.
- (3). Sediment basins. For common drainage locations a temporary (or permanent) sediment basin providing at least 1800 cubic feet (67 cubic yards) of storage per acre drained, or equivalent control measures, shall be provided until final stabilization of the site. The 1800 cubic feet (67 cubic yards) of storage area per acre drained does not apply to flows from off-site areas and flows from on-site areas that are either undisturbed or have undergone final stabilization where such flows are diverted around both the disturbed area and the sediment basin. For drainage locations where a temporary sediment basin providing at least 1800 cubic feet (67 cubic yards) of storage per acre drained, or equivalent controls is not attainable, sediment traps, silt fences, wood mulch berms or equivalent

sediment controls are required for all side slope and down slope boundaries of the construction area. When the sediment fills to a volume at most of 22 cubic yards per acre for each acre of drainage area, the sediment shall be removed to restore the original design volume. This sediment must be properly disposed. Sediment basins may not be feasible at some construction sites. Careful consideration must be used to determine when a sediment basin cannot be used and/or when 67 cubic yards of storage per acre drained is not attainable and a written justification explaining the decision(s) must be included in the Plan. Perennial and intermittent waters of the State shall not be used for temporary or permanent sediment detention.

When discharging from sediment basins and impoundments, permittees are required to utilize outlet structures that withdraw water from the surface, unless infeasible. If outlet structures that withdraw water from the surface are not feasible, a written justification explaining this decision must be included in the Plan. Outlet structures that withdraw water from the surface are temporary BMPs and must be removed prior to submitting a Notice of Termination. For construction activities where the NOI was submitted prior to January 1, 2014, this requirement of the permit is not applicable.

- (4). Alternative BMPs. The use of alternative BMPs whose performance has been documented to be equivalent or superior to conventional BMPs as certified by a Design Professional may be allowed (unless disapproved by EPD or the Georgia Soil and Water Conservation Commission).
- (5). High performance BMPs. The use of infiltration trenches, seep berms, sand filters, dry wells, flocculants or coagulants, etc. for minimizing point source discharges except for large rainfall events is encouraged.
- b. Stormwater management. A description of measures that will be installed during the construction process to control pollutants in stormwater discharges that will occur after construction operations have been completed. Structural measures should be placed on upland soils to the degree attainable. The installation of these devices may be subject to Section 404 of the CWA. This permit only addresses the installation of stormwater management measures, and not the ultimate operation and maintenance of such structures after the construction activities have been completed and the site has undergone final stabilization. Operators are only responsible for the installation and maintenance of stormwater management measures prior to final stabilization of the site, and are not responsible for maintenance after stormwater discharges associated with construction activity have been eliminated from the site.
  - (1). Such practices may include: stormwater detention structures (including wet ponds); stormwater retention structures; flow attenuation by use of open vegetated swales and natural depressions; infiltration of runoff on-site; and sequential systems (which combine several practices). The Plan shall include an explanation

of the technical basis used to select the practices to control pollution where flows exceed pre-development levels.

- (2). Velocity dissipation devices shall be placed at discharge locations and along the length of any outfall channel for the purpose of providing a non-erosive velocity flow from the structure to a water course so that the natural physical and biological characteristics and functions are maintained and protected (e.g., no significant changes in the hydrological regime of the receiving water(s)).
- (3). Installation and use of green infrastructure approaches and practices that mimic natural processes and direct stormwater where it can be infiltrated, evapotranspirated or re-used with significant utilization of soils and vegetation rather than traditional hardscape collection, conveyance and storage structures are encouraged to the maximum extent practicable. Green Infrastructure practices or approaches include permeable or porous paving, vegetated swales instead of curbs and gutters, green roofs, tree boxes, rain gardens, constructed wetlands, infiltration planters, vegetated median strips, protection and enhancement of riparian buffers and floodplains, and the overall reduction in site disturbance and impervious area. Design information on Green Infrastructure practices and other ways to manage stormwater can be found in the Georgia Stormwater Management Manual and Coastal Stormwater Supplement. Additional information on Green Infrastructure can be found at the USEPA website.

#### c. Other controls.

- (1). Waste disposal. Locate waste collection areas away from streets, gutters, watercourses and storm drains. Waste collection areas, such as dumpsters, are often best located near construction site entrances to minimize traffic on disturbed soils. The Plan should include secondary containment around liquid waste collection areas to further minimize the likelihood of contaminated discharges. Solid materials, including building materials, shall not be discharged to waters of the State, except as authorized by a Section 404 permit.
- (2). For building materials, building products, construction wastes, trash, landscape materials, fertilizers, pesticides, herbicides, detergents, sanitary waste and other materials present on the site, provide cover (e.g. plastic sheeting, temporary roofs) to minimize the exposure of these products to precipitation and to stormwater, or a similarly effective means designed to minimize the discharge of pollutants from these areas. Minimization of exposure is not required in cases where exposure to precipitation and to stormwater will not result in a discharge of pollutants, or where exposure of a specific material or product poses little risk to stormwater contamination (such as final products and materials intended for outdoor use).

- (3). Off-site vehicle tracking of dirt, soils, and sediments and the generation of dust shall be minimized or eliminated to the maximum extent practical. The Plan shall include the best management practice to be implemented at the site or construction activity.
- (4). Nothing in this permit relieves a permittee from any obligation to comply with all applicable State and local regulations of waste disposal, sanitary sewer, septic and petroleum storage systems.
- (5). The Plan shall include best management practices for the remediation of all petroleum spills and leaks as appropriate.
- (6). The Plan shall include best management practices for concrete washdown of tools, concrete mixer chutes, hoppers and the rear of vehicles. Washout of the drum at the construction site is prohibited. Additional information about best management practices for concrete washout is available at the USEPA website.
- (7). All permittees are required to minimize the discharge of pollutants from dewatering trenches and excavations. Discharges are prohibited unless managed by appropriate controls.

## 4. Inspections.

- a. Permittee requirements.
  - (1). Each day when any type of construction activity has taken place at a primary permittee's site, certified personnel provided by the primary permittee shall inspect: (a) all areas at the primary permittee's site where petroleum products are stored, used, or handled for spills and leaks from vehicles and equipment and (b) all locations at the primary permittee's site where vehicles enter or exit the site for evidence of off-site sediment tracking. These inspections must be conducted until a Notice of Termination is submitted.
  - (2). Measure and record rainfall within disturbed areas of the site that have not met final stabilization once every 24 hours except any non-working Saturday, non-working Sunday and non-working Federal holiday. The data collected for the purpose of compliance with this permit shall be representative of the monitored activity. Measurement of rainfall may be suspended if all areas of the site have undergone final stabilization or established a crop of annual vegetation and a seeding of target perennials appropriate for the region.
  - (3). Certified personnel (provided by the primary permittee) shall inspect the following at least once every seven (7) calendar days and within 24 hours of the end of a storm that is 0.5 inches rainfall or greater (unless such storm ends after 5:00 PM on any Friday or on any non-working Saturday, non-working Sunday or

any non-working Federal holiday in which case the inspection shall be completed by the end of the next business day and/or working day, whichever occurs first): (a) disturbed areas of the primary permittee's construction site; (b) areas used by the primary permittee for storage of materials that are exposed to precipitation; and (c) structural control measures. Erosion and sediment control measures identified in the Plan applicable to the primary permittee's site shall be observed to ensure that they are operating correctly. Where discharge locations or points are accessible, they shall be inspected to ascertain whether erosion control measures are effective in preventing significant impacts to receiving water(s). For areas of a site that have undergone final stabilization or established a crop of annual vegetation and a seeding of target perennials appropriate for the region, the permittee must comply with Part IV.D.4.a.(4). These inspections must be conducted until a Notice of Termination is submitted.

- (4). Certified personnel (provided by the primary permittee) shall inspect at least once per month during the term of this permit (i.e., until a Notice of Termination has been submitted) the areas of the site that have undergone final stabilization or established a crop of annual vegetation and a seeding of target perennials appropriate for the region. These areas shall be inspected for evidence of, or the potential for, pollutants entering the drainage system and the receiving water(s). Erosion and sediment control measures identified in the Plan shall be observed to ensure that they are operating correctly. Where discharge locations or points are accessible, they shall be inspected to ascertain whether erosion control measures are effective in preventing significant impacts to receiving water(s).
- (5). Based on the results of each inspection, the site description and the pollution prevention and control measures identified in the Erosion, Sedimentation and Pollution Control Plan, the Plan shall be revised as appropriate not later than seven (7) calendar days following each inspection. Implementation of such changes shall be made as soon as practical but in no case later than seven (7) calendar days following each inspection.
- (6). A report of each inspection that includes the name(s) of certified personnel making each inspection, the date(s) of each inspection, construction phase (i.e., initial, intermediate or final), major observations relating to the implementation of the Erosion, Sedimentation and Pollution Control Plan, and actions taken in accordance with Part IV.D.4.a.(5). of the permit shall be made and retained at the site or be readily available at a designated alternate location until the entire site or that portion of a construction site that has been phased has undergone final stabilization and a Notice of Termination is submitted to EPD. Such reports shall be readily available by end of the second business day and/or working day and shall identify all incidents of best management practices that have not been properly installed and/or maintained as described in the Plan. Where the report does not identify any incidents, the inspection report shall contain a certification that the best management practices are in compliance with the Erosion,

Sedimentation and Pollution Control Plan. The report shall be signed in accordance with Part V.G.2. of this permit.

- **5. Maintenance.** The Plan shall include a description of procedures to ensure the timely maintenance of vegetation, erosion and sediment control measures and other protective measures identified in the site plan.
- **6. Sampling Requirements.** This permit requires the monitoring of nephelometric turbidity in receiving water(s) or outfalls in accordance with this permit. This paragraph shall not apply to any land disturbance associated with the construction of single-family homes which are not part of a subdivision or planned common development unless five (5) acres or more will be disturbed. The following procedures constitute EPD's guidelines for sampling turbidity.
  - a. Sampling Requirements shall include the following:
    - (1). A USGS topographic map, a topographic map or a drawing (referred to as a topographic map) that is a scale equal to or more detailed than a 1:24000 map showing the location of the site or the stand alone construction; (a) the location of all perennial and intermittent streams and other water bodies as shown on a USGS topographic map, and all other perennial and intermittent streams and other water bodies located during mandatory field verification, into which the stormwater is discharged and (b) the receiving water and/or outfall sampling locations. When the permittee has chosen to use a USGS topographic map and the receiving water(s) is not shown on the USGS topographic map, the location of the receiving water(s) must be hand-drawn on the USGS topographic map from where the stormwater(s) enters the receiving water(s) to the point where the receiving water(s) combines with the first blue line stream shown on the USGS topographic map;
    - (2). A written narrative of site specific analytical methods used to collect, handle and analyze the samples including quality control/quality assurance procedures. This narrative must include precise sampling methodology for each sampling location;
    - (3). When the permittee has determined that some or all outfalls will be sampled, a rationale must be included on the Plan for the NTU limit(s) selected from Appendix B. This rationale must include the size of the construction site, the calculation of the size of the surface water drainage area, and the type of receiving water(s) (i.e., trout stream or supporting warm water fisheries); and
    - (4). Any additional information EPD determines necessary to be part of the Plan. EPD will provide written notice to the permittee of the information necessary and the time line for submittal.

- b. *Sample Type*. All sampling shall be collected by "grab samples" and the analysis of these samples must be conducted in accordance with methodology and test procedures established by 40 CFR Part 136 (unless other test procedures have been approved); the guidance document titled "NPDES Storm Water Sampling Guidance Document, EPA 833-B-92-001" and guidance documents that may be prepared by the EPD.
  - (1). Sample containers should be labeled prior to collecting the samples.
  - (2). Samples should be well mixed before transferring to a secondary container.
  - (3). Large mouth, well cleaned and rinsed glass or plastic jars should be used for collecting samples. The jars should be cleaned thoroughly to avoid contamination.
  - (4). Manual, automatic or rising stage sampling may be utilized. Samples required by this permit should be analyzed immediately, but in no case later than 48 hours after collection. However, samples from automatic samplers must be collected no later than the next business day after their accumulation, unless flow through automated analysis is utilized. If automatic sampling is utilized and the automatic sampler is not activated during the qualifying event, the permittee must utilize manual sampling or rising stage sampling during the next qualifying event. Dilution of samples is not required. Samples may be analyzed directly with a properly calibrated turbidimeter. Samples are not required to be cooled.
  - (5). Sampling and analysis of the receiving water(s) or outfalls beyond the minimum frequency stated in this permit must be reported to EPD as specified in Part IV.E.

#### c. Sampling Points.

- (1). For construction activities the primary permittee must sample all receiving water(s), or all outfall(s), or a combination of receiving water(s) and outfall(s). Samples taken for the purpose of compliance with this permit shall be representative of the monitored activity and representative of the water quality of the receiving water(s) and/or the stormwater outfalls using the following minimum guidelines:
  - (a). The upstream sample for each receiving water(s) must be taken immediately upstream of the confluence of the first stormwater discharge from the permitted activity (i.e., the discharge farthest upstream at the site) but downstream of any other stormwater discharges not associated with the permitted activity. Where appropriate, several upstream samples from across the receiving water(s) may need to be taken and the arithmetic average of the turbidity of these samples used for the upstream turbidity value.

- (b). The downstream sample for each receiving water(s) must be taken downstream of the confluence of the last stormwater discharge from the permitted activity (i.e., the discharge farthest downstream at the site) but upstream of any other stormwater discharge not associated with the permitted activity. Where appropriate, several downstream samples from across the receiving water(s) may need to be taken and the arithmetic average of the turbidity of these samples used for the downstream turbidity value.
- (c). Ideally the samples should be taken from the horizontal and vertical center of the receiving water(s) or the stormwater outfall channel(s).
- (d). Care should be taken to avoid stirring the bottom sediments in the receiving water(s) or in the outfall stormwater channel.
- (e). The sampling container should be held so that the opening faces upstream.
- (f). The samples should be kept free from floating debris.
- (g). Permittees do not have to sample sheet flow that flows onto undisturbed natural areas or areas stabilized by the project. For purposes of this section, stabilized shall mean, for unpaved areas and areas not covered by permanent structures and areas located outside the waste disposal limits of a landfill cell that has been certified by EPD for waste disposal, 100% of the soil surface is uniformly covered in permanent vegetation with a density of 70% or greater, or landscaped according to the Plan (uniformly covered with landscaping materials in planned landscaped areas), or equivalent permanent stabilization measures as defined in the Manual (excluding a crop of annual vegetation and a seeding of target crop perennials appropriate for the region).
- (h). All sampling pursuant to this permit must be done in such a way (including generally accepted sampling methods, locations, timing, and frequency) as to accurately reflect whether stormwater runoff from the construction site is in compliance with the standard set forth in Parts III.D.3. or III.D.4., whichever is applicable.

#### d. Sampling Frequency.

(1). The primary permittee must sample in accordance with the Plan at least once for each rainfall event described below. For a qualifying event, the permittee shall sample at the beginning of any stormwater discharge to a monitored receiving water and/or from a monitored outfall location within in forty-five (45) minutes or as soon as possible.

- (2). However, where manual and automatic sampling are impossible (as defined in this permit), or are beyond the permittee's control, the permittee shall take samples as soon as possible, but in no case more than twelve (12) hours after the beginning of the stormwater discharge.
- (3). Sampling by the permittee shall occur for the following qualifying events:
  - (a). For each area of the site that discharges to a receiving water or from an outfall, the first rain event that reaches or exceeds 0.5 inch with a stormwater discharge that occurs during normal business hours as defined in this permit after all clearing and grubbing operations have been completed, but prior to completion of mass grading operations, in the drainage area of the location selected as the sampling location;
  - (b). In addition to (a) above, for each area of the site that discharges to a receiving water or from an outfall, the first rain event that reaches or exceeds 0.5 inch with a stormwater discharge that occurs during normal business hours as defined in this permit either 90 days after the first sampling event or after all mass grading operations have been completed, but prior to submittal of a NOT, in the drainage area of the location selected as the sampling location, whichever comes first;
  - (c). At the time of sampling performed pursuant to (a) and (b) above, if BMPs in any area of the site that discharges to a receiving water or from an outfall are not properly designed, installed and maintained, corrective action shall be defined and implemented within two (2) business days, and turbidity samples shall be taken from discharges from that area of the site for each subsequent rain event that reaches or exceeds 0.5 inch during normal business hours\* until the selected turbidity standard is attained, or until post-storm event inspections determine that BMPs are properly designed, installed and maintained;
  - (d). Where sampling pursuant to (a), (b) or (c) above is required but not possible (or not required because there was no discharge), the permittee, in accordance with Part IV.D.4.a.(6), must include a written justification in the inspection report of why sampling was not performed. Providing this justification does not relieve the permittee of any subsequent sampling obligations under (a), (b) or (c) above; and
  - (e). Existing construction activities, i.e., those that are occurring on or before the effective date of this permit, that have met the sampling required by (a) above shall sample in accordance with (b). Those existing construction activities that have met the sampling required by (b) above shall not be required to conduct additional sampling other than as required by (c) above.

\*Note that the permittee may choose to meet the requirements of (a) and (b) above by collecting turbidity samples from any rain event that reaches or exceeds 0.5 inch and allows for sampling at any time of the day or week.

**7. Non-stormwater discharges.** Except for flows from fire fighting activities, sources of non-stormwater listed in Part III.A.2. of this permit that are combined with stormwater discharges associated with construction activity must be identified in the Plan. The Plan shall identify and ensure the implementation of appropriate pollution prevention measures for the non-stormwater component(s) of the discharge.

## E. Reporting.

- 1. The applicable permittees are required to submit the sampling results to the EPD at the address shown in Part II.C. by the fifteenth day of the month following the reporting period. Reporting periods are months during which samples are taken in accordance with this permit. Sampling results shall be in a clearly legible format. Upon written notification, EPD may require the applicable permittee to submit the sampling results on a more frequent basis. Sampling and analysis of any stormwater discharge(s) or the receiving water(s) beyond the minimum frequency stated in this permit must be reported in a similar manner to the EPD. The sampling reports must be signed in accordance with Part V.G.2. Sampling reports must be submitted to EPD using the electronic submittal service provided by EPD. Sampling reports must be submitted to EPD until such time as a NOT is submitted in accordance with Part VI.
- 2. All sampling reports shall include the following information:
  - a. The rainfall amount, date, exact place and time of sampling or measurements;
  - b. The name(s) of the certified personnel who performed the sampling and measurements;
  - c. The date(s) analyses were performed;
  - d. The time(s) analyses were initiated;
  - e. The name(s) of the certified personnel who performed the analyses;
  - f. References and written procedures, when available, for the analytical techniques or methods used;
  - g. The results of such analyses, including the bench sheets, instrument readouts, computer disks or tapes, etc., used to determine these results;
  - h. Results which exceed 1000 NTU shall be reported as "exceeds 1000 NTU;" and
  - i. Certification statement that sampling was conducted as per the Plan.
- 3. All written correspondence required by this permit shall be submitted by return receipt certified mail (or similar service) to the appropriate District Office of the EPD according to the schedule in Appendix A of this permit. The permittee shall retain a copy of the proof of submittal at the construction site or the proof of submittal shall be readily available at a designated location from commencement of construction until such time as a NOT is submitted in accordance with Part VI.

#### F. Retention of Records.

- 1. The primary permittee shall retain the following records at the construction site or the records shall be readily available at a designated alternate location from commencement of construction until such time as a NOT is submitted in accordance with Part VI:
  - a. A copy of all Notices of Intent submitted to EPD;
  - b. A copy of the Erosion, Sedimentation and Pollution Control Plan required by this permit;
  - c. The design professional's report of the results of the inspection conducted in accordance with Part IV.A.5. of this permit;
  - d. A copy of all sampling information, results, and reports required by this permit;
  - e. A copy of all inspection reports generated in accordance with Part IV.D.4.a. of this permit;
  - f. A copy of all violation summaries and violation summary reports generated in accordance with Part III.D.2. of this permit; and
  - g. Daily rainfall information collected in accordance with Part IV.D.4.a.(2). of this permit.
- 2. Copies of all Notices of Intent, Notices of Termination, inspection reports, sampling reports (including all calibration and maintenance records and all original strip chart recordings for continuous monitoring instrumentation) or other reports requested by the EPD, Erosion, Sedimentation and Pollution Control Plans, records of all data used to complete the Notice of Intent to be covered by this permit and all other records required by this permit shall be retained by the permittee who either produced or used it for a period of at least three years from the date that the NOT is submitted in accordance with Part VI. of this permit. These records must be maintained at the permittee's primary place of business or at a designated alternative location once the construction activity has ceased at the permitted site. This period may be extended by request of the EPD at any time upon written notification to the permittee.

## Part V. STANDARD PERMIT CONDITIONS

## A. Duty to Comply.

- 1. Each permittee must comply with all applicable conditions of this permit. Any permit noncompliance constitutes a violation of the Georgia Water Quality Control Act (O.C.G.A. §§12-5-20, et seq.) and is grounds for enforcement action; for permit termination; or for denial of a permit renewal application. Failure of a primary permittee to comply with any applicable term or condition of this permit shall not relieve any other primary permittee from compliance with their applicable terms and conditions of this permit.
- 2. Each permittee must document in their records any and all known violations of this permit at his/her site within seven (7) days of his/her knowledge of the violation. A summary of these violations must be submitted to EPD by the permittee at the addresses shown in Part II.C. within fourteen (14) days of his/her discovery of the violation.

- 3. Penalties for violations of permit conditions. The Federal Clean Water Act and the Georgia Water Quality Control Act (O.C.G.A. §§12-5-20, et seq.) provide that any person who falsifies, tampers with, or knowingly renders inaccurate any monitoring device or method required to be maintained under this permit, makes any false statement, representation, or certification in any record or other document submitted or required to be maintained under this permit, including monitoring reports or reports of compliance or noncompliance shall, upon conviction be punished by a fine or by imprisonment, or by both. The Federal Clean Water Act and the Georgia Water Quality Control Act also provide procedures for imposing civil penalties which may be levied for violations of the Acts, any permit condition or limitation established pursuant to the Acts, or negligently or intentionally failing or refusing to comply with any final or emergency order of the Director.
- **B.** Continuation of the Expired General Permit. This permit expires on the date shown on the cover page of this permit. However, an expired general permit continues in force and effect until a new general permit is issued, final and effective.
- **C.** Need to Halt or Reduce Activity Not a Defense. It shall not be a defense for the permittee in an enforcement action that it would have been necessary to halt or reduce the permitted activity in order to maintain compliance with the conditions of this permit.
- **D. Duty to Mitigate.** The permittee shall take all reasonable steps to minimize or prevent any discharge in violation of this permit which has a reasonable likelihood of adversely affecting human health or the environment.
- **E. Duty to Provide Information.** The permittee shall furnish to the Director; a State or local agency approving soil Erosion, Sedimentation and Pollution Control Plans, grading plans, or stormwater management plans; or in the case of a stormwater discharge associated with construction activity which discharges through a municipal separate storm sewer system with an NPDES permit, to the local government operating the municipal separate storm sewer system, any information which is requested to determine compliance with this permit. In the case of information submitted to the EPD such information shall be considered public information and available under the Georgia Open Records Act.
- **F. Other Information.** When the permittee becomes aware that he failed to submit any relevant facts or submitted incorrect information in the Notice of Intent or in any other report required to be submitted to the EPD, the permittee shall promptly submit such facts or information.
- **G. Signatory Requirements.** All Notices of Intent, Notice of Terminations, inspection reports, sampling reports or other reports requested by the EPD shall be signed as follows:
- 1. All Notices of Intent and Notices of Termination shall be signed as follows:
  - a. For a corporation: by a responsible corporate officer. For the purpose of this permit, a responsible corporate officer means: (1) a president, secretary, treasurer, or vice-president

of the corporation in charge of a principal business function, or any other person who performs similar policy- or decision-making functions for the corporation; or (2) the manager of one or more manufacturing, production or operating facilities provided the manager is authorized to make management decisions which govern the operation of the regulated facility including having the explicit or implicit duty of making major capital investment recommendations, and initiating and directing other comprehensive measures to assure long term environmental compliance with environmental laws and regulations; the manager can ensure the necessary systems are established or actions taken to gather complete and accurate information for permit application requirements; and where authority to sign documents has been assigned or delegated to the manager in accordance with corporate procedures;

- b. For a partnership or sole proprietorship: by a general partner or the proprietor, respectively; or
- c. For a municipality, State, Federal, or other public facility: by either a principal executive officer or ranking elected official; and
- d. Changes to authorization. If an authorization under Part II.B. is no longer accurate, a modification NOI satisfying the requirements of Part II.B. must be submitted to the EPD prior to or together with any inspection reports, sampling reports, or other reports requested by the EPD to be signed by a person described above or by a duly authorized representative of that person.
- 2. All inspection reports, sampling reports, or other reports requested by the EPD shall be signed by a person described above or by a duly authorized representative of that person. A person is a duly authorized representative only if:
  - a. The authorization is made in writing by a person(s) described above and submitted to the EPD;
  - b. The authorization specifies either an individual or a position having responsibility for specified operation(s) of the regulated facility or activity, such as the position of manager, operator, superintendent, or position of equivalent responsibility or an individual or position having overall responsibility for environmental matters for the company. (A duly authorized representative may be either a named individual or any individual occupying a named position); and
  - c. *Certification*. Reports delineated in Part V.G.2. shall be signed by the permittee or duly authorized representative and shall make the following certification:

"I certify under penalty of law that this report and all attachments were prepared under my direction or supervision in accordance with a system designed to assure that certified personnel properly gather and evaluate the information submitted. Based on my inquiry of the person or persons who manage the system, or those persons directly responsible for gathering the information, the information submitted is, to the best of my knowledge and belief, true, accurate, and complete. I am aware that there are significant penalties for submitting false information, including the possibility of fine and imprisonment for knowing violations."

- **H. Oil and Hazardous Substance Liability.** Nothing in this permit shall be construed to preclude the institution of any legal action or relieve the permittee from any responsibilities, liabilities, or penalties to which the permittee is or may be subject under the Georgia Hazardous Waste Management Act, O.C.G.A. § 12-8-60, et seq. or under Chapter 14 of Title 12 of the Official Code of Georgia Annotated; nor is the Operator relieved from any responsibilities, liabilities or penalties to which the permittee is or may be subject under Section 311 of the Clean Water Act or Section 106 of Comprehensive Environmental Response Compensation And Liability Act.
- **I. Property Rights.** The issuance of this permit does not convey any property rights of any sort, nor any exclusive privileges, nor does it authorize any injury to private property nor any invasion of personal rights, nor any infringement of Federal, State or local laws or regulations.
- **J. Severability.** The provisions of this permit are severable, and if any provision of this permit, or the application of any provision of this permit to any circumstance, is held invalid, the application of such provision to other circumstances, and the remainder of this permit shall not be affected thereby.
- **K. Other Applicable Environmental Regulations and Laws.** Nothing in this permit shall be construed to preclude the institution of any legal action or relieve the permittee from any responsibilities, liabilities, or penalties established pursuant to any applicable State law or regulation under authority preserved by Section 510 of the Clean Water Act. Nothing in this permit, unless explicitly stated, exempts the permittee from compliance with other applicable local, state and federal ordinances, rules, regulations, and laws. Furthermore, it is not a defense to compliance with this permit that a local government authority has approved the permittee's Erosion, Sedimentation and Pollution Control Plan or failed to take enforcement action against the permittee for violations of the Erosion, Sedimentation and Pollution Control Plan, or other provisions of this permit.

No condition of this permit shall release the permittee from any responsibility or requirements under other environmental statutes or regulations.

**L. Proper Operation and Maintenance.** The permittee shall at all times properly operate and maintain all facilities and systems of treatment and control (and related appurtenances) which are installed or used by the permittee to achieve compliance with the conditions of this permit and with the required plans. Proper operation and maintenance also includes adequate laboratory controls and appropriate quality assurance procedures. Proper operation and maintenance requires the operation of backup or auxiliary facilities or similar systems, installed by a permittee only when necessary to achieve compliance with the conditions of the permit.

- **M. Inspection and Entry.** The permittee shall allow the Director or an authorized representative of EPA, EPD or to designated officials of the local government reviewing soil Erosion, Sedimentation and Pollution Control Plans, grading plans, or stormwater management plans; or, in the case of a construction site which discharges through a municipal separate storm sewer system, an authorized representative of the municipal operator of the separate storm sewer system receiving the discharge, upon the presentation of credentials and other documents as may be required by law, to:
- 1. Enter upon the permittee's premises where a regulated facility or activity is located or conducted or where records must be kept under the conditions of this permit; and
- 2. Have access to and copy at reasonable times, any records that must be kept under the conditions of this permit; and
- 3. Inspect at reasonable times any facilities or equipment (including monitoring and control equipment).
- **N. Permit Actions.** This permit may be revoked and reissued, or terminated for cause including but not limited to changes in the law or regulations. The filing of a request by the permittee for termination of the permit, or a notification of planned changes or anticipated noncompliance, does not stay any permit condition.

#### Part VI. TERMINATION OF COVERAGE

- **A. Notice of Termination Eligibility.** Notice of Termination signed in accordance with Part V.G.1. of this permit must be submitted:
- 1. For construction activities, by the permittee where the entire stand alone development has undergone final stabilization, all stormwater discharges associated with construction activity that are authorized by this permit have ceased, the site is in compliance with this permit and all temporary BMPs have been removed. For construction activities where the primary permittee has elected to submit NOIs for separate phases of the stand alone development, the phase or phases of the stand alone development on the NOT shall correspond to the phase or phases on the NOI.
- 2. By the Owner or Operator when the Owner or Operator of the site changes. Where stormwater discharges will continue after the identity of the Owner or Operator changes, the permittee must, prior to filing the Notice of Termination, notify any subsequent Owner or Operator of the permitted site as to the requirements of this permit.

#### **B. Notice of Termination Contents:**

- 1. The NPDES permit number for the stormwater discharge associated with construction activity identified by the Notice of Termination (i.e., GAR100001 Stand Alone);
- 2. The project construction site name, GPS location (decimal degrees) of construction exit, construction site location, city (if applicable) and county of the construction site for which the notification is submitted. This information must correspond to the similar information as provided on the NOI. Where an address for the construction site is not available, the construction site location information must be sufficient to accurately locate the construction site;
- 3. The Owner's legal name, address, telephone number and email address and the Operator's legal name, address, telephone and email address;
- 4. The name of the initial receiving water(s), and when the discharge is through a municipal separate storm sewer system (MS4), the name of the local government operating the municipal separate storm sewer system and the name of the receiving water(s) which receives the discharge from the MS4;
- 5. Copies of all sampling reports not previously submitted and/or a written justification why sampling was not conducted. Copies of all sampling reports may be submitted as a Portable Document Format (PDF) file on CD-ROM or other storage device;
- 6. Any other information specified on the NOT in effect at the time of submittal; and
- 7. The following certification signed in accordance with Part V.G.1. (signatory requirements):

"I certify under penalty of law that either: (a) all stormwater discharges associated with construction activity authorized by this permit have ceased, the site is in compliance with this permit and all temporary BMPs have been removed or (b) I am no longer an Owner or Operator at the construction site and a new Owner or Operator has assumed operational control of the permitted construction site where I previously had ownership or operational control; and that discharging pollutants in stormwater associated with construction activity to waters of Georgia is unlawful under the Georgia Water Quality Control Act and the Clean Water Act where the discharge is not authorized by a NPDES permit."

**C. Notice of Termination Submittal.** All Notices of Termination (NOT) for this permit shall be submitted to EPD using the electronic submittal service provided by EPD and a copy to the Local Issuing Authority in jurisdictions authorized to issue a Land Disturbance Activity permit for the permittee's construction site pursuant to O.C.G.A. 12-7-1, et seq.

#### APPENDIX A

#### **EPD DISTRICT OFFICES**

**A. For facilities/construction sites located in the following counties:** Bibb, Bleckley, Chattahoochee, Crawford, Dooly, Harris, Houston, Jones, Lamar, Macon, Marion, Meriwether, Monroe, Muscogee, Peach, Pike, Pulaski, Schley, Talbot, Taylor, Troup, Twiggs, Upson

Information shall be submitted to: West Central District Office

Georgia Environmental Protection Division

2640 Shurling Drive Macon, GA 31211-3576

(478) 751-6612

**B. For facilities/construction sites located in the following counties:** Burke, Columbia, Emanuel, Glascock, Jefferson, Jenkins, Johnson, Laurens, McDuffie, Montgomery, Richmond, Screven, Treutlen, Warren, Washington, Wheeler, Wilkinson

Information shall be submitted to: East Central District Office

Georgia Environmental Protection Division

3525 Walton Way Extension Augusta, GA 30909-1821

(706) 667-4343

**C. For facilities/construction sites located in the following counties**: Baldwin, Banks, Barrow, Butts, Clarke, Elbert, Franklin, Greene, Hall, Hancock, Hart, Jackson, Jasper, Lincoln, Madison, Morgan, Newton, Oconee, Oglethorpe, Putnam, Stephens, Taliaferro, Walton, Wilkes

Information shall be submitted to: Northeast District Office

Georgia Environmental Protection Division

745 Gaines School Road Athens, GA 30605-3129

(706) 369-6376

**D. For facilities/construction sites located in the following counties:** Carroll, Clayton, Coweta, DeKalb, Douglas, Fayette, Fulton, Gwinnett, Heard, Henry, Rockdale, Spalding

Information shall be submitted to: Mountain District - Atlanta Satellite

Georgia Environmental Protection Division 4244 International Parkway, Suite 114

Atlanta, GA 30354-3906

(404) 362-2671

State of Georgia
Department of Natural Resources
Environmental Protection Division

Page 45 of 46 Permit No. GAR100001

**E. For facilities/construction sites located in the following counties:** Bartow, Catoosa, Chattooga, Cherokee, Cobb, Dade, Dawson, Fannin, Floyd, Forsyth, Gilmer, Gordon, Habersham, Haralson, Lumpkin, Murray, Paulding, Pickens, Polk, Rabun, Towns, Union, Walker, White, Whitfield

Information shall be submitted to: Mountain District - Cartersville Office

Georgia Environmental Protection Division

P.O. Box 3250

Cartersville, GA 30120-1705

(770) 387-4900

**F. For facilities/construction sites located in the following counties:** Appling, Atkinson, Bacon, Brantley, Bryan, Bulloch, Camden, Candler, Charlton, Chatham, Clinch, Coffee, Effingham, Evans, Glynn, Jeff Davis, Liberty, Long, McIntosh, Pierce, Tattnall, Toombs, Ware, Wayne

Information shall be submitted to: Coastal District - Brunswick Office

Georgia Environmental Protection Division

400 Commerce Center Drive Brunswick, GA 31523-8687

(912) 264-7284

**G. For facilities/construction sites located in the following counties:** Baker, Ben Hill, Berrien, Brooks, Calhoun, Clay, Colquitt, Cook, Crisp, Decatur, Dodge, Dougherty, Early, Echols, Grady, Irwin, Lanier, Lee, Lowndes, Miller, Mitchell, Quitman, Randolph, Seminole, Stewart, Sumter, Telfair, Terrell, Thomas, Tift, Turner, Webster, Wilcox, Worth

Information shall be submitted to: Southwest District Office

Georgia Environmental Protection Division

2024 Newton Road Albany, GA 31701-3576

(229) 430-4144

H. For facilities/construction sites required to submit Plans required under Part IV.A.4.a. of this Permit:

Information shall be submitted to: Watershed Protection Branch

Environmental Protection Division 2 Martin Luther King Jr. Drive

Suite 1462 East

Atlanta, Georgia 30334

(404) 463-1511

### **APPENDIX B**

### **Nephelometric Turbidity Unit (NTU) TABLES**

| Trout Streams Surface Water Drainage Area, square miles |           |        |        |          |          |          |            |            |      |
|---|-----------|--------|--------|----------|----------|----------|------------|------------|------|
|   |           | 0-4.99 | 5-9.99 | 10-24.99 | 25-49.99 | 50-99.99 | 100-249.99 | 250-499.99 | 500+ |
| Site Size,<br>acres                                     | 1.00-10   | 25     | 50     | 75       | 150      | 300      | 500        | 500        | 500  |
|   | 10.01-25  | 25     | 25     | 50       | 75       | 150      | 200        | 500        | 500  |
|   | 25.01-50  | 25     | 25     | 25       | 50       | 75       | 100        | 300        | 500  |
|   | 50.01-100 | 20     | 25     | 25       | 35       | 59       | 75         | 150        | 300  |
|   | 100.01+   | 20     | 20     | 25       | 25       | 25       | 50         | 60         | 100  |

#### **Waters Supporting Warm Water Fisheries**

| Surface Water Drainage Area, square miles |           |        |        |          |          |          |            |            |      |
|---|-----------|--------|--------|----------|----------|----------|------------|------------|------|
|   |           | 0-4.99 | 5-9.99 | 10-24.99 | 25-49.99 | 50-99.99 | 100-249.99 | 250-499.99 | 500+ |
| Site Size,<br>acres                       | 1.00-10   | 75     | 150    | 200      | 400      | 750      | 750        | 750        | 750  |
|   | 10.01-25  | 50     | 100    | 100      | 200      | 300      | 500        | 750        | 750  |
|   | 25.01-50  | 50     | 50     | 100      | 100      | 200      | 300        | 750        | 750  |
|   | 50.01-100 | 50     | 50     | 50       | 100      | 100      | 150        | 300        | 600  |
|   | 100.01+   | 50     | 50     | 50       | 50       | 50       | 100        | 200        | 100  |

To use these tables, select the size (acres) of the construction site. Then, select the surface water drainage area (square miles). The NTU matrix value arrived at from the above tables is the one to use in Part III.D.4.

Example 1: For a site size of 12.5 acres and a "trout stream" drainage area of 37.5 square miles, the NTU value to use in Part III.D.4. is 75 NTU.

Example 2: For a site size of 51.7 acres and "waters supporting warm water fisheries" drainage area of 72 square miles, the NTU value to use in Part III.D.4. is 100 NTU.

# **Insert Yellow Sheet**

# **Back of Yellow Sheet**



## Authorization To Discharge Under The National Pollutant Discharge Elimination System Storm Water Discharges Associated With Construction Activity For Infrastructure Construction Projects

In compliance with the provisions of the Georgia Water Quality Control Act (Georgia Laws 1964, p.416, as amended), hereinafter called the "State Act," the Federal Clean Water Act, as amended (33 U.S.C. 1251 et seq.), hereinafter called the "Clean Water Act," and the Rules and Regulations promulgated pursuant to each of these Acts, new and existing stormwater point sources within the State of Georgia that are required to have a permit, upon submittal of a Notice of Intent, are authorized to discharge stormwater associated with construction activity to the waters of the State of Georgia in accordance with the limitations, monitoring requirements and other conditions set forth in Parts I through VI hereof.

This permit shall become effective on August 1, 2018.

This permit and the authorization to discharge shall expire at midnight, July 31, 2023.

Signed this 15th day of May 2018.



Richard E. Dunn, Director Environmental Protection Division

DILLE

### TABLE OF CONTENTS

| Section  | Page     |
|--|----------|
|  |          |
| Part I. COVERAGE UNDER THIS PERMIT   |          |
| A. Permit Area   | 4        |
| B. Definitions   |          |
| C. Eligibility   |          |
| D. Authorization   |          |
| E. Continuing Obligations of Permittees  | 12       |
| Part II. NOTICE OF INTENT REQUIREMENTS   |          |
| A. Deadlines for Notification  | 12       |
| B. Notice of Intent Contents   | 13       |
| C. Notice of Intent Submittal  | 15       |
| D. Fees  |          |
| E. Renotification  | 15       |
| Part III. SPECIAL CONDITIONS, MANAGEMENT PRACTIVIOLATIONS AND OTHER LIMITATIONS  A. Prohibition on Non-Stormwater Discharges  D. Releases in Evenes of Reportable Quantities | 15       |
| B. Releases in Excess of Reportable Quantities   | 10       |
| C. Discharges into, or within One Mile Upstream of and within the S  |          |
| Any Portion of a Biota Impaired Stream Segment  D. Management Practices and Permit Violations  | 10<br>10 |
| Part IV. EROSION, SEDIMENTATION AND POLLUTION CONTRO   |          |
| A. Deadlines for Plan Preparation and Compliance   | 26       |
| B. Signature and Plan Review   | 27       |
| C. Keeping Plans Current   | 27       |
| D. Contents of Plan  | 28       |
| 1. Checklist   |          |
| 2. Site Description  |          |
| 3. Controls  | 28       |
| 4. Inspections   | 32       |

| 5. Maintenance   | 34 |
|--|----|
| 6. Sampling Requirements                               |    |
| 7. Non-stormwater Discharges                           | 39 |
| E. Reporting   | 40 |
| F. Retention of Records                                | 40 |
| Part V. STANDARD PERMIT CONDITIONS                     |    |
| A. Duty to Comply                                      | 41 |
| B. Continuation of the Expired General Permit          | 42 |
| C. Need to Halt or Reduce Activity Not a Defense       | 42 |
| D. Duty to Mitigate                                    |    |
| E. Duty to Provide Information                         | 42 |
| F. Other Information                                   |    |
| G. Signatory Requirements                              |    |
| H. Oil and Hazardous Substance Liability               | 43 |
| I. Property Rights                                     |    |
| J. Severability  | 44 |
| K. Other Applicable Environmental Regulations and Laws |    |
| L. Proper Operation and Maintenance                    |    |
| M. Inspection and Entry                                |    |
| N. Permit Actions                                      | 45 |
| Part VI. TERMINATION OF COVERAGE                       |    |
| A. Notice of Termination Eligibility                   | 45 |
| B. Notice of Termination Contents                      |    |
| C. Notice of Termination Submittal                     |    |
| APPENDIX A. EPD District Offices                       | 47 |
| APPENDIX B. Nephelometric Turbidity Unit (NTU) Table   | 49 |

#### Part I. COVERAGE UNDER THIS PERMIT

#### A. Permit Area.

This permit regulates point source discharges of stormwater to the waters of the State of Georgia from construction activities, as defined in this permit.

- **B. Definitions.** All terms used in this permit shall be interpreted in accordance with the definitions as set forth in the Georgia Water Quality Control Act (Act) and the Georgia Rules and Regulations for Water Quality Control Chapter 391-3-6 (Rules), unless otherwise defined in this permit:
- 1. "Best Management Practices" (BMPs) means schedules of activities, prohibitions of practices, maintenance procedures, and other management practices to prevent and minimize erosion and resultant sedimentation, which are consistent with, and no less stringent than, those practices contained in the "Manual for Erosion and Sediment Control in Georgia" (Manual) published by the Georgia Soil and Water Conservation Commission as of January 1 of the year in which the land-disturbing activity was permitted to prevent or reduce the pollution of waters of Georgia. BMPs also include treatment requirements, operating procedures, and practices to control site runoff, spillage or leaks, sludge or waste disposal, or drainage from raw material storage.
- 2. "Buffer" means the area of land immediately adjacent to the banks of State waters in its natural state of vegetation, which facilitates the protection of water quality and aquatic habitat.
- 3. "Certified Personnel" means a person who has successfully completed the appropriate certification course approved by the Georgia Soil and Water Conservation Commission.
- 4. "Commencement of Construction" means the initial disturbance of soils associated with clearing, grading, or excavating activities or other construction activities.
- 5. "Construction Activity" means the disturbance of soils associated with clearing, grading, excavating, filling of land, or other similar activities which may result in soil erosion. Construction activity does not include agricultural and silvicultural practices, but does include agricultural buildings.
- 6. "CPESC" means Certified Professional in Erosion and Sediment Control with current certification by EnviroCert International, Inc.
- 7. "CWA" means Federal Clean Water Act (formerly referred to as the Federal Water Pollution Control Act or Federal Water Pollution Control Act Amendments of 1972).
- 8. "Design Professional" means a professional licensed by the State of Georgia in the field of: engineering, architecture, landscape architecture, forestry, geology, or land surveying; or a person that is a Certified Professional in Erosion and Sediment Control (CPESC) with a current

certification by EnviroCert International, Inc. Design Professionals shall practice in a manner that complies with applicable Georgia law governing professional licensure.

- 9. "Director" means the Director of the Environmental Protection Division or an authorized representative.
- 10. "Division" means the Environmental Protection Division of the Department of Natural Resources.
- 11. "Erosion" means the process by which land surface is worn away by the action of wind, water, ice or gravity.
- 12. "Erosion, Sedimentation and Pollution Control Plan" or "Plan" means a plan for the control of soil erosion, sediment and pollution resulting from a construction activity.
- 13. "Filling" means the placement of any soil or solid material either organic or inorganic on a natural ground surface or an excavation.
- 14. "Final Stabilization" means that all soil disturbing activities at the site have been completed, and that for unpaved areas and areas not covered by permanent structures, 100% of the soil surface is uniformly covered in permanent vegetation with a density of 70% or greater, or landscaped according to the Plan (uniformly covered with landscaping materials in planned landscaped areas), or equivalent permanent stabilization measures as defined in the Manual (excluding a crop of annual vegetation and a seeding of target crop perennials appropriate for the region). For infrastructure construction projects on land used for agricultural or silvicultural purposes, final stabilization may be accomplished by stabilizing the disturbed land for its agricultural or silvicultural use.
- 15. "General Contractor" means the operator of the infrastructure construction or site.
- 16. "Impossible" means the monitoring location(s) are either physically or legally inaccessible, or access would cause danger to life or limb.
- 17. "Infeasible" means not technologically possible, or not economically practicable and achievable in light of best industry practices.
- 18. "Infrastructure Construction" or "Infrastructure Construction Project" means construction activities that are not part of a common development that include the construction, installation and maintenance of roadway and railway projects and conduits, pipes, pipelines, substations, cables, wires, trenches, vaults, manholes and similar or related structures for the conveyance of natural gas (or other types of gas), liquid petroleum products, electricity, telecommunications (telephone, data, television, etc.), water, stormwater or sewage.

- 19. "Infrastructure Company" or "Infrastructure Contractor" means, for the purposes of this Permit, an entity or sub-contractor that is responsible, either directly or indirectly, for infrastructure construction or an infrastructure construction project.
- 20. "Local Issuing Authority" means the governing authority of any county or municipality which is certified pursuant to Official Code of Georgia Section 12-7-8(a).
- 21. "Mass Grading" means the movement of earth by mechanical means to alter the gross topographic features (elevations, slopes, etc.) to prepare a site for final grading and the construction of facilities (buildings, roads, parking, etc.).
- 22. "Nephelometric Turbidity Unit (NTU)" means a numerical unit of measure based upon photometric analytical techniques for measuring the light scattered by fine particles of a substance in suspension.
- 23. "NOI" means Notice of Intent to be covered by this permit (see Part II).
- 24. "Normal Business Hours" means Monday thru Friday, 8:00 AM to 5:00 PM, excluding any non-working Saturday, non-working Sunday and non-working Federal holiday.
- 25. "NOT" means Notice of Termination (see Part VI).
- 26. "Operator" means the entity that has the primary day-to-day operational control of those activities at the construction site necessary to ensure compliance with Erosion, Sedimentation and Pollution Control Plan requirements and permit conditions.
- 27. "Other Water Bodies" means ponds, lakes, marshes and swamps which are waters of the State.
- 28. "Outfall" means the location where stormwater, in a discernible, confined and discrete conveyance, leaves a facility or construction site or, if there is a receiving water on site, becomes a point source discharging into that receiving water.
- 29. "Owner" means the legal title holder to the real property on which is located the facility or site where construction activity takes place. For purposes of this permit, this definition does not include the legal title holder to property on which the only construction activity planned and being conducted is by a infrastructure company or infrastructure contractor and the legal title holder has no significant control over design and implementation of the construction activity.
- 30. "Permittee" means any entity that has submitted a Notice of Intent and obtained permit coverage.
- 31. "Phase" or "Phased" means sub-parts, sections or segments of infrastructure construction sites where the sub-part, section or segment is constructed and stabilized prior to completing the entire construction site.

- 32. "Point Source" means any discernible, confined, and discrete conveyance, including but not limited to, any pipe, ditch, channel, tunnel, conduit, well, discrete fissure or container from which pollutants are or may be discharged. This term also means sheet flow which is later conveyed via a point source to waters of the State. This term does not include return flows from irrigated agriculture or agricultural stormwater runoff.
- 33. "Primary Permittee" means the Owner or the Operator or both of a tract of land for a construction site subject to this permit.
- 34. "Proper design" and "properly designed" means designed in accordance with the design requirements and specifications contained in the "Manual for Erosion and Sediment Control in Georgia" (Manual) published by the Georgia Soil and Water Conservation Commission (GSWCC) as of January 1 of the year in which the land-disturbing activity was permitted and amendments to the Manual as approved by the GSWCC up until the date of NOI submittal.
- 35. "Receiving Water(s)" means all perennial and intermittent waters of the State into which the runoff of stormwater from a construction activity will actually discharge, either directly or indirectly.
- 36. "Roadway Project(s)" means traveled ways including but not limited to roads, sidewalks, multi-use paths and trails, and airport runways and taxiways. This term also includes the accessory components to a roadway project that are necessary for the structural integrity of the roadway and the applicable safety requirements. These accessory components include but are not limited to slopes, shoulders, stormwater drainage ditches and structures, guardrails, lighting, signage, cameras and fences and exclude subsequent landscaping and beautification projects.
- 37. "Sediment" means solid material, both organic and inorganic, that is in suspension, is being transported, or has been moved from its site of origin by, wind, water, ice, or gravity as a product of erosion.
- 38. "Sedimentation" means the action or process of forming or depositing sediment.
- 39. "Sheet flow" means runoff which flows over the ground surface as a thin, even layer, not concentrated in a channel.
- 40. "Site" or "Construction Site" means a facility of any type on which construction activities are occurring or are to occur which may result in the discharge of pollutants from a point source into the waters of the State.
- 41. "Stormwater" means stormwater runoff, snow melt runoff, and surface runoff and drainage.
- 42. "Structural Erosion and Sediment Control Practices" means measures for the stabilization of erosive or sediment producing areas by utilizing the mechanical properties of matter for the purpose of either changing the surface of the land or storing, regulating or disposing of runoff to prevent excessive sediment loss.

- 43. "Sub-contractor" means an entity employed or retained by the permittee to conduct any type of construction activity (as defined in this permit) at an infrastructure construction site. Sub-contractors must complete the appropriate certification course approved by the Georgia Soil and Water Conservation Commission in accordance with the provisions of O.C.G.A. 12-7-19. Sub-contractors are not permittees unless they meet the definition of either a primary, secondary or tertiary permittee.
- 44. "Surface Water Drainage Area" means the hydrologic area starting from the lowest downstream point where the stormwater from the construction activity enters the receiving water(s) and following the receiving water(s) upstream to the highest elevation of land that divides the direction of water flow. This boundary will connect back with the stormwater entrance point. Boundary lines follow the middle of the highest ground elevation or halfway between contour lines of equal elevation.
- 45. "Trout Streams" means waters of the State classified as either primary trout waters or secondary trout waters, as designated in the Rules and Regulations for Water Quality Control, Chapter 391-3-6.
- 46. "USGS Topographic Map" means a current quadrangle, 7½ minute series map prepared by the United States Department of the Interior, Geological Survey.
- 47. "Vegetative Erosion and Sediment Control Practices" means measures for the stabilization of erosive or sediment producing areas by covering the soil with: (1) permanent seeding, sprigging or planting, producing long-term vegetative cover; (2) temporary seeding, producing short-term vegetative cover; or (3) sodding, covering areas with a turf of perennial sod forming grass.
- 48. "Waters Supporting Warm Water Fisheries" means all waters of the State that sustain, or have the potential to sustain, aquatic life but excluding trout streams.
- 49. "Waters of Georgia" or "Waters of the State" means any and all rivers, streams, creeks, branches, lakes, reservoirs, ponds, drainage systems, springs, wells, wetlands, and all other bodies of surface or subsurface water, natural or artificial, lying within or forming a part of the boundaries of the State which are not entirely confined and retained completely upon the property of a single individual, partnership, or corporation.

#### C. Eligibility.

- 1. Construction Activities. This permit authorizes, subject to the conditions of this permit:
  - a. all discharges of stormwater associated with infrastructure construction projects that will result in contiguous land disturbances equal to or greater than one (1) acre occurring on or before, and continuing after, the effective date of this permit, (henceforth referred to as existing stormwater discharges from construction activities) except for discharges identified under Part I.C.3. Contiguous means areas of land disturbances that are in actual contact to create a connected, uninterrupted area of land disturbance. However, for the

purposes of this permit, contiguous areas of land disturbances include those areas of land disturbances solely separated by drilling and boring activities, waters of the State and adjacent State-mandated buffers, roadways and/or railways. In addition, contiguous areas of land disturbances include all areas of land disturbances at a sole roadway intersection and/or junction;

b. all discharges of stormwater associated with infrastructure construction projects that will result in contiguous land disturbances equal to or greater than one (1) acre occurring after the effective date of this permit, (henceforth referred to as stormwater discharges from construction activities), except for discharges identified under Part I.C.3. Contiguous means areas of land disturbances that are in actual contact to create a connected, uninterrupted area of land disturbance. However, for purposes of this permit, contiguous areas of land disturbances include those areas of land disturbances solely separated by drilling and boring activities, waters of the State and adjacent Statemandated buffers, roadways and/or railways. In addition, contiguous areas of land disturbances include all areas of land disturbances at a sole roadway intersection and/or junction;

c. coverage under this permit is not required for discharges of stormwater associated with infrastructure construction projects that consist solely of routine maintenance for the original purpose of the facility that is performed to maintain the original line and grade and the hydraulic capacity, as applicable. The construction activity shall, as a minimum, implement and maintain best management practices, including sound conservation and engineering practices to prevent and minimize erosion and resultant sedimentation, which are consistent with, and no less stringent than, those practices contained in the "Manual for Erosion and Sediment Control in Georgia" (Manual) published by the Georgia Soil and Water Conservation Commission as of January 1 of the year in which the land-disturbing activity is being conducted. In order to be eligible for this exemption the project must comply with the following conditions: (1) no mass grading shall occur on the project, (2) the project shall be stabilized by the end of each day with temporary or permanent stabilization measures, (3) the project shall have a duration of less than 120 calendar days, and (4) final stabilization must be implemented at the end of the maintenance project; and

d. coverage under this permit is not required for discharges of stormwater associated with infrastructure road construction projects that consist solely of routine maintenance for the original purpose of the facility that is performed to maintain the original line and grade and vehicular capacity, as applicable. The construction activity shall, as a minimum, implement and maintain best management practices, including sound conservation and engineering practices to prevent and minimize erosion and resultant sedimentation, which are consistent with, and no less stringent than, those practices contained in the "Manual for Erosion and Sediment Control in Georgia" (Manual) published by the Georgia Soil and Water Conservation Commission as of January 1 of the year in which the land-disturbing activity is being conducted. In order to be eligible for this exemption the project must comply with the following conditions: (1) no mass grading shall occur

on the project, (2) the project shall be stabilized by the end of each day with temporary or permanent stabilization measures, (3) the project shall have a duration of less than 120 calendar days, and (4) final stabilization must be implemented at the end of the maintenance project; and

e. coverage under this permit is not required for discharge of stormwater associated with railroad construction projects and emergency re-construction conducted pursuant to the Federal Railway Safety Act, the Interstate Commerce Commission Termination Act and which consist solely of routine maintenance for the original purpose of the facility that is performed to maintain the original line and grade and the hydraulic capacity, as applicable. The construction activity shall, as a minimum, implement and maintain best management practices, including sound conservation and engineering practices to prevent and minimize erosion and resultant sedimentation consistent with the requirements of the Federal Railway Safety Act and applicable requirements of the Clean Water Act.

f. coverage under this permit is not required for discharge of stormwater associated with infrastructure road construction projects that consist solely of the installation of cable barriers and guard rail for an existing facility within the existing rights-of-way. The construction activity shall, as a minimum, implement and maintain best management practices, including sound conservation and engineering practices to prevent and minimize erosion and resultant sedimentation, which are consistent with, and no less stringent than, those practices contained in the "Manual for Erosion and Sediment Control in Georgia" (Manual) published by the Georgia Soil and Water Conservation Commission as of January 1 of the year in which the land-disturbing activity is being conducted. In order to be eligible for this exemption the project must comply with the following conditions: (1) no mass grading shall occur on the project, (2) the project shall be stabilized by the end of each day with temporary or permanent stabilization measures, and (3) final stabilization must be implemented at the end of the project.

g. coverage under this permit is not required for discharge of stormwater associated with infrastructure construction projects that consist of the installation of buried utility lines and comply with the following conditions: (1) solely installed via vibratory plow, (2) the conduit does not exceed 4 inches in diameter, and (3) occurs within an existing stabilized right-of-way. The construction activity shall, as a minimum, implement and maintain best management practices, including sound conservation and engineering practices to prevent and minimize erosion and resultant sedimentation, which are consistent with, and no less stringent than, those practices contained in the "Manual for Erosion and Sediment Control in Georgia" (Manual) published by the Georgia Soil and Water Conservation Commission as of January 1 of the year in which the land-disturbing activity is being conducted. In order to be eligible for this exemption the project must comply with the following conditions: (1) no mass grading shall occur on the project, (2) no tree clearing, (3) no change in grade, (4) the project shall be stabilized by the end of each day with temporary or permanent stabilization measures, and (5) final stabilization must be implemented at the end of the project.

- **2. Mixed Stormwater Discharges.** This permit may only authorize a stormwater discharge from a construction site or construction activities mixed with a stormwater discharge from an industrial source or activity other than construction where:
  - a. the industrial source or activity other than construction is located on the same site as the construction activity and is an integral part of the construction activity;
  - b. the stormwater discharges associated with industrial activity from the areas of the site where construction activities are occurring are in compliance with the terms of this permit; and
  - c. stormwater discharges associated with industrial activity from the areas of the site where industrial activity other than construction are occurring are covered by a different NPDES general permit or individual permit authorizing such discharges and the discharges are in compliance with a different NPDES permit.
- **3. Limitations on Coverage.** The following stormwater discharges from construction sites are not authorized by this permit:
  - a. stormwater discharges associated with an industrial activity that originate from the site after construction activities have been completed and the site has undergone final stabilization;
  - b. discharges that are mixed with sources of non-stormwater other than discharges which are identified in Part III.A.2. of this permit and which are in compliance with Part IV.D.7. (non-stormwater discharges) of this permit;
  - c. stormwater discharges associated with industrial activity that are subject to an existing NPDES individual or general permit. Such discharges may be authorized under this permit after an existing permit expires provided the existing permit did not establish numeric limitations for such discharges; and
  - d. stormwater discharges from construction sites that the Director (EPD) has determined to be or may reasonably be expected to be contributing to a violation of a water quality standard.
- **4. Compliance with Water Quality Standards.** No discharges authorized by this permit shall cause violations of Georgia's in-stream water quality standards as provided by the Rules and Regulations for Water Quality Control, Chapter 391-3-6-.03.

#### D. Authorization.

1. Any person desiring coverage under this permit must submit a Notice of Intent (NOI) to the EPD and the NOI must be received by the EPD in accordance with the requirements of Part II,

using the electronic submittal service provided by the EPD, in order for stormwater discharges from construction sites to be authorized.

- 2. Unless notified by the Director to the contrary, a permittee who submits an NOI in accordance with the requirements of this permit is authorized to discharge stormwater from construction sites under the terms and conditions of this permit fourteen (14) days after the date that the NOI is submitted and confirmation of submittal is received. The Director may deny coverage under this permit and require submittal of an application for an individual NPDES permit or alternative general NPDES permit based on a review of the NOI or other information. Should the Director deny coverage under this permit, coverage under this permit is authorized until the date specified in the notice of denial by the Director.
- 3. Where a new permittee is to begin work on-site after an NOI for the facility/construction site has been submitted, that new permittee must submit a new NOI in accordance with Part II.
- **E. Continuing Obligations of Permittees.** Unless and until responsibility for a site covered under this permit is properly terminated or ownership changes according to the terms of the permit, the current permittee remains responsible for compliance with all applicable terms of the permit and for any violations of said terms.

### Part II. NOTICE OF INTENT REQUIREMENTS

#### A. Deadlines for Notification.

- 1. Except as provided in Part II.A.2., II.A.3. and II.A.5., Owners or Operators or both who intend to obtain coverage under this general permit for stormwater discharges from a construction site (where construction activities begin after issuance of this permit), shall submit a Notice of Intent (NOI) in accordance with the requirements of this Part at least fourteen (14) days prior to the commencement of construction activities.
- 2. For sites where construction activities, subject to this permit, are occurring on the effective date of this permit, the Owner or Operator or both shall submit a re-issuance NOI for an existing construction site in accordance with the requirements of this Part no later than ninety (90) days after the effective date of this permit. Failure to comply with this requirement shall constitute a violation of the Georgia Water Quality Control Act for each day until the Owner or Operator or both submit an initial NOI for a new construction site in accordance with Part II.A.1., comply with the special conditions in Part III., prepare and submit a new Erosion, Sedimentation and Pollution Control Plan in accordance with Part IV., and pay all applicable fees in accordance with Part II.D.
- 3. A discharger is not precluded from submitting an NOI in accordance with the requirements of this Part after the dates provided in Parts II.A.1. or II.A.2. of this permit. In such instances, EPD may bring an enforcement action for failure to submit an NOI in a timely manner or for any unauthorized discharges of stormwater associated with construction activity that have occurred on or after the dates specified in Part II.A.1. and II.A.2.

- 4. Where an Owner or an Operator or both changes after an NOI has been filed, the subsequent Owner or Operator or both must submit a modification NOI in accordance with this Part by the earlier to occur of (a) seven (7) days before beginning work at the facility/construction site; or (b) thirty (30) days from acquiring legal title to the facility/construction site. In the event a lender or other secured creditor acquires legal title to the facility/construction site, such party must submit a modification NOI in accordance with this Part by the earlier to occur of (a) seven (7) days before beginning work at the facility/construction site; or (b) thirty (30) days from acquiring legal title to the facility/construction site. Stabilization and BMP installation and/or maintenance measures of a disturbed site, by the subsequent Owner or Operator, may occur in advance of filing a new NOI, without violation of this permit. Failure to comply with this requirement shall constitute a violation of the Georgia Water Quality Control Act for each day until the Owner or Operator or both submit an initial NOI for a new construction site in accordance with Part II.A.1., comply with the special conditions in Part III., prepare and submit a new Erosion, Sedimentation and Pollution Control Plan in accordance with Part IV., and pay all applicable fees in accordance with Part II.D.
- 5. For sites where construction activities will result in land disturbance equal to or greater than one (1) acre that are required as a result of storm- or emergency-related repair work, the Owner or Operator or both shall notify the appropriate EPD District Office within three (3) days of commencement of said construction activities. The Owner or Operator or both shall submit the NOI to the appropriate EPD District Office as soon as possible after the storm- or emergency-related event but no later than fourteen (14) days after the commencement of construction activities and shall submit the Plan in accordance with Part IV.A.6.

#### **B.** Notice of Intent Contents.

- **1. Primary Permittee.** A single Notice of Intent for the primary permittee (i.e., one NOI signed by the Owner or the Operator or both) shall be signed in accordance with Part V.G.1. of this permit and shall include the following information:
  - a. The project construction site name, GPS locations (decimal degrees) of the beginning and end of the infrastructure project, construction site location, city (if applicable) and county of the construction site for which the notification is submitted. The construction site location information must be sufficient to accurately locate the construction site;
  - b. The Owner's legal name, address, telephone number and email address; and if available, the Operator's legal name, address, telephone number and email address; and if applicable, the Duly Authorized Representative's legal name and/or position name, telephone number and email address;
  - c. The name, telephone number and email address of the individual to whom the permittee has assigned the responsibility for the daily operational control (i.e., construction superintendent, etc.) of the construction site;

- d. The name of the initial receiving water(s) or if unnamed, the first named blue line stream indicated on the appropriate USGS Topographic map, and when the discharge is through a municipal separate storm sewer system (MS4), the name of the local government operating the municipal separate storm sewer system and the name of the receiving water(s) which receives the discharge from the MS4, and the permittee's determination of whether the receiving water(s) supports warm water fisheries or is a trout stream as indicated in the Rules and Regulations for Water Quality Control, Chapter 391-3-6.
- e. The name of the receiving water(s) located within one (1) linear mile upstream of and within the same watershed as, any portion of an Impaired Stream Segment identified as "not supporting" its designated use(s) shown on Georgia's most current "305(b)/303(d) List Documents (Approved)" for the criteria violated/cause, "Bio F" (Impaired Fish Community) and/or "Bio M" (Impaired Macroinvertebrate Community), within Category 4a, 4b or 5, and the potential cause is either "NP" (nonpoint source) or "UR" (urban runoff);
- f. An estimate of project start date and completion date, a schedule for the timing of the various construction activities, the number of acres of the site on which soil will be disturbed, and the surface water drainage area (if applicable). For projects that began on or before the effective date of this permit, the start date must be the actual start date of construction;
- g. The following certification shall be signed in accordance with Part V.G.1. of this permit:
  - "I certify that to the best of my knowledge and belief, that the Erosion, Sedimentation and Pollution Control Plan (Plan) was prepared by a design professional, as defined by this permit, that has completed the appropriate certification course approved by the Georgia Soil and Water Conservation Commission in accordance with the provisions of O.C.G.A. 12-7-19 and that I will adhere to the Plan and comply with all permit requirements."
- h. The type of construction activity category (from those listed on the NOI) conducted at the site;
- i. The location of the receiving water(s) or outfall(s) or a combination of receiving water(s) and outfall(s) to be sampled on a map or drawing of appropriate scale. When it is determined by the primary permittee that some or all of the outfall(s) will be sampled, the applicable nephelometric turbidity unit (NTU) selected from Appendix B (i.e., based upon the size of the construction site and the surface water drainage area) must be shown for each outfall to be sampled.
- j. A single NOI with multiple phases or multiple NOIs for multiple phases may be submitted for construction sites with a total planned disturbance greater than 5.0 acres,

provided that each phase shall not be less than 1.0 acre. Phased NOIs shall include all documentation required by this permit for each phase, including fees; and

- k. Any other information specified on the NOI in effect at the time of submittal.
- **C. Notice of Intent Submittal.** NOIs are to be submitted to EPD using the electronic submittal service provided by EPD and a copy to the Local Issuing Authority in jurisdictions authorized to issue a Land Disturbance Activity permit for the permittee's construction site pursuant to O.C.G.A. 12-7-1, et seq. The permittee shall retain a copy of the proof of submittal at the construction site or the proof of submittal shall be readily available at a designated alternative location from commencement of construction until such time as a Notice of Termination (NOT) is submitted in accordance with Part VI.
- **D. Fees.** Any applicable fees shall be submitted by the **Primary Permittee** in accordance with Rules and Regulations for Water Quality Control (Rules) promulgated by the Board of Natural Resources. By submitting an NOI for coverage under this permit the primary permittee agrees to pay any fees required, now or in the future, by such Rules authorized under O.C.G.A. Section 12-5-23(a)(5)(A), which allows the Board of Natural Resources to establish a fee system. Fees may be assessed on land disturbing activity proposed to occur on or after the effective date of this permit and shall be paid in accordance with such Rules.
- **E. Renotification.** Upon issuance of a new or different general permit for some or all of the stormwater discharges covered by this permit, the permittee is required to notify the EPD of their intent to be covered by the new or different general permit. The permittee must submit a renewal Notice of Intent in accordance with the notification requirements of the new or different general permit.

# PART III. SPECIAL CONDITIONS, MANAGEMENT PRACTICES, PERMIT VIOLATIONS AND OTHER LIMITATIONS

#### A. Prohibition on Non-Stormwater Discharges.

- 1. Except as provided in Part I.C.2. and III.A.2., all discharges covered by this permit shall be composed entirely of stormwater.
- 2. The following non-stormwater discharges may be authorized by this permit provided the non-stormwater component of the discharge is explicitly listed in the Erosion, Sedimentation and Pollution Control Plan and is in compliance with Part IV.D.7.; discharges from fire fighting activities; fire hydrant flushing; potable water sources including water line flushing; irrigation drainage; air conditioning condensate; springs; uncontaminated ground water; and foundation or footing drains where flows are not contaminated with process materials or pollutants.
- 3. This permit does not authorize the discharge of soaps or solvents used in vehicle and equipment washing.

4. This permit does not authorize the discharge of wastewater from washout and cleanout of stucco, paint, form release oils, curing compounds and other construction materials.

#### B. Releases in Excess of Reportable Quantities.

1. The discharge of hazardous substances or oil in the stormwater discharge(s) from a site shall be prevented. This permit does not relieve the permittee of the reporting requirements of Georgia's Oil or Hazardous Material Spills or Releases Act (O.C.G.A. §§12-14-2, et seq.), 40 CFR Part 117 and 40 CFR Part 302. Where a release containing a hazardous substance in an amount equal to or in excess of a reporting quantity established under either Georgia's Oil or Hazardous Material Spills or Releases Act (O.C.G.A. §§12-14-2, et seq.), 40 CFR 117 or 40 CFR 302 occurs during a 24 hour period, the permittee is required to notify EPD at (404) 656-4863 or (800) 241-4113 and the National Response Center (NRC) at (800) 424-8802 in accordance with the requirements of Georgia's Oil or Hazardous Material Spills or Releases Act (O.C.G.A. §§12-14-2, et seq.), 40 CFR 117 and 40 CFR 302 as soon as he/she has knowledge of the discharge.

This permit does not authorize the discharge of hazardous substances or oil resulting from an onsite spill.

# C. Discharges into, or within One Mile Upstream of and within the Same Watershed as, Any Portion of a Biota Impaired Stream Segment.

Any permittee who intends to obtain coverage under this permit for stormwater discharges associated with construction activity into an Impaired Stream Segment, or within one (1) linear mile upstream of and within the same watershed as, any portion of an Impaired Stream Segment identified as "not supporting" its designated use(s), as shown on Georgia's most current "305(b)/303(d) List Documents (Approved)" at the time of NOI submittal, must satisfy the requirements of Part III.C. of this permit if the Impaired Stream Segment has been listed for criteria violated/cause, "Bio F" (Impaired Fish Community) and/or "Bio M" (Impaired Macroinvertebrate Community), within Category 4a, 4b or 5, and the potential cause is either "NP" (nonpoint source) or "UR" (urban runoff). Those discharges that are located within one (1) linear mile of an Impaired Stream Segment, but are not located within the watershed of any portion of that stream segment, are excluded from this requirement. Georgia's "305(b)/303(d) List Documents (Approved)" can be viewed on the EPD website.

1. If a Total Maximum Daily Load (TMDL) Implementation Plan for sediment has been finalized at least six (6) months prior to the permittee's submittal of the NOI, the Erosion, Sedimentation and Pollution Control Plan (Plan) must address any site-specific conditions or requirements included in the TMDL Implementation Plan that are applicable to the permittee's discharge(s) to the Impaired Stream Segment within the timeframe specified in the TMDL Implementation Plan establishes a specific numeric wasteload allocation that applies to a permittee's discharge(s) to the Impaired Stream Segment, then the permittee must incorporate that allocation into the Erosion, Sedimentation and Pollution

Control Plan and implement all necessary measures to meet that allocation. A list of TMDL Implementation Plans can be viewed on the EPD website.

- 2. In order to ensure that the permittee's discharge(s) do not cause or contribute to a violation of State water quality standards, the Plan must include at least four (4) of the following best management practices (BMPs) for those areas of the site which discharge into or within one (1) linear mile upstream and within the same watershed as the Impaired Stream Segment:
  - a. During all construction activities as defined in this permit, double the width of the 25 foot undisturbed vegetated buffer along all State waters requiring a buffer and the 50 foot undisturbed vegetated buffer along all State waters classified as "trout streams" requiring a buffer. During construction activities, EPD will not grant variances to any such buffers that are increased in width pursuant to this section.
  - b. Increase all temporary sediment basins and retrofitted stormwater management basins to provide sediment storage of at least 3600 cubic feet (134 cubic yards) per acre drained.
  - c. Use baffles in all temporary sediment basins and retrofitted stormwater management basins to at least double the conventional flow path length to the outlet structure.
  - d. A large sign (minimum 4 feet x 8 feet) must be posted on site by the actual start date of construction. The sign must be visible from a public roadway. The sign must identify the following: (1) the construction site, (2) the permittee(s), (3) the contact person(s) along with their telephone number(s), and (4) the permittee-hosted website where the Plan can be viewed. The permittee-hosted website where the Plan can be viewed must be provided on the submitted NOI. The sign must remain on site and the Plan must be available on the provided website until a NOT has been submitted.
  - e. Use flocculants or coagulants and/or mulch to stabilize all areas left disturbed for more than seven (7) calendar days in accordance with Part III.D.1. of this permit.
  - f. Conduct turbidity sampling after every rain event of 0.5 inch or greater within any 24 hour period, recognizing the exceptions specified in Part IV.D.6.d. of this permit.
  - g. Comply with the applicable end-of-pipe turbidity effluent limit, without the "BMP defense" as provided for in O.C.G.A. 12-7-6(a)(1).
  - h. Reduce the total planned site disturbance to less than 50% impervious surfaces (excluding any State-mandated buffer areas from such calculations). All calculations must be included on the Plan.
  - i. Limit the amount of disturbed area at any one time to no greater than 25 acres or 50% of the total planned site, whichever is less. All calculations must be included on the Plan.

- j. Use "Dirt II" techniques available on the EPD website, to model and manage all construction stormwater runoff (including sheet flow). All calculations must be included on the Plan.
- k. Add appropriate organic soil amendments (e.g., compost) and conduct pre- and post-construction soil sampling to a depth of six (6) inches to document improved levels of soil carbon after final stabilization of the construction site.
- l. Use mulch filter berms, in addition to a silt fence, on the site perimeter wherever construction stormwater (including sheet flow) may be discharged. Mulch filter berms cannot be placed in waterways or areas of concentrated flow.
- m. Use appropriate erosion control slope stabilization instead of concrete in all construction stormwater ditches and storm drainages designed for a 25 year, 24 hour rainfall event.
- n. Use flocculants or coagulants under a passive dosing method (e.g., flocculant blocks) within all construction stormwater ditches and storm drainages that feed into temporary sediment basins and retrofitted management basins.
- o. Install sod for a minimum 20 foot width (in lieu of seeding) after final grade has been achieved, along the site perimeter wherever construction stormwater (including sheet flow) may be discharged.
- p. Conduct soil tests to identify and to implement site-specific fertilizer needs.
- q. Certified personnel shall conduct inspections at least once every seven (7) calendar days and within 24 hours of the end of the storm that is 0.5 inches rainfall or greater in accordance with Part IV.D.4.a.(3).(a)–(c) of this permit.
- r. Apply the appropriate compost blankets (minimum depth 1.5 inches) to protect soil surfaces until vegetation is established during the final stabilization phase of the construction activity.
- s. Use alternative BMPs whose performance has been documented to be superior to conventional BMPs as certified by a Design Professional (unless disapproved by EPD or the Georgia Soil and Water Conservation Commission).
- t. Limit the total planned site disturbance to less than 15% impervious surfaces (excluding any State-mandated buffer areas from such calculations). All calculations must be included on the Plan.
- u. Conduct inspections during the intermediate grading and drainage BMP phase and during the final BMP phase of the project by the design professional who prepared the Plan in accordance with Part IV.A.5. of the permit.

v. Install Post Construction BMPs (e.g., runoff reduction BMPs) which remove 80% TSS as outlined in the Georgia Stormwater Management Manual known as the Blue Book or an equivalent or more stringent design manual.

#### D. Management Practices and Permit Violations.

- 1. Best management practices, as set forth in this permit, are required for all construction activities, and must be implemented in accordance with the design specifications contained in the "Manual for Erosion and Sediment Control in Georgia" (Manual) published by the Georgia Soil and Water Conservation Commission as of January 1 of the year in which the land-disturbing activity was permitted to prevent or reduce the pollution of waters of Georgia. Proper design, installation, and maintenance of best management practices shall constitute a complete defense to any action by the Director or to any other allegation of noncompliance with Part III.D.4. and Part III.D.5.
- 2. Except as required to install the initial sediment storage requirements and perimeter control BMPs as described in Part IV.D.3., the initial sediment storage requirements and perimeter control BMPs must be installed and implemented prior to conducting any other construction activities (e.g., clearing, grubbing and grading) within the construction site or when applicable, within phased sub-parts, sections or segments of the construction site. Failure to comply shall constitute a violation of this permit for each day on which construction activities occur. The design professional who prepared the Plan must inspect the initial sediment storage requirements and perimeter control BMPs in accordance with Part IV.A.5. within seven (7) days after installation.
- 3. Failure to properly design, install, or maintain best management practices shall constitute a violation of this permit for each day on which such failure occurs. BMP maintenance as a result of the permittee's routine inspections shall not be considered a violation for the purposes of this paragraph. If during the course of the permittee's routine inspection BMP failures are observed which have resulted in sediment deposition into waters of the State, the permittee shall correct the BMP failures and shall submit a summary of the violations to EPD in accordance with Part V.A.2. of this permit.
- 4. A discharge of stormwater runoff from disturbed areas where best management practices have not been properly designed, installed, and maintained shall constitute a separate violation for each day on which such discharge results in the turbidity of receiving water(s) being increased by more than ten (10) nephelometric turbidity units for waters classified as trout streams or more than twenty-five (25) nephelometric turbidity units for waters supporting warm water fisheries, regardless of a permittee's certification under Part II.B.1.i.
- 5. When the permittee has elected to sample outfall(s), the discharge of stormwater runoff from disturbed areas where best management practices have not been properly designed, installed, and maintained shall constitute a separate violation for each day on which such condition results in the turbidity of the discharge exceeding the value selected from Appendix B applicable to the

construction site. As set forth therein, the nephelometric turbidity unit (NTU) value shall be selected from Appendix B based upon the size of the construction site, the surface water drainage area and whether the receiving water(s) supports warm water fisheries or is a trout stream as indicated in the Rules and Regulations for Water Quality Control, Chapter 391-3-6.

- 6. Whenever a permittee finds that a BMP has failed or is deficient (beyond routine maintenance) and has resulted in sediment deposition into waters of the State, the permittee shall immediately take all reasonable steps to address the condition, including cleaning up any contaminated surfaces so the material will not discharge in subsequent storm events. The permittee shall submit a summary of the violations to EPD in accordance with Part V.A.2. of this permit and shall correct such BMP as follows:
  - a. When the repair does not require a new or replacement BMP or significant repair, the BMP failure or deficiency must be repaired within two (2) business days from the time of discovery;
  - b. When the repair requires a new or replacement BMP or significant repair, the installation of the new or modified BMP must be completed and the BMP must be operational by no later than seven (7) days from the time of discovery. If it is infeasible to complete the installation or repair within seven (7) days, the permittee must document why it is infeasible to complete the installation or repair within the seven (7) day timeframe and document the schedule for installing or repairing the BMPs and making the BMPs operational as soon as feasible after the seven (7) day timeframe.

#### Part IV. EROSION, SEDIMENTATION AND POLLUTION CONTROL PLAN

A site-specific Erosion, Sedimentation and Pollution Control Plan (Plan) shall be designed, installed and maintained for the entire construction activity covered by this permit. The Erosion, Sedimentation and Pollution Control Plan must be prepared by a design professional as defined by this permit. All persons involved in Plan preparation shall have completed the appropriate certification course, pursuant to O.C.G.A. 12-7-19(b), approved by the Georgia Soil and Water Conservation Commission. The design professional preparing the Plan must include and sign the following certification in the Plan:

"I certify that the permittee's Erosion, Sedimentation and Pollution Control Plan provides for an appropriate and comprehensive system of best management practices required by the Georgia Water Quality Control Act and the document "Manual for Erosion and Sediment Control in Georgia" (Manual) published by the Georgia Soil and Water Conservation Commission as of January 1 of the year in which the land-disturbing activity was permitted, provides for the sampling of the receiving water(s) or the sampling of the stormwater outfalls and that the designed system of best management practices and sampling methods is expected to meet the requirements contained in the General NPDES Permit No. GAR100002."

The Plan shall include any additional certifications regarding the design professional's site visit in accordance with the Rules for Erosion and Sedimentation Control promulgated by the Board of Natural Resources;

"I certify under penalty of law that this Plan was prepared after a site visit to the locations described herein by myself or my authorized agent, under my supervision."

The Plan shall include, as a minimum, best management practices, including sound conservation and engineering practices to prevent and minimize erosion and resultant sedimentation, which are consistent with, and no less stringent than, those practices contained in the "Manual for Erosion and Sediment Control in Georgia" (Manual) published by the Georgia Soil and Water Conservation Commission as of January 1 of the year in which the land-disturbing activity was permitted and O.C.G.A. 12-7-6, as well as the following:

- (i). Except as provided in Part IV.(iii). below, no construction activities shall be conducted within a 25 foot buffer along the banks of all State waters, as measured horizontally from the point where vegetation has been wrested by normal stream flow or wave action, except where the Director has determined to allow a variance that is at least as protective of natural resources and the environment in accordance with the provisions of O.C.G.A. 12-7-6, or where a drainage structure or a roadway drainage structure must be constructed, provided that adequate erosion control measures are incorporated in the project plans and specifications and are implemented, or along any ephemeral stream, or where bulkheads and seawalls must be constructed to prevent the erosion of the shoreline on Lake Oconee and Lake Sinclair. The buffer shall not apply to the following activities provided that adequate erosion control measures are incorporated into the project plans and specifications and are implemented:
- (1) public drinking water system reservoirs;
- (2) fences;
- (3) stream crossings for water lines and sewer lines, provided that the stream crossings occur at an angle, as measured from the point of crossing, within 25 degrees of perpendicular to the stream and cause a width of disturbance of not more than 50 feet within the buffer, and native riparian vegetation is re-established in any bare or disturbed areas within the buffer;
- (4) stream crossings for any utility lines of any electric membership corporation or municipal electrical system or any public utility under the regulatory jurisdiction of the Public Service Commission, any utility under the regulatory jurisdiction of the Federal Energy Regulatory Commission, any cable television system as defined in Code Section 36-18-1, or any agency or instrumentality of the United States engaged in the generation, transmission or distribution of power, provided that: (a) the stream crossings occur at an angle, as measured from the point of crossing, within 25 degrees of perpendicular to the stream and cause a width of disturbance of not more than 50 feet within the buffer, (b) native riparian vegetation is re-established in any bare or disturbed areas within the buffer and (c) the entity is not a secondary permittee for a project located within a common development or sale under this permit;
- (5) stream crossings for aerial utility lines, provided that: (a) the new utility line right-of-way width does not exceed 200 linear feet, (b) utility lines are routed and constructed so as to

- minimize the number of stream crossings and disturbances to the buffer, (c) only trees and tree debris are removed from within the buffer resulting in only minor soil erosion (i.e., disturbance to underlying vegetation is minimized), and (d) native riparian vegetation is reestablished in any bare or disturbed areas within the buffer. The Plan shall include a description of the stream crossings with details of the buffer disturbance including area and length of buffer disturbance, estimated length of time of buffer disturbance, and justification;
- (6) right-of-way posts, guy-wires, anchors, survey markers and the replacement or maintenance of existing utility structures within the current right-of-way undertaken or financed in whole or in part by the Department of Transportation, the Georgia Highway Authority or the State Road and Tollway Authority or undertaken by any county or municipality, provided that: (a) the area of land disturbance does not exceed 100 square feet per structure, (b) the area of buffer vegetation to be cut (not grubbed) does not exceed 1,000 square feet per structure, (c) native riparian vegetation is re-established in any bare or disturbed areas within the buffer and (d) the entity is not a secondary permittee for a project located within a common development or sale under this permit; and
- (7) right-of-way posts, guy-wires, anchors, survey markers and the replacement or maintenance of existing utility structures within the current right-of-way undertaken by any electric membership corporation or municipal electrical system or any public utility under the regulatory jurisdiction of the Public Service Commission, any utility under the regulatory jurisdiction of the Federal Energy Regulatory Commission, any cable television system as defined in Code Section 36-18-1, or any agency or instrumentality of the United States engaged in the generation, transmission or distribution of power, provided that: (a) the area of land disturbance does not exceed 100 square feet per structure, (b) the area of buffer vegetation to be cut (not grubbed) does not exceed 1,000 square feet per structure, (c) native riparian vegetation is re-established in any bare or disturbed areas within the buffer and (d) the entity is not a secondary permittee for a project located within a common development or sale under this permit.
- (ii). No construction activities shall be conducted within a 50 foot buffer, as measured horizontally from the point where vegetation has been wrested by normal stream flow or wave action, along the banks of any State waters classified as 'trout streams' except when approval is granted by the Director for alternate buffer requirements in accordance with the provisions of O.C.G.A. 12-7-6, or where a roadway drainage structure must be constructed; provided, however, that small springs and streams classified as 'trout streams' which discharge an average annual flow of 25 gallons per minute or less shall have a 25 foot buffer or they may be piped, at the discretion of the permittee, pursuant to the terms of a rule providing for a general variance promulgated by the Board of Natural Resources including notification of such to EPD and the Local Issuing Authority of the location and extent of the piping and prescribed methodology for minimizing the impact of such piping and for measuring the volume of water discharged by the stream. Any such pipe must stop short of the downstream permittee's property, and the permittee must comply with the buffer requirement for any adjacent trout streams. The buffer shall not apply to the following activities provided that adequate erosion control measures are incorporated into the project plans and specifications and are implemented:
- (1) public drinking water system reservoirs;

- (2) fences;
- (3) stream crossings for water lines and sewer lines, provided that the stream crossings occur at an angle, as measured from the point of crossing, within 25 degrees of perpendicular to the stream and cause a width of disturbance of not more than 50 feet within the buffer, and native riparian vegetation is re-established in any bare or disturbed areas within the buffer;
- (4) stream crossings for any utility lines of any electric membership corporation or municipal electrical system or any public utility under the regulatory jurisdiction of the Public Service Commission, any utility under the regulatory jurisdiction of the Federal Energy Regulatory Commission, any cable television system as defined in Code Section 36-18-1, or any agency or instrumentality of the United States engaged in the generation, transmission or distribution of power, provided that: (a) the stream crossings occur at an angle, as measured from the point of crossing, within 25 degrees of perpendicular to the stream and cause a width of disturbance of not more than 50 feet within the buffer, (b) native riparian vegetation is re-established in any bare or disturbed areas within the buffer and (c) the entity is not a secondary permittee for a project located within a common development or sale under this permit;
- (5) stream crossings for aerial utility lines, provided that: (a) the new utility line right-of-way width does not exceed 200 linear feet, (b) utility lines are routed and constructed so as to minimize the number of stream crossings and disturbances to the buffer, (c) only trees and tree debris are removed from within the buffer resulting in only minor soil erosion (i.e., disturbance to underlying vegetation is minimized), and (d) native riparian vegetation is reestablished in any bare or disturbed areas within the buffer. The Plan shall include a description of the stream crossings with details of the buffer disturbance including area and length of buffer disturbance, estimated length of time of buffer disturbance, and justification;
- (6) right-of-way posts, guy-wires, anchors, survey markers and the replacement or maintenance of existing utility structures within the right-of-way undertaken or financed in whole or in part by the Department of Transportation, the Georgia Highway Authority or the State Road and Tollway Authority or undertaken by any county or municipality, provided that: (a) the area of land disturbance does not exceed 100 square feet per structure, (b) the area of buffer vegetation to be cut (not grubbed) does not exceed 1,000 square feet per structure, (c) native riparian vegetation is re-established in any bare or disturbed areas within the buffer and (d) the entity is not a secondary permittee for a project located within a common development or sale under this permit; and
- (7) right-of-way posts, guy-wires, anchors, survey markers and the replacement or maintenance of existing utility structures within the current right-of-way undertaken by any electric membership corporation or municipal electrical system or any public utility under the regulatory jurisdiction of the Public Service Commission, any utility under the regulatory jurisdiction of the Federal Energy Regulatory Commission, any cable television system as defined in Code Section 36-18-1, or any agency or instrumentality of the United States engaged in the generation, transmission or distribution of power, provided that: (a) the area of land disturbance does not exceed 100 square feet per structure, (b) the area of buffer vegetation to be cut (not grubbed) does not exceed 1,000 square feet per structure, (c) native riparian vegetation is re-established in any bare or disturbed areas within the buffer and (d) the entity is not a secondary permittee for a project located within a common development or sale under this permit.

- (iii). Except as provided in Part IV(iv) below, no construction activities shall be conducted within a 25 foot buffer along coastal marshlands, as measured horizontally from the coastal marshland-upland interface, as determined in accordance with Part 4 of Article 4 of Chapter 5 of Title 12, the Coastal Marshlands Protection Act of 1970, and the rules and regulations promulgated thereunder, except where the Director determines to allow a variance that is at least as protective of natural resources and the environment in accordance with the provisions of O.C.G.A. 12-7-6, or where otherwise allowed by the Director pursuant to Code Section 12-2-8, or where an alteration within the buffer area has been authorized pursuant to Code Section 12-5-286, or for maintenance of any currently serviceable structure, landscaping, or hardscaping, including bridges, roads, parking lots, golf courses, golf cart paths, retaining walls, bulkheads, and patios, provided that adequate erosion control measures are incorporated into the project plans and specifications and such measures are fully implemented, or where a drainage structure or roadway drainage structure is constructed or maintained, provided that adequate erosion control measures are incorporated into the project plans and specifications and such measures are fully implemented, or on the landward side of any currently serviceable shoreline stabilization structure, or for the maintenance of any manmade stormwater detention basin, golf course pond, or impoundment that is located entirely within the property of a single individual, partnership, or corporation, provided that adequate erosion control measures are incorporated into the project plans and specifications and such measures are fully implemented. The buffer shall not apply to the following activities provided that adequate erosion control measures are incorporated into the project plans and specifications and such measures are fully implemented:
  - (1) Public drinking water system reservoirs;
  - (2) Crossings for utility lines that cause a width of disturbance of not more than 50 feet within the buffer;
  - (3) Any land-disturbing activity conducted pursuant to and in compliance with a valid and effective land-disturbing permit issued subsequent to April 22, 2014, and prior to December 31, 2015;
  - (4) Any lot for which the preliminary plat has been approved prior to December 31, 2015 if roadways, bridges, or water and sewer lines have been extended to such lot prior to the effective date of this Act and if the requirement to maintain a 25 foot buffer would consume at least 18 percent of the high ground of the platted lot otherwise available for development;
  - (5) Fences:
  - (6) Crossings for aerial utility lines, provided that: (a) the new utility line right-of-way width does not exceed 200 linear feet, (b) utility lines are routed and constructed so as to minimize the number of crossings and disturbances to the buffer, (c) only trees and tree debris are removed from within the buffer resulting in only minor soil erosion (i.e., disturbance to underlying vegetation is minimized), and (d) vegetation is re-established in any bare or disturbed areas within the buffer. The Plan shall include a description of the crossings with details of the buffer disturbance including area and length of buffer disturbance, estimated length of time of buffer disturbance, and justification;
  - (7) Right-of-way posts, guy wires, anchors, survey markers and the replacement and maintenance of existing utility structures within the current right-of-way undertaken or

- financed in whole or in part by the Department of Transportation, the Georgia Highway Authority or the State Road and Tollway Authority or undertaken by any county or municipality, provided that: (a) the area of land disturbance does not exceed 100 square feet per structure, (b) the area of buffer vegetation to be cut (not grubbed) does not exceed 1,000 square feet per structure, (c) vegetation is re-established in any bare or disturbed areas within the buffer and (d) the entity is not a secondary permittee for a project located within a common development or sale under this permit; and
- (8) Right-of-way posts, guy wires, anchors, survey markers and the replacement and maintenance of existing utility structures within the current right-of-way by any electric membership corporation or municipal electrical system or any public utility under the regulator jurisdiction of the Public Service Commission, any utility under the regulatory jurisdiction of the Federal Energy Regulatory Commission, any cable television system as defined in Code Section 36-18-1, or any agency or instrumentality of the United States engaged in the generation, transmission or distribution of power, provided that (a) the area of land disturbance does not exceed 100 square feet per structure, (b) the area of buffer vegetation to be cut (not grubbed) does not exceed 1,000 square feet per structure, (c) vegetation is re-established in any bare or disturbed areas within the buffer and (d) the entity is not a secondary permittee for a project located within a common development or sale under this permit.
- (iv). Except as provided above, for buffers required pursuant to Part IV.(i). and (ii) and (iii), no construction activities shall be conducted within a buffer and a buffer shall remain in its natural, undisturbed, state of vegetation until all land-disturbing activities on the construction site are completed. During coverage under this permit, a buffer cannot be thinned or trimmed of vegetation and a protective vegetative cover must remain to protect water quality and aquatic habitat and a natural canopy must be left in sufficient quantity to keep shade on the stream bed or marsh.

The Erosion, Sedimentation and Pollution Control Plan shall identify all potential sources of pollution which may reasonably be expected to affect the quality of stormwater discharges from the construction site. In addition, the Plan shall describe and the applicable permittee shall ensure the implementation of practices which will be used to reduce the pollutants in stormwater discharges associated with construction activity at the site and to assure compliance with the terms and conditions of this permit. The applicable permittee must implement and maintain the provisions of the Plan required under this part as a condition of this permit.

Except as provided in Part IV.A.2., a single Erosion, Sedimentation and Pollution Control Plan must be prepared by the primary permittee for the infrastructure construction project.

### A. Deadlines for Plan Preparation and Compliance.

- 1. Except as provided in Part IV.A.2.and Part IV.A.6., the Erosion, Sedimentation and Pollution Control Plan shall be completed prior to submitting the NOI and prior to conducting any construction activity by any permittee.
- 2. For construction activities that began on or before the effective date of this permit and were subject to the regulations under the previous permit, the permittee(s) shall continue to operate under the existing Plan.
- 3. For construction activities that begin after the effective date of this permit, the primary permittee shall be required to prepare the Plan for that phase of the infrastructure development that corresponds with the NOI being submitted and the primary permittee(s) shall implement the Plan on or before the day construction activities begin.

#### 4. Additional Plan Submittals.

- a. For all projects identified under Part I.C.1.b., in a jurisdiction where there is no certified Local Issuing Authority regulating that project, a single copy of the Plan must be submitted to the EPD Watershed Protection Branch and a second copy of the Plan must be submitted to the appropriate EPD District Office prior to or concurrent with the NOI submittal. The second copy of the Plan must be submitted electronically as a Portable Document Format (PDF) file through the electronic submittal service provided by EPD, or by return receipt certified mail or similar service as a PDF on CD-ROM or other storage device to the appropriate EPD District Office. The permittee shall retain a copy of the proof of the submittal at the construction site or the proof of submittal shall be readily available at a designated alternative location from commencement of construction until such a time as a Notice of Termination (NOT) is submitted in accordance with Part VI. The EPD Watershed Protection Branch will review Plans for deficiencies using the applicable Erosion, Sedimentation and Pollution Control Plan Checklist established by the Georgia Soil and Water Conservation Commission as of January 1 of the year in which the land-disturbing activity was permitted
- b. For all projects where the construction activity as indicated on the existing NOI has changed, the amended Plans must be submitted in accordance with Part IV.A.4.a. In addition, the permittee must submit a modification NOI in accordance with Part II.
- 5. For infrastructure projects that begin construction activity after the effective date of this permit, the primary permittee must retain the design professional who prepared the Erosion, Sedimentation and Pollution Control Plan, or an alternative design professional approved by EPD in writing, to inspect the installation of the initial sediment storage requirements and perimeter control BMPs within seven (7) days after installation. Alternatively, for linear infrastructure projects, the primary permittee must retain the design professional who prepared the Erosion, Sedimentation and Pollution Control Plan, or an alternative design professional approved by EPD in writing, to inspect (a) the installation of the sediment storage requirements

and perimeter control BMPs for the "initial segment" of the linear infrastructure project and (b) all sediment basins within the entire linear infrastructure project within seven (7) days after installation. For the purposes of the specific requirements in Part IV.A.5., the disturbed acreage of the "initial segment" of a linear infrastructure project must be equal to or greater than 10% of the total estimated disturbed acreage for the linear infrastructure project but not less than one (1) acre. The design professional shall determine if these BMPs have been installed and are being maintained as designed. The design professional shall report the results of the inspection to the primary permittee within seven (7) days and the permittee must correct all deficiencies within two (2) business days of receipt of the inspection report from the design professional unless weather related site conditions are such that additional time is required.

6. For storm- or emergency-related repair work, the permittee shall implement appropriate BMPs and certified personnel (provided by the primary permittee) shall inspect at least once every seven (7) calendar days and within 24 hours of the end of a storm that is 0.5 inches rainfall or greater. If the storm- or emergency-related repair work will not be completed within sixty (60) days of commencement of construction activity, a single copy of the Plan shall be submitted to EPD and the permittee shall comply with all requirements of this permit on the sixty-first (61st) day.

#### B. Signature and Plan Review.

- 1. The Erosion, Sedimentation and Pollution Control Plan shall be signed in accordance with Part IV., and be retained on the site (or, if not possible, at a readily accessible location) which generates the stormwater discharge in accordance with Part IV.F. of this permit.
- 2. The primary permittee shall make Plans available upon request to the EPD; to designated officials of the local government reviewing soil Erosion, Sedimentation and Pollution Control Plans, grading plans, or stormwater management plans; or in the case of a stormwater discharge associated with construction activity which discharges through a municipal separate storm sewer system with an NPDES permit, to the local government operating the municipal separate storm sewer system.
- 3. EPD may notify the primary permittee at any time that the Plan does not meet one or more of the minimum requirements of this Part. Within seven (7) days of such notification (or as otherwise provided by EPD), the primary permittee shall make the required changes to the Plan and shall submit to EPD either the amended Plan or a written certification that the requested changes have been made.
- **C. Keeping Plans Current.** The primary permittee(s) shall amend their Plan whenever there is a change in design, construction, operation, or maintenance, which has a significant effect on BMPs with a hydraulic component (i.e., those BMPs where the design is based upon rainfall intensity, duration and return frequency of storms) or if the Plan proves to be ineffective in eliminating or significantly minimizing pollutants from sources identified under Part IV.D.3. of this permit. Amendments to the Plan must be certified by a design professional as provided in this permit.

- **D. Contents of Plan.** The Erosion, Sedimentation and Pollution Control Plan shall include, as a minimum, best management practices, including sound conservation and engineering practices to prevent and minimize erosion and resultant sedimentation, which are consistent with, and no less stringent than, those practices contained in the "Manual for Erosion and Sediment Control in Georgia" (Manual) published by the Georgia Soil and Water Conservation Commission as of January 1 of the year in which the land-disturbing activity was permitted, as well as the following:
- 1. Checklist. Each plan shall include a completed Erosion, Sedimentation and Pollution Control Plan Checklist established by the Georgia Soil and Water Conservation Commission (GSWCC) as of January 1 of the year in which the land-disturbing activity was permitted and amendments to the applicable Checklist as approved by the GSWCC up until the date of the NOI submittal. The applicable checklists are available on the GSWCC website.
- **2. Site description.** Each site-specific Plan shall provide a description of pollutant sources and other information as indicated:
  - a. A description of the nature of the construction activity;
  - b. A detailed description and chart or timeline of the intended sequence of major activities which disturb soils for major portions of the site (i.e., initial sediment storage requirements and perimeter BMPs, clearing and grubbing activities, excavation activities, grading activities, infrastructure activities, immediate and final stabilization activities);
  - c. Estimates of the total area of the site and the total area of the site that is expected to be disturbed by excavation, grading, or other activities;
  - d. An estimate of the runoff coefficient or peak discharge flow of the site prior to the construction activities and after construction activities are completed and existing data describing the soil or the quality of any discharge from the site;
  - e. A site-specific map or series of drawings indicating drainage patterns and approximate slopes anticipated after major grading activities, areas of soil disturbance, an outline of areas which are not to be disturbed, the location of major structural and nonstructural controls identified in the Plan, the location of areas where stabilization practices are expected to occur, surface waters (including wetlands), and locations where stormwater is discharged to a surface water; and
  - f. Identify the receiving water(s) and areal extent of wetland acreage at the site;
- **3. Controls.** Each Plan shall include a description of appropriate controls and measures that will be implemented at the construction site including: (1) initial sediment storage requirements and perimeter control BMPs, (2) intermediate grading and drainage BMPs, and (3) final BMPs. For construction sites where there will be no mass grading and the initial sediment storage

requirements and perimeter control BMPs, intermediate grading and drainage BMPs, and final BMPs are the same, the Plan may combine all of the BMPs into a single phase Plan. The Plan will include appropriate staging and access requirements for construction equipment. The Plan will clearly describe for each major activity identified in Part IV.D.2.b., appropriate control measures and the timing during the construction process that the measures will be implemented. The primary permittee is encouraged to utilize the document, Developing Your Stormwater Pollution Prevention Plan: A Guide for Construction Sites, EPA 833-R-060-04, May 2007, when preparing the Plan. The description and implementation of controls shall address the following minimum components:

#### a. Erosion and sediment controls.

- (1). Stabilization measures. A description of interim and permanent stabilization measures, including site-specific scheduling of the implementation of the measures. Site plans should ensure that existing vegetation is preserved and that disturbed portions of the site are stabilized. Stabilization measures may include: temporary seeding, permanent seeding, mulching, geotextiles, sod stabilization, vegetative buffer strips, protection of trees, preservation of mature vegetation, and other appropriate measures. A record of the dates when major grading activities occur, when construction activities temporarily or permanently cease on a portion of the site, and when stabilization measures are initiated shall be included in the Plan. Except as provided in paragraphs IV.D.3.(a).(1).(a). below, stabilization measures shall be initiated as soon as practicable in portions of the site where construction activities have temporarily or permanently ceased, but in no case more than 14 days after the construction activity in that portion of the site has temporarily or permanently ceased.
  - (a). Where the initiation of stabilization measures by the 14th day after construction activity temporarily or permanently cease is precluded by snow cover or other adverse weather conditions, stabilization measures shall be initiated as soon as practicable.
- (2). Structural practices. A description of structural practices to divert flows from exposed soils, store flows or otherwise limit runoff and the discharge of pollutants from exposed areas of the site to the degree attainable. Such practices may include silt fences, earth dikes, drainage swales, sediment traps, check dams, subsurface drains, pipe slope drains, level spreaders, storm drain inlet protection, rock outlet protection, reinforced soil retaining systems, gabions, and temporary or permanent sediment basins. Structural practices should be placed on upland soils to the degree attainable. The installation of these devices may be subject to Section 404 of the CWA.
- (3). Sediment basins. For common drainage locations a temporary (or permanent) sediment basin providing at least 1800 cubic feet (67 cubic yards) of storage per acre drained, or equivalent control measures, shall be provided until final

stabilization of the site. The 1800 cubic feet (67 cubic yards) of storage area per acre drained does not apply to flows from off-site areas and flows from on-site areas that are either undisturbed or have undergone final stabilization where such flows are diverted around both the disturbed area and the sediment basin. For drainage locations where a temporary sediment basin providing at least 1800 cubic feet (67 cubic yards) of storage per acre drained, or equivalent controls is not attainable, sediment traps, silt fences, wood mulch berms or equivalent sediment controls are required for all side slope and down slope boundaries of the construction area. When the sediment fills to a volume at most of 22 cubic yards per acre for each acre of drainage area, the sediment shall be removed to restore the original design volume. This sediment must be properly disposed. Sediment basins may not be feasible at some construction sites. Careful consideration must be used to determine when a sediment basin cannot be used and/or when 67 cubic yards of storage per acre drained is not attainable and a written justification explaining the decision(s) must be included in the Plan. Perennial and intermittent waters of the State shall not be used for temporary or permanent sediment detention.

When discharging from sediment basins and impoundments, permittees are required to utilize outlet structures that withdraw water from the surface, unless infeasible. If outlet structures that withdraw water from the surface are not feasible, a written justification explaining this decision must be included in the Plan. Outlet structures that withdraw water from the surface are temporary BMPs and must be removed prior to submitting Notice of Termination. For construction activities where the NOI was submitted prior to January 1, 2014, this requirement of the permit is not applicable.

- (4). Alternative BMPs. The use of alternative BMPs whose performance has been documented to be equivalent or superior to conventional BMPs as certified by a Design Professional may be allowed (unless disapproved by EPD or the Georgia Soil and Water Conservation Commission).
- (5). High performance BMPs. The use of infiltration trenches, seep berms, sand filters, dry wells, flocculants or coagulants, etc. for minimizing point source discharges except for large rainfall events is encouraged.
- b. Stormwater management. A description of measures that will be installed during the construction process to control pollutants in stormwater discharges that will occur after construction operations have been completed. Structural measures should be placed on upland soils to the degree attainable. The installation of these devices may be subject to Section 404 of the CWA. This permit only addresses the installation of stormwater management measures, and not the ultimate operation and maintenance of such structures after the construction activities have been completed and the site has undergone final stabilization. Operators are only responsible for the installation and maintenance of stormwater management measures prior to final stabilization of the site, and are not

responsible for maintenance after stormwater discharges associated with construction activity have been eliminated from the site.

- (1). Such practices may include: stormwater detention structures (including wet ponds); stormwater retention structures; flow attenuation by use of open vegetated swales and natural depressions; infiltration of runoff on-site; and sequential systems (which combine several practices). The Plan shall include an explanation of the technical basis used to select the practices to control pollution where flows exceed pre-development levels.
- (2). Velocity dissipation devices shall be placed at discharge locations and along the length of any outfall channel for the purpose of providing a non-erosive velocity flow from the structure to a water course so that the natural physical and biological characteristics and functions are maintained and protected (e.g., no significant changes in the hydrological regime of the receiving water(s)).
- (3). Installation and use of green infrastructure approaches and practices that mimic natural processes and direct stormwater where it can be infiltrated, evapotranspirated or re-used with significant utilization of soils and vegetation rather than traditional hardscape collection, conveyance and storage structures are encouraged to the maximum extent practicable. Green Infrastructure practices or approaches include permeable or porous paving, vegetated swales instead of curbs and gutters, green roofs, tree boxes, rain gardens, constructed wetlands, infiltration planters, vegetated median strips, protection and enhancement of riparian buffers and floodplains, and the overall reduction in site disturbance and impervious area. Design information on Green Infrastructure practices and other ways to manage stormwater can be found in the Georgia Stormwater Management Manual and the Coastal Stormwater Supplement. Additional information on Green Infrastructure can be found at the USEPA website.

#### c. Other controls.

- (1). Waste disposal. Locate waste collection areas away from streets, gutters, watercourses and storm drains. Waste collection areas, such as dumpsters, are often best located near construction site entrances to minimize traffic on disturbed soils. The Plan should include secondary containment around liquid waste collection areas to further minimize the likelihood of contaminated discharges. Solid materials, including building materials, shall not be discharged to waters of the State, except as authorized by a Section 404 permit.
- (2). For building materials, building products, construction wastes, trash, landscape materials, fertilizers, pesticides, herbicides, detergents, sanitary waste and other materials present on the site, provide cover (e.g. plastic sheeting, temporary roofs) to minimize the exposure of these products to precipitation and to stormwater, or a similarly effective means designed to minimize the discharge

of pollutants from these areas. Minimization of exposure is not required in cases where exposure to precipitation and to stormwater will not result in a discharge of pollutants, or where exposure of a specific material or product poses little risk to stormwater contamination (such as final products and materials intended for outdoor use).

- (3). Off-site vehicle tracking of dirt, soils, and sediments and the generation of dust shall be minimized or eliminated to the maximum extent practical. The Plan shall include the best management practice to be implemented at the site or construction activity.
- (4). Nothing in this permit relieves a permittee from any obligations to comply with all applicable State and/or local regulations of waste disposal, sanitary sewer, septic and petroleum storage systems.
- (5). The Plan shall include best management practices for the remediation of all petroleum spills and leaks as appropriate.
- (6). The Plan shall include best management practices for concrete washdown of tools, concrete mixer chutes, hoppers and the rear of vehicles. Washout of the drum at the construction site is prohibited. Additional information about best management practices for concrete washout is available at the USEPA website.
- (7). All permittees are required to minimize the discharge of pollutants from dewatering trenches and excavations. Discharges are prohibited unless managed by appropriate controls.

#### 4. Inspections.

#### a. Permittee requirements.

- (1). Each day when any type of construction activity has taken place at a primary permittee's site, certified personnel provided by the primary permittee shall inspect: (a) all areas at the primary permittee's site where petroleum products are stored, used, or handled for spills and leaks from vehicles and equipment and (b) all locations at the primary permittee's site where vehicles enter or exit the site for evidence of off-site sediment tracking. These inspections must be conducted until a Notice of Termination is submitted.
- (2). Measure and record rainfall within disturbed areas of the site that have not met final stabilization once every 24 hours except any non-working Saturday, non-working Sunday and non-working Federal holiday. The data collected for the purpose of compliance with this permit shall be representative of the monitored activity. Measurement of rainfall may be suspended if all areas of the site have

undergone final stabilization or established a crop of annual vegetation and a seeding of target perennials appropriate for the region.

- (3). Certified personnel (provided by the primary permittee) shall inspect the following at least once every fourteen (14) calendar days and within 24 hours of the end of a storm that is 0.5 inches rainfall or greater (unless such storm ends after 5:00 PM on any Friday or on any non-working Saturday, non-working Sunday or any non-working Federal holiday in which case the inspection shall be completed by the end of the next business day and/or working day, whichever occurs first): (a) disturbed areas of the primary permittee's construction site; (b) areas used by the primary permittee for storage of materials that are exposed to precipitation; and (c) structural control measures. Erosion and sediment control measures identified in the Plan applicable to the primary permittee's site shall be observed to ensure that they are operating correctly. Where discharge locations or points are accessible, they shall be inspected to ascertain whether erosion control measures are effective in preventing significant impacts to receiving water(s). For areas of a site that have undergone final stabilization or established a crop of annual vegetation and a seeding of target perennials appropriate for the region, the permittee must comply with Part IV.D.4.a.(4). These inspections must be conducted until a Notice of Termination is submitted.
- (4). Certified personnel (provided by the primary permittee) shall inspect at least once per month during the term of this permit (i.e., until a Notice of Termination is submitted to EPD) the areas of the site that have undergone final stabilization or established a crop of annual vegetation and a seeding of target perennials appropriate for the region. These areas shall be inspected for evidence of, or the potential for, pollutants entering the drainage system and the receiving water(s). Erosion and sediment control measures identified in the Plan shall be observed to ensure that they are operating correctly. Where discharge locations or points are accessible, they shall be inspected to ascertain whether erosion control measures are effective in preventing significant impacts to receiving water(s).
- (5). Based on the results of each inspection, the site description and the pollution prevention and control measures identified in the Erosion, Sedimentation and Pollution Control Plan, the Plan shall be revised as appropriate not later than seven (7) calendar days following each inspection. Implementation of such changes shall be made as soon as practical but in no case later than seven (7) calendar days following each inspection.
- (6). A report of each inspection that includes the name(s) of certified personnel making each inspection, the date(s) of each inspection, construction phase (i.e., initial, intermediate or final), major observations relating to the implementation of the Erosion, Sedimentation and Pollution Control Plan, and actions taken in accordance with Part IV.D.4.a.(5). of the permit shall be made and retained at the site or be readily available at a designated alternate location until the entire site or

that portion of a construction site that has been phased has undergone final stabilization and a Notice of Termination is submitted to EPD. Such reports shall be readily available by end of the second business day and/or working day and shall identify all incidents of best management practices that have not been properly installed and/or maintained as described in the Plan. Where the report does not identify any incidents, the inspection report shall contain a statement that the best management practices are in compliance with the Erosion, Sedimentation and Pollution Control Plan. The report shall be signed in accordance with Part V.G.2. of this permit.

- **5. Maintenance.** The Plan shall include a description of procedures to ensure the timely maintenance of vegetation, erosion and sediment control measures and other protective measures identified in the site plan.
- **6. Sampling Requirements.** This permit requires the monitoring of nephelometric turbidity in receiving water(s) or outfalls in accordance with this permit. The following procedures constitute EPD's guidelines for sampling turbidity.
  - a. Sampling Requirements shall include the following:
    - (1). A USGS topographic map, a topographic map or a drawing (referred to as a topographic map) that is a scale equal to or more detailed than a 1:24000 map showing the location of the infrastructure construction; (a) the location of all perennial and intermittent streams and other water bodies as shown on a USGS topographic map, and all other perennial and intermittent streams and other water bodies located during mandatory field verification, into which the stormwater is discharged and (b) the receiving water and/or outfall sampling locations for each representative stormwater outfall. When the permittee has chosen to use a USGS topographic map and the receiving water(s) is not shown on the USGS topographic map, the location of the receiving water(s) must be hand-drawn on the USGS topographic map from where the stormwater(s) enters the receiving water(s) to the point where the receiving water(s) combines with the first blue line stream shown on the USGS topographic map;
    - (2). A written narrative of site specific analytical methods used to collect and analyze the samples including quality control/quality assurance procedures. This narrative must include precise sampling methodology for each sampling location;
    - (3). When the permittee has determined that some or all outfalls will be sampled, a rationale must be included on the Plan for the NTU limit(s) selected from Appendix B. This rationale must include the size of the construction site, the calculation of the size of the surface water drainage area, and the type of receiving water(s) (i.e., trout stream or supporting warm water fisheries); and

- (4). Any additional information EPD determines necessary to be part of the Plan. EPD will provide written notice to the permittee of the information necessary and the time line for submittal.
- b. *Sample Type*. All sampling shall be collected by "grab samples" and the analysis of these samples must be conducted in accordance with methodology and test procedures established by 40 CFR Part 136 (unless other test procedures have been approved), the guidance document titled "NPDES Storm Water Sampling Guidance Document, EPA 833-B-92-001" and guidance documents that may be prepared by the EPD.
  - (1). Sample containers should be labeled prior to collecting the samples.
  - (2). Samples should be well mixed before transferring to a secondary container.
  - (3). Large mouth, well cleaned and rinsed glass or plastic jars should be used for collecting samples. The jars should be cleaned thoroughly to avoid contamination.
  - (4). Manual, automatic or rising stage sampling may be utilized. Samples required by this permit should be analyzed immediately, but in no case later than 48 hours after collection. However, samples from automatic samplers must be collected no later than the next business day after their accumulation, unless flow through automated analysis is utilized. If automatic sampling is utilized and the automatic sampler is not activated during the qualifying event, the permittee must utilize manual sampling or rising stage sampling during the next qualifying event. Dilution of samples is not required. Samples may be analyzed directly with a properly calibrated turbidimeter. Samples are not required to be cooled.
  - (5). Sampling and analysis of the receiving water(s) or outfalls beyond the minimum frequency stated in this permit must be reported to EPD as specified in Part IV.E.

#### c. Sampling Points.

(1). For construction activities the primary permittee must sample all perennial and intermittent streams and other water bodies shown on the USGS topographic map and all other field verified perennial and intermittent streams and other water bodies, or all outfalls into such streams and other water bodies, or a combination thereof. However, provided for in and in accordance with Part IV.D.6.c.(2). of this permit, primary permittees on an infrastructure construction project may sample the representative perennial and intermittent streams, other water bodies or outfalls, or a combination thereof. Samples taken for the purpose of compliance with this permit shall be representative of the monitored activity and representative of the water quality of the receiving water(s) and/or the stormwater outfalls using the following minimum guidelines:

- (a). The upstream sample for each receiving water(s) must be taken immediately upstream of the confluence of the first stormwater discharge from the permitted activity (i.e., the discharge farthest upstream at the site) but downstream of any other stormwater discharges not associated with the permitted activity. Where appropriate, several upstream samples from across the receiving water(s) may need to be taken and the arithmetic average of the turbidity of these samples used for the upstream turbidity value.
- (b). The downstream sample for each receiving water(s) must be taken downstream of the confluence of the last stormwater discharge from the permitted activity (i.e., the discharge farthest downstream at the site) but upstream of any other stormwater discharge not associated with the permitted activity. Where appropriate, several downstream samples from across the receiving water(s) may need to be taken and the arithmetic average of the turbidity of these samples used for the downstream turbidity value.
- (c). Ideally the samples should be taken from the horizontal and vertical center of the receiving water(s) or the stormwater outfall channel(s).
- (d). Care should be taken to avoid stirring the bottom sediments in the receiving water(s) or in the outfall stormwater channel.
- (e). The sampling container should be held so that the opening faces upstream.
- (f). The samples should be kept free from floating debris.
- (g). Permittees do not have to sample sheet flow that flows onto undisturbed natural areas or areas stabilized by the project. For purposes of this section, stabilized shall mean, for unpaved areas and areas not covered by permanent structures, 100% of the soil surface is uniformly covered in permanent vegetation with a density of 70% or greater, or landscaped according to the Plan (uniformly covered with landscaping materials in planned landscaped areas), or equivalent permanent stabilization measures as defined in the Manual (excluding a crop of annual vegetation and a seeding of target crop perennials appropriate for the region). For infrastructure construction projects on land used for agricultural or silvicultural purposes, final stabilization may be accomplished by stabilizing the disturbed land for its agricultural or silvicultural use.
- (h). All sampling pursuant to this permit must be done in such a way (including generally accepted sampling methods, locations, timing, and

frequency) as to accurately reflect whether stormwater runoff from the construction site is in compliance with the standard set forth in Parts III.D.3. or III.D.4., whichever is applicable.

- (2). For infrastructure construction projects, the permittee is not required to sample a perennial or intermittent stream or other water bodies (or the associated outfall, if applicable) if the design professional preparing the Plan certifies that an increase in the turbidity of a specific identified receiving water to be sampled will be representative of the increase in the turbidity of a specific identified unsampled receiving water. A written justification and detailed analysis shall be prepared by the design professional justifying such proposed sampling. A summary chart of the justification and analysis for the representative sampling must be included on the Plan. The justification and analysis shall include the location and description of the specified sampled and un-sampled receiving water and shall contain a detailed comparison and discussion of each such receiving water in the following areas:
  - (a). site land disturbances and characteristics;
  - (b). receiving water watershed sizes and characteristics; and
  - (c). site and watershed runoff characteristics utilizing the methods in Appendix A-1 (United States Department of Agriculture Soil Conservation Service's TR-55, Urban Hydrology for Small Watersheds) of the most recent version of the "Manual for Erosion and Sedimentation Control in Georgia" for the various precipitation events and any other such considerations necessary to show that the increase in the turbidity of a specific identified sampled receiving water will be representative of the increases in the turbidity of a specific identified un-sampled receiving waters.
- (3). For infrastructure construction projects, when the permittee determines that some receiving water(s) will not be sampled due to representative sampling, the design professional making this determination and preparing the Plan must include and sign the following certification in the Plan:

"I certify that the permittee's Erosion, Sedimentation and Pollution Control Plan provides for the monitoring of: (a) all perennial and intermittent streams and other water bodies shown on the USGS topographic map and all other field verified perennial and intermittent steams and other water bodies, or (b) where any such specific identified perennial or intermittent stream and other water body is not proposed to be sampled, I have determined in my professional judgment, utilizing the factors required in the

General NPDES Permit No. GAR100002, that the increase in the turbidity of each specific identified sampled receiving water will be representative of the increase in the turbidity of a specific identified un-sampled receiving water."

- (4). For infrastructure construction projects, if at any time during the life of the project a selected receiving water no longer represents another receiving water, then the permittee shall sample the latter receiving water until selection of an alternative representative receiving water.
- (5). For infrastructure construction projects, if at any time during the life of the project a receiving water is determined not to be represented as certified in the Plan, the permittee shall sample that receiving water until a Notice of Termination is submitted or until the applicable phase is stabilized in accordance with this permit.
- (6). For infrastructure construction projects, monitoring obligations shall cease for any phase of the project that has been stabilized in accordance with Part IV.D.6.c.(1).(g).

## d. Sampling Frequency.

- (1). The primary permittee must sample in accordance with the Plan at least once for each rainfall event described below. For a qualifying event, the permittee shall sample at the beginning of any stormwater discharge to a monitored receiving water and/or from a monitored outfall location within forty-five (45) minutes or as soon as possible.
- (2). However, where manual and automatic sampling are impossible (as defined in this permit), or are beyond the permittee's control, the permittee shall take samples as soon as possible, but in no case more than twelve (12) hours after the beginning of the stormwater discharge.
- (3). Sampling by the permittee shall occur for the following qualifying events:
  - (a). For each area of the site that discharges to a receiving water or from an outfall, the first rain event that reaches or exceeds 0.5 inch with a stormwater discharge that occurs during normal business hours as defined in this permit after all clearing and grubbing operations have been completed, but prior to completion of mass grading operations, in the drainage area of the location selected as the representative sampling location:

- (b). In addition to (a) above, for each area of the site that discharges to a receiving water or from an outfall, the first rain event that reaches or exceeds 0.5 inch with a stormwater discharge that occurs during normal business hours as defined in this permit either 90 days after the first sampling event or after all mass grading operations have been completed, but prior to submittal of a NOT, in the drainage area of the location selected as the representative sampling location, whichever comes first;
- (c). At the time of sampling performed pursuant to (a) and (b) above, if BMPs in any area of the site that discharges to a receiving water or from an outfall are not properly designed, installed and maintained, corrective action shall be defined and implemented within two (2) business days, and turbidity samples shall be taken from discharges from that area of the site for each subsequent rain event that reaches or exceeds 0.5 inch during normal business hours\* until the selected turbidity standard is attained, or until post-storm event inspections determine that BMPs are properly designed, installed and maintained;
- (d). Where sampling pursuant to (a), (b) or (c) above is required but not possible (or not required because there was no discharge), the permittee, in accordance with Part IV.D.4.a.(6), must include a written justification in the inspection report of why sampling was not performed. Providing this justification does not relieve the permittee of any subsequent sampling obligations under (a), (b) or (c) above; and
- (e). Existing construction activities, i.e., those that are occurring on or before the effective date of this permit, that have met the sampling required by (a) above shall sample in accordance with (b). Those existing construction activities that have met the sampling required by (b) above shall not be required to conduct additional sampling other than as required by (c) above.
- \*Note that the Permittee may choose to meet the requirements of (a) and (b) above by collecting turbidity samples from any rain event that reaches or exceeds 0.5 inch and allows for sampling at any time of the day or week.
- **7. Non-stormwater discharges.** Except for flows from fire fighting activities, sources of non-stormwater listed in Part III.A.2. of this permit that are combined with stormwater discharges associated with construction activity must be identified in the Plan. The Plan shall identify and ensure the implementation of appropriate pollution prevention measures for the non-stormwater component(s) of the discharge.

## E. Reporting.

- 1. The applicable permittees are required to submit the sampling results to the EPD by the fifteenth day of the month following the reporting period. Reporting periods are months during which samples are taken in accordance with this permit. Sampling results shall be in a clearly legible format. Upon written notification, EPD may require the applicable permittee to submit the sampling results on a more frequent basis. Sampling and analysis of any stormwater discharge(s) or the receiving water(s) beyond the minimum frequency stated in this permit must be reported in a similar manner to the EPD. Sampling reports must be submitted to EPD using the electronic submittal service provided by EPD. Sampling reports must be submitted to EPD until such time as a NOT is submitted in accordance with Part VI.
- 2. All sampling reports shall include the following information:
  - a. The rainfall amount, date, exact place and time of sampling or measurements;
  - b. The name(s) of the certified personnel who performed the sampling and measurements;
  - c. The date(s) analyses were performed;
  - d. The time(s) analyses were initiated;
  - e. The name(s) of the certified personnel who performed the analyses;
  - f. References and written procedures, when available, for the analytical techniques or methods used;
  - g. The results of such analyses, including the bench sheets, instrument readouts, computer disks or tapes, etc., used to determine these results;
  - h. Results which exceed 1000 NTU shall be reported as "exceeds 1000 NTU;" and
  - i. Certification statement that sampling was conducted as per the Plan.
- 3. All written correspondence required by this permit shall be submitted by return receipt certified mail (or similar service) to the appropriate District Office of the EPD according to the schedule in Appendix A of this permit. The permittee shall retain a copy of the proof of submittal at the construction site or the proof of submittal shall be readily available at a designated location from commencement of construction until such time as a NOT is submitted in accordance with Part VI.

#### F. Retention of Records

- 1. The primary permittee shall retain the following records at the construction site or the records shall be readily available at a designated alternate location from commencement of construction until such time as a NOT is submitted in accordance with Part VI:
  - a. A copy of all Notices of Intent submitted to EPD;
  - b. A copy of the Erosion, Sedimentation and Pollution Control Plan required by this permit;
  - c. The design professional's report of the results of the inspection conducted in accordance with Part IV.A.5. of this permit;

- d. A copy of all sampling information, results, and reports required by this permit;
- e. A copy of all inspection reports generated in accordance with Part IV.D.4.a. of this permit;
- f. A copy of all violation summaries and violation summary reports generated in accordance with Part III.D.2. of this permit; and
- g. Daily rainfall information collected in accordance with Part IV.D.4.a.(2). of this permit.
- 2. Copies of all Notices of Intent, Notices of Termination, inspection reports, sampling reports (including all calibration and maintenance records and all original strip chart recordings for continuous monitoring instrumentation), or other reports requested by the EPD, Erosion, Sedimentation and Pollution Control Plans, records of all data used to complete the Notice of Intent to be covered by this permit and all other records required by this permit shall be retained by the permittee who either produced or used it for a period of at least three years from the date that the NOT is submitted in accordance with Part VI of this permit. These records must be maintained at the permittee's primary place of business or at a designated alternative location once the construction activity has ceased at the permitted site. This period may be extended by request of the EPD at any time upon written notification to the permittee.

# Part V. STANDARD PERMIT CONDITIONS

## A. Duty to Comply.

- 1. Each permittee must comply with all applicable conditions of this permit. Any permit noncompliance constitutes a violation of the Georgia Water Quality Control Act (O.C.G.A. §§12-5-20, et seq.) and is grounds for enforcement action; for permit termination; or for denial of a permit renewal application. Failure of a primary permittee to comply with any applicable term or condition of this permit shall not relieve any other primary permittee from compliance with their applicable terms and conditions of this permit.
- 2. Each permittee must document in their records any and all known violations of this permit at his/her site within seven (7) days of his/her knowledge of the violation. A summary of these violations must be submitted to EPD by the permittee at the addresses shown in Part II.C. within fourteen (14) days of his/her discovery of the violation.
- 3. Penalties for violations of permit conditions. The Federal Clean Water Act and the Georgia Water Quality Control Act (O.C.G.A. §§12-5-20, et seq.) provide that any person who falsifies, tampers with, or knowingly renders inaccurate any monitoring device or method required to be maintained under this permit, makes any false statement, representation, or certification in any record or other document submitted or required to be maintained under this permit, including monitoring reports or reports of compliance or noncompliance shall, upon conviction be punished by a fine or by imprisonment, or by both. The Federal Clean Water Act and the Georgia Water Quality Control Act also provide procedures for imposing civil penalties which may be levied for violations of the Acts, any permit condition or limitation established pursuant

to the Acts, or negligently or intentionally failing or refusing to comply with any final or emergency order of the Director.

- **B.** Continuation of the Expired General Permit. This permit expires on the date shown on the cover page of this permit. However, an expired general permit continues in force and effect until a new general permit is issued, final and effective.
- **C. Need to Halt or Reduce Activity Not a Defense.** It shall not be a defense for the permittee in an enforcement action that it would have been necessary to halt or reduce the permitted activity in order to maintain compliance with the conditions of this permit.
- **D. Duty to Mitigate.** The permittee shall take all reasonable steps to minimize or prevent any discharge in violation of this permit which has a reasonable likelihood of adversely affecting human health or the environment.
- **E. Duty to Provide Information.** The permittee shall furnish to the Director; a State agency approving soil Erosion, Sedimentation and Pollution Control Plans, grading plans, or stormwater management plans; or in the case of a stormwater discharge associated with construction activity which discharges through a municipal separate storm sewer system with an NPDES permit, to the local government operating the municipal separate storm sewer system, any information which is requested to determine compliance with this permit. In the case of information submitted to the EPD such information shall be considered public information and available under the Georgia Open Records Act.
- **F. Other Information.** When the permittee becomes aware that he/she failed to submit any relevant facts or submitted incorrect information in the Notice of Intent or in any other report required to be submitted to the EPD, the permittee shall promptly submit such facts or information.
- **G. Signatory Requirements.** All Notices of Intent, Notice of Terminations, inspection reports, sampling reports, or other reports requested by the EPD shall be signed as follows:
- 1. All Notices of Intent and Notices of Termination shall be signed as follows:
  - a. For a corporation: by a responsible corporate officer. For the purpose of this permit, a responsible corporate officer means: (1) a president, secretary, treasurer, or vice-president of the corporation in charge of a principal business function, or any other person who performs similar policy- or decision-making functions for the corporation; or (2) the manager of one or more manufacturing, production or operating facilities provided the manager is authorized to make management decisions which govern the operation of the regulated facility including having the explicit or implicit duty of making major capital investment recommendations, and initiating and directing other comprehensive measures to assure long term environmental compliance with environmental laws and regulations; the manager can ensure the necessary systems are established or actions taken to gather complete and accurate information for permit application requirements; and where

authority to sign documents has been assigned or delegated to the manager in accordance with corporate procedures;

- b. For a partnership or sole proprietorship: by a general partner or the proprietor, respectively; or
- c. For a municipality, State, Federal, or other public facility: by either a principal executive officer or ranking elected official; and
- d. Changes to authorization. If an authorization under Part II.B. is no longer accurate, a modification NOI satisfying the requirements of Part II.B. must be submitted to the EPD prior to or together with any inspection reports, sampling reports, or other reports requested by the EPD to be signed by a person described above or by a duly authorized representative of that person.
- 2. All inspection reports, sampling reports, or other reports requested by the EPD shall be signed by a person described above or by a duly authorized representative of that person. A person is a duly authorized representative only if:
  - a. The authorization is made in writing by a person(s) described above and submitted to the EPD;
  - b. The authorization specifies either an individual or a position having responsibility for specified operation(s) of the regulated facility or activity, such as the position of manager, operator, superintendent, or position of equivalent responsibility or an individual or position having overall responsibility for environmental matters for the company. (A duly authorized representative may be either a named individual or any individual occupying a named position); and
  - c. *Certification*. Reports delineated in Part V.G.2. shall be signed by the permittee or duly authorized representative and shall make the following certification:

"I certify under penalty of law that this report and all attachments were prepared under my direction or supervision in accordance with a system designed to assure that certified personnel properly gather and evaluate the information submitted. Based on my inquiry of the person or persons who manage the system, or those persons directly responsible for gathering the information, the information submitted is, to the best of my knowledge and belief, true, accurate, and complete. I am aware that there are significant penalties for submitting false information, including the possibility of fine and imprisonment for knowing violations."

**H. Oil and Hazardous Substance Liability.** Nothing in this permit shall be construed to preclude the institution of any legal action or relieve the permittee from any responsibilities, liabilities, or penalties to which the permittee is or may be subject under the Georgia Hazardous Waste Management Act, O.C.G.A. § 12-8-60, et seq. or under Chapter 14 of Title 12 of the

Official Code of Georgia Annotated; nor is the Operator relieved from any responsibilities, liabilities or penalties to which the permittee is or may be subject under Section 311 of the Clean Water Act or Section 106 of Comprehensive Environmental Response Compensation And Liability Act.

- **I. Property Rights.** The issuance of this permit does not convey any property rights of any sort, nor any exclusive privileges, nor does it authorize any injury to private property nor any invasion of personal rights, nor any infringement of Federal, State or local laws or regulations.
- **J. Severability.** The provisions of this permit are severable, and if any provision of this permit, or the application of any provision of this permit to any circumstance, is held invalid, the application of such provision to other circumstances, and the remainder of this permit shall not be affected thereby.
- **K. Other Applicable Environmental Regulations and Laws.** Nothing in this permit shall be construed to preclude the institution of any legal action or relieve the permittee from any responsibilities, liabilities, or penalties established pursuant to any applicable State law or regulation under authority preserved by Section 510 of the Clean Water Act. Nothing in this permit, unless explicitly stated, exempts the permittee from compliance with other applicable local, state and federal ordinances, rules, regulations, and laws. Furthermore, it is not a defense to compliance with this permit that a local government authority has approved the permittee's Erosion, Sedimentation and Pollution Control Plan or failed to take enforcement action against the permittee for violations of the Erosion, Sedimentation and Pollution Control Plan, or other provisions of this permit.

No condition of this permit shall release the permittee from any responsibility or requirements under other environmental statutes or regulations.

- **L. Proper Operation and Maintenance.** The permittee shall at all times properly operate and maintain all facilities and systems of treatment and control (and related appurtenances) which are installed or used by the permittee to achieve compliance with the conditions of this permit and with the required plans. Proper operation and maintenance also includes adequate laboratory controls and appropriate quality assurance procedures. Proper operation and maintenance requires the operation of backup or auxiliary facilities or similar systems, installed by a permittee only when necessary to achieve compliance with the conditions of the permit.
- **M. Inspection and Entry.** The permittee shall allow the Director or an authorized representative of EPA or EPD or, in the case of a construction site which discharges through a municipal separate storm sewer system with an NPDES permit, an authorized representative of the municipal operator of the separate storm sewer system receiving the discharge, upon the presentation of credentials and other documents as may be required by law, to:
- 1. Enter upon the permittee's premises where a regulated facility or activity is located or conducted or where records must be kept under the conditions of this permit;

- 2. Have access to and copy at reasonable times, any records that must be kept under the conditions of this permit; and
- 3. Inspect at reasonable times any facilities or equipment (including monitoring and control equipment).
- **N. Permit Actions.** This permit may be revoked and reissued, or terminated for cause including but not limited to changes in the law or regulations. The filing of a request by the permittee for termination of the permit, or a notification of planned changes or anticipated noncompliance, does not stay any permit condition.

#### Part VI. TERMINATION OF COVERAGE

**A. Notice of Termination Eligibility.** Notice of Termination signed in accordance with Part V.G.1. of this permit must be submitted:

- 1. For infrastructure construction projects, by the permittee where the entire project has undergone final stabilization, all stormwater discharges associated with construction activity that are authorized by this permit have ceased, the site is in compliance with this permit and all temporary BMPs have been removed. The permittee may also submit a Notice of Termination for each phase of the infrastructure project, not to exceed four (4) phases, that have undergone final stabilization and all stormwater discharges associated with construction activity for that phase authorized by this permit have ceased. Except for the final phase, the disturbed acreage for each phase must be equal to or greater than 25% of the total estimated disturbed acreage for the infrastructure project. For the final phase, the disturbed acreage for the final phase must be equal to or greater than 10% of the total estimated disturbed acreage for the infrastructure project. The Notice of Termination for each phase of the infrastructure project must include the GPS locations (decimal degrees) of the beginning and end of each phase and if applicable, a map identifying significant landmarks.
- 2. By the Owner or Operator or both when the Owner or Operator or both of the site changes. Where stormwater discharges will continue after the identity of the Owner or Operator or both changes, the permittee must, prior to filing the Notice of Termination, notify any subsequent Owner or Operator or both of the permitted site as to the requirements of this permit.

#### **B. Notice of Termination Contents:**

- 1. The NPDES permit number for the stormwater discharge associated with construction activity identified by the Notice of Termination (i.e., GAR100002 Infrastructure);
- 2. The project construction site name, site location, GPS locations (decimal degrees) of the beginning and end of the infrastructure construction project or if applicable, of each phase in accordance with Part VI.A.1.,construction site location and if applicable, a map identifying significant landmarks, city (if applicable) and county of the site for which the notification is submitted. This information must correspond to the similar information as provided on the NOI.

The construction site location information must be sufficient to accurately locate the construction site;

- 3. The owner's legal name, address, telephone number and email address and the operator's legal name, address, telephone and email address;
- 4. The name of the receiving water(s), and when the discharge is through a municipal separate storm sewer system (MS4), the name of the local government operating the municipal separate storm sewer system and the name of the receiving water(s) which receives the discharge from the MS4;
- 5. Copies of all sampling reports not previously submitted to EPD and/or a written justification why sampling was not conducted. Copies of all sampling reports may be submitted as a Portable Document Format (PDF) file on CD-ROM or other storage device;
- 6. Any other information specified on the NOT in effect at the time of submittal; and
- 7. The following certification signed in accordance with Part V.G.1. (signatory requirements):

"I certify under penalty of law that either: (a) all stormwater discharges associated with construction activity authorized by this permit have ceased, the site is in compliance with this permit and all temporary BMPs have been removed or; (b) I am no longer an Owner or Operator at the construction site and a new Owner or Operator has assumed operational control of the permitted construction site where I previously had ownership or operational control; and that discharging pollutants in stormwater associated with construction activity to waters of Georgia is unlawful under the Georgia Water Quality Control Act and the Clean Water Act where the discharge is not authorized by a NPDES permit."

**C. Notice of Termination Submittal.** All Notices of Termination (NOT) required by this permit shall be submitted to EPD using the electronic submittal service provided by EPD and a copy to the Local Issuing Authority in jurisdictions authorized to issue a Land Disturbance Activity permit for the permittee's construction site pursuant to O.C.G.A. 12-7-1, et seq.

#### **APPENDIX A**

#### **EPD DISTRICT OFFICES**

**A. For facilities/construction sites located in the following counties:** Bibb, Bleckley, Chattahoochee, Crawford, Dooly, Harris, Houston, Jones, Lamar, Macon, Marion, Meriwether, Monroe, Muscogee, Peach, Pike, Pulaski, Schley, Talbot, Taylor, Troup, Twiggs, Upson

Information shall be submitted to: West Central District Office

Georgia Environmental Protection Division

2640 Shurling Drive Macon, GA 31211-3576

(478) 751-6612

**B. For facilities/construction sites located in the following counties:** Burke, Columbia, Emanuel, Glascock, Jefferson, Jenkins, Johnson, Laurens, McDuffie, Montgomery, Richmond, Screven, Treutlen, Warren, Washington, Wheeler, Wilkinson

Information shall be submitted to: East Central District Office

Georgia Environmental Protection Division

3525 Walton Way Extension Augusta, GA 30909-1821

(706) 667-4343

**C. For facilities/construction sites located in the following counties:** Baldwin, Banks, Barrow, Butts, Clarke, Elbert, Franklin, Greene, Hall, Hancock, Hart, Jackson, Jasper, Lincoln, Madison, Morgan, Newton, Oconee, Oglethorpe, Putnam, Stephens, Taliaferro, Walton, Wilkes

Information shall be submitted to: Northeast District Office

Georgia Environmental Protection Division

745 Gaines School Road Athens, GA 30605-3129

(706) 369-6376

**D. For facilities/construction sites located in the following counties:** Carroll, Clayton, Coweta, DeKalb, Douglas, Fayette, Fulton, Gwinnett, Heard, Henry, Rockdale, Spalding

Information shall be submitted to: Mountain District - Atlanta Satellite

Georgia Environmental Protection Division 4244 International Parkway, Suite 114

Atlanta, GA 30354-3906

(404) 362-2671

**E. For facilities/construction sites located in the following counties:** Bartow, Catoosa, Chattooga, Cherokee, Cobb, Dade, Dawson, Fannin, Floyd, Forsyth, Gilmer, Gordon, Habersham, Haralson, Lumpkin, Murray, Paulding, Pickens, Polk, Rabun, Towns, Union, Walker, White, Whitfield

Information shall be submitted to: Mountain District - Cartersville Office

Georgia Environmental Protection Division

P.O. Box 3250

Cartersville, GA 30120-1705

(770) 387-4900

**F. For facilities/construction sites located in the following counties:** Appling, Atkinson, Bacon, Brantley, Bryan, Bulloch, Camden, Candler, Charlton, Chatham, Clinch, Coffee, Effingham, Evans, Glynn, Jeff Davis, Liberty, Long, McIntosh, Pierce, Tattnall, Toombs, Ware, Wayne

Information shall be submitted to: Coastal District - Brunswick Office

Georgia Environmental Protection Division

400 Commerce Center Drive Brunswick, GA 31523-8251

(912) 264-7284

**G. For** facilities/construction **sites located in the following counties:** Baker, Ben Hill, Berrien, Brooks, Calhoun, Clay, Colquitt, Cook, Crisp, Decatur, Dodge, Dougherty, Early, Echols, Grady, Irwin, Lanier, Lee, Lowndes, Miller, Mitchell, Quitman, Randolph, Seminole, Stewart, Sumter, Telfair, Terrell, Thomas, Tift, Turner, Webster, Wilcox, Worth

Information shall be submitted to: Southwest District Office

Georgia Environmental Protection Division

2024 Newton Road Albany, GA 31701-3576

(229) 430-4144

# H. For facilities/construction sites required to submit Plans required under Part IV.A.4.a. of this Permit:

Information shall be submitted to: Watershed Protection Branch

Environmental Protection Division 2 Martin Luther King Jr. Drive

Suite 1462 East

Atlanta, Georgia 30334

(404) 463-1511

100.01+

100

60

# APPENDIX B Nephelometric Turbidity Unit (NTU) TABLES

#### **Trout Streams**

|                     | Surface Water Drainage Area, square miles |        |        |          |          |          |            |            |      |
|---------------------|---|--------|--------|----------|----------|----------|------------|------------|------|
|                     | ı   | 0-4.99 | 5-9.99 | 10-24.99 | 25-49.99 | 50-99.99 | 100-249.99 | 250-499.99 | 500+ |
| Site Size,<br>acres | 1.00-10                                   | 25     | 50     | 75       | 150      | 300      | 500        | 500        | 500  |
|                     | 10.01-25                                  | 25     | 25     | 50       | 75       | 150      | 200        | 500        | 500  |
|                     | 25.01-50                                  | 25     | 25     | 25       | 50       | 75       | 100        | 300        | 500  |
|                     | 50.01-100                                 | 20     | 25     | 25       | 35       | 59       | 75         | 150        | 300  |

25

20

## **Waters Supporting Warm Water Fisheries**

25

50

25

|                     | Surface Water Drainage Area, square miles |        |        |          |          |          |            |            |      |
|---------------------|---|--------|--------|----------|----------|----------|------------|------------|------|
|                     |   | 0-4.99 | 5-9.99 | 10-24.99 | 25-49.99 | 50-99.99 | 100-249.99 | 250-499.99 | 500+ |
| Site Size,<br>acres | 1.00-10                                   | 75     | 150    | 200      | 400      | 750      | 750        | 750        | 750  |
|                     | 10.01-25                                  | 50     | 100    | 100      | 200      | 300      | 500        | 750        | 750  |
|                     | 25.01-50                                  | 50     | 50     | 100      | 100      | 200      | 300        | 750        | 750  |
|                     | 50.01-100                                 | 50     | 50     | 50       | 100      | 100      | 150        | 300        | 600  |
|                     | 100.01+                                   | 50     | 50     | 50       | 50       | 50       | 100        | 200        | 100  |

To use these tables, select the size (acres) of the construction site. Then, select the surface water drainage area (square miles). The NTU matrix value arrived at from the above tables is the one to use in Part III.D.4.

Example 1: For a site size of 12.5 acres and a "trout stream" drainage area of 37.5 square miles, the NTU value to use in Part III.D.4. is 75 NTU.

Example 2: For a site size of 51.7 acres and "waters supporting warm water fisheries" drainage area of 72 square miles, the NTU value to use in Part III.D.4. is 100 NTU.

# **Insert Yellow Sheet**

# **Back of Yellow Sheet**



# Authorization To Discharge Under The National Pollutant Discharge Elimination System Storm Water Discharges Associated With Construction Activity For Common Development Construction Projects

In compliance with the provisions of the Georgia Water Quality Control Act (Georgia Laws 1964, p.416, as amended), hereinafter called the "State Act," the Federal Clean Water Act, as amended (33 U.S.C. 1251 et seq.), hereinafter called the "Clean Water Act," and the Rules and Regulations promulgated pursuant to each of these Acts, new and existing stormwater point sources within the State of Georgia that are required to have a permit, upon submittal of a Notice of Intent, are authorized to discharge stormwater associated with construction activity to the waters of the State of Georgia in accordance with the limitations, monitoring requirements and other conditions set forth in Parts I through VI hereof.

This permit shall become effective on August 1, 2018.

This permit and the authorization to discharge shall expire at midnight, July 31, 2023.

Signed this 16th day of May 2018.



Richard E. Dunn, Director

PULSQ

**Environmental Protection Division** 

# TABLE OF CONTENTS

| Section  | Page |
|--|------|
| Part I. COVERAGE UNDER THIS PERMIT   |      |
|  |      |
| A. Permit Area   |      |
| B. Definitions   | 4    |
| C. Eligibility   | 9    |
| D. Authorization   | 10   |
| E. Continuing Obligations of Permittees                                      | 11   |
| Part II. NOTICE OF INTENT REQUIREMENTS                                       |      |
| A. Deadlines for Notification  |      |
| B. Notice of Intent Contents   |      |
| C. Notice of Intent Submittal  |      |
| D. Fees  |      |
| E. Renotification  | 17   |
| A. Prohibition on Non-Stormwater Discharges                                  | 17   |
| B. Releases in Excess of Reportable Quantities                               | 18   |
| C. Discharges into, or within One Mile Upstream of and within the Same Water |      |
| as, Any Portion of a Biota Impaired Stream Segment                           |      |
| D. Management Practices and Permit Violations                                | 21   |
|  |      |
| Part IV. EROSION, SEDIMENTATION AND POLLUTION CONTROL PLAN                   |      |
| A. Deadlines for Plan Preparation and Compliance                             |      |
| B. Signature and Plan Review   |      |
| C. Keeping Plans Current   | 29   |
| D. Contents of Plan  | 29   |
| 1. Checklist   | 29   |
| 2. Site Description  | 30   |
| 3. Controls  | 30   |
| 4. Inspections   | 34   |
| 5. Maintenance   | 40   |

| 6. Sampling Requirements                               | 40 |
|--|----|
| 7. Non-stormwater Discharges                           |    |
| E. Reporting   | 44 |
| F. Retention of Records                                | 45 |
|  |    |
| Part V. STANDARD PERMIT CONDITIONS                     |    |
| Fart V. STANDARD FERMIT CONDITIONS                     |    |
| A. Duty to Comply                                      | 46 |
| B. Continuation of the Expired General Permit          | 47 |
| C. Need to Halt or Reduce Activity Not a Defense       | 47 |
| D. Duty to Mitigate                                    |    |
| E. Duty to Provide Information                         | 47 |
| F. Other Information                                   | 47 |
| G. Signatory Requirements                              | 47 |
| H. Oil and Hazardous Substance Liability               | 49 |
| I. Property Rights                                     |    |
| J. Severability  | 49 |
| K. Other Applicable Environmental Regulations and Laws |    |
| L. Proper Operation and Maintenance                    |    |
| M. Inspection and Entry                                |    |
| N. Permit Actions                                      |    |
|  |    |
|  |    |
| Part VI. TERMINATION OF COVERAGE                       |    |
| A. Notice of Termination Eligibility                   | 50 |
| B. Notice of Termination Contents                      | 52 |
| C. Notice of Termination Submittal                     | 53 |
|  |    |
| APPENDIX A. EPD District Offices                       | 54 |
|  |    |
| APPENDIX B. Nephelometric Turbidity Unit (NTU) Table   | 56 |

#### Part I. COVERAGE UNDER THIS PERMIT

#### A. Permit Area.

This permit regulates point source discharges of stormwater to the waters of the State of Georgia from construction activities, as defined in this permit.

- **B. Definitions.** All terms used in this permit shall be interpreted in accordance with the definitions as set forth in the Georgia Water Quality Control Act (Act) and the Georgia Rules and Regulations for Water Quality Control Chapter 391-3-6 (Rules), unless otherwise defined in this permit:
- 1. "Best Management Practices" (BMPs) means schedules of activities, prohibitions of practices, maintenance procedures, and other management practices to prevent and minimize erosion and resultant sedimentation, which are consistent with, and no less stringent than, those practices contained in the "Manual for Erosion and Sediment Control in Georgia" (Manual) published by the Georgia Soil and Water Conservation Commission as of January 1 of the year in which the land-disturbing activity was permitted to prevent or reduce the pollution of waters of Georgia. BMPs also include treatment requirements, operating procedures, and practices to control site runoff, spillage or leaks, sludge or waste disposal, or drainage from raw material storage.
- 2. "Blanket NOI" means a Notice of Intent to be used by utility companies and/or utility contractors acting as secondary permittees that covers all construction activities in common developments during the calendar year for which the NOI is submitted.
- 3. "Buffer" means the area of land immediately adjacent to the banks of State waters in its natural state of vegetation, which facilitates the protection of water quality and aquatic habitat.
- 4. "Certified Personnel" means a person who has successfully completed the appropriate certification course approved by the Georgia Soil and Water Conservation Commission.
- 5. "Commencement of Construction" means the initial disturbance of soils associated with clearing, grading, or excavating activities or other construction activities.
- 6. "Common Development" means a contiguous area where multiple, separate, and distinct construction activities will be taking place at different times on different schedules under one plan of development on or after August 1, 2000.
- 7. "Construction Activity" means the disturbance of soils associated with clearing, grading, excavating, filling of land, or other similar activities which may result in soil erosion. Construction activity does not include agricultural and silvicultural practices, but does include agricultural buildings.
- 8. "CPESC" means Certified Professional in Erosion and Sediment Control with current certification by EnviroCert International, Inc.

- 9. "CWA" means Federal Clean Water Act (formerly referred to as the Federal Water Pollution Control Act or Federal Water Pollution Control Act Amendments of 1972).
- 10. "Design Professional" means a professional licensed by the State of Georgia in the field of: engineering, architecture, landscape architecture, forestry, geology, or land surveying; or a person that is a Certified Professional in Erosion and Sediment Control (CPESC) with a current certification by EnviroCert International, Inc. Design Professionals shall practice in a manner that complies with applicable Georgia law governing professional licensure.
- 11. "Director" means the Director of the Environmental Protection Division or an authorized representative.
- 12. "Division" means the Environmental Protection Division of the Department of Natural Resources.
- 13. "Erosion" means the process by which land surface is worn away by the action of wind, water, ice or gravity.
- 14. "Erosion, Sedimentation and Pollution Control Plan" or "Plan" means a plan for the control of soil erosion, sediment and pollution resulting from a construction activity.
- 15. "Filling" means the placement of any soil or solid material either organic or inorganic on a natural ground surface or an excavation.
- 16. "Final Stabilization" means that all soil disturbing activities at the site have been completed, and that for unpaved areas and areas not covered by permanent structures and areas located outside the waste disposal limits of a landfill cell that has been certified by EPD for waste disposal, 100% of the soil surface is uniformly covered in permanent vegetation with a density of 70% or greater, or landscaped according to the Plan (uniformly covered with landscaping materials in planned landscaped areas), or equivalent permanent stabilization measures as defined in the Manual (excluding a crop of annual vegetation and seeding of target crop perennials appropriate for the region).
- 17. "General Contractor" means the operator of the common development or site.
- 18. "Impossible" means the monitoring location(s) are either physically or legally inaccessible, or access would cause danger to life or limb.
- 19. "Infeasible" means not technologically possible, or not economically practicable and achievable in light of best industry practices.
- 20. "Landfill" means an area of land or an excavation in which waste materials are placed for permanent disposal, and which is not a land application unit, surface impoundment, injection well or waste pile as defined by Georgia NPDES General Permit GAR050000, and which area of land or excavation must be certified by EPD before it can begin waste disposal operations.

- 21. "Landfill Cell(s)" means a defined area within a landfill where waste materials are permanently disposed and that must be certified by EPD for use before such cell(s) can begin receiving waste materials after which those activities associated with waste receipt and disposal in the landfill cell(s) shall not be considered construction activity as defined by this permit.
- 22. "Local Issuing Authority" means the governing authority of any county or municipality which is certified pursuant to Official Code of Georgia Section 12-7-8(a).
- 23. "Mass Grading" means the movement of earth by mechanical means to alter the gross topographic features (elevations, slopes, etc.) to prepare a site for final grading and the construction of facilities (buildings, roads, parking, etc.).
- 24. "Nephelometric Turbidity Unit (NTU)" means a numerical unit of measure based upon photometric analytical techniques for measuring the light scattered by fine particles of a substance in suspension.
- 25. "NOI" means Notice of Intent to be covered by this permit (see Part II).
- 26. "NOT" means Notice of Termination (see Part VI).
- 27. "Operator" means the entity that has the primary day-to-day operational control of those activities at the construction site necessary to ensure compliance with Erosion, Sedimentation and Pollution Control Plan requirements and permit conditions.
- 28. "Other Water Bodies" means ponds, lakes, marshes and swamps which are waters of the State.
- 29. "Outfall" means the location where stormwater, in a discernible, confined and discrete conveyance, leaves a facility or site or, if there is a receiving water on site, becomes a point source discharging into that receiving water.
- 30. "Owner" means the legal title holder to the real property on which is located the facility or site where construction activity takes place.
- 31. "Permittee" means any entity that has submitted a Notice of Intent and obtained permit coverage.
- 32. "Phase" or "Phased" means sub-parts or segments of construction sites where the sub-part or segment is constructed and stabilized prior to completing the entire construction site.
- 33. "Point Source" means any discernible, confined, and discrete conveyance, including but not limited to, any pipe, ditch, channel, tunnel, conduit, well, discrete fissure or container from which pollutants are or may be discharged. This term also means sheet flow which is later conveyed via a point source to waters of the State. This term does not include return flows from irrigated agriculture or agricultural stormwater runoff.

- 34. "Primary Permittee" means the Owner or the Operator or both of a tract of land for a construction project subject to this permit.
- 35. "Proper design" and "properly designed" means designed in accordance with the design requirements and specifications contained in the "Manual for Erosion and Sediment Control in Georgia" (Manual) published by the Georgia Soil and Water Conservation Commission (GSWCC) as of January 1 of the year in which the land-disturbing activity was permitted and amendments to the Manual as approved by the GSWCC up until the date of NOI submittal.
- 36. "Receiving Water(s)" means all perennial and intermittent waters of the State into which the runoff of stormwater from a construction activity will actually discharge, either directly or indirectly.
- 37. "Secondary Permittee" means an owner, individual builder, utility company, or utility contractor that conducts a construction activity within a common development with an existing primary permittee.
- 38. "Sediment" means solid material, both organic and inorganic, that is in suspension, is being transported, or has been moved from its site of origin by, wind, water, ice, or gravity as a product of erosion.
- 39. "Sedimentation" means the action or process of forming or depositing sediment.
- 40. "Service Line" means the final connection installed by a utility company or utility contractor between a structure and the closest main and/or trunk line.
- 41. "Sheet flow" means runoff which flows over the ground surface as a thin, even layer, not concentrated in a channel.
- 42. "Site" or "Construction Site" means a facility of any type on which construction activities are occurring or are to occur which may result in the discharge of pollutants from a point source into the waters of the State.
- 43. "Stormwater" means stormwater runoff, snow melt runoff, and surface runoff and drainage.
- 44. "Structural Erosion and Sediment Control Practices" means measures for the stabilization of erosive or sediment producing areas by utilizing the mechanical properties of matter for the purpose of either changing the surface of the land or storing, regulating or disposing of runoff to prevent excessive sediment loss.
- 45. "Sub-contractor" means an entity employed or retained by the permittee to conduct any type of construction activity (as defined in this permit) at a site or common development. Sub-contractors must complete the appropriate certification course approved by the Georgia Soil and Water Conservation Commission in accordance with the provisions of O.C.G.A. 12-7-19. Sub-

contractors are not permittees unless they meet the definition of either a primary, secondary or tertiary permittee.

- 46. "Surface Water Drainage Area" means the hydrologic area starting from the lowest downstream point where the stormwater from the construction activity enters the receiving water(s) and following the receiving water(s) upstream to the highest elevation of land that divides the direction of water flow. This boundary will connect back with the stormwater entrance point. Boundary lines follow the middle of the highest ground elevation or halfway between contour lines of equal elevation.
- 47. "Tertiary Permittee" means either the Owner or Operator of a remaining lot(s) within a common development (as defined in this permit) conducting a construction activity where the primary permittee and all secondary permittees have submitted a Notice of Termination in accordance with Part VI.A.2. of this permit (excluding utility companies and/or utility contractors working under a Blanket NOI) or where a primary permittee does not exist.
- 48. "Trout Streams" means waters of the State classified as either primary trout waters or secondary trout waters, as designated in the Rules and Regulations for Water Quality Control, Chapter 391-3-6.
- 49. "USGS Topographic Map" means a current quadrangle, 7½ minute series map prepared by the United States Department of the Interior, Geological Survey.
- 50. "Utility Company or Utility Contractor" means, for purposes of this Permit, an entity or sub-contractor that is responsible, either directly or indirectly, for the construction, installation, and maintenance of conduits, pipes, pipelines, cables, wires, trenches, vaults, manholes, and similar structures or devices for the conveyance of natural gas (or other types of gas), liquid petroleum products, electricity, telecommunications (telephone, data, television, etc.), water, stormwater or sewage.
- 51. "Vegetative Erosion and Sediment Control Practices" means measures for the stabilization of erosive or sediment producing areas by covering the soil with: (1) permanent seeding, sprigging or planting, producing long-term vegetative cover; (2) temporary seeding, producing short-term vegetative cover; or (3) sodding, covering areas with a turf of perennial sod forming grass.
- 52. "Waters Supporting Warm Water Fisheries" means all waters of the State that sustain, or have the potential to sustain, aquatic life but excluding trout streams.
- 53. "Waters of Georgia" or "Waters of the State" means any and all rivers, streams, creeks, branches, lakes, reservoirs, ponds, drainage systems, springs, wells, wetlands, and all other bodies of surface or subsurface water, natural or artificial, lying within or forming a part of the boundaries of the State which are not entirely confined and retained completely upon the property of a single individual, partnership, or corporation.

## C. Eligibility.

- **1. Construction Activities.** This permit authorizes, subject to the conditions of this permit:
  - a. all discharges of stormwater associated with common plans of development, or other construction activity where the primary permittee chooses to use secondary permittees, that will result in land disturbance equal to or greater than one (1) acre occurring on or before, and continuing after, the effective date of this permit, (henceforth referred to as existing stormwater discharges from construction activities) except for discharges identified under Part I.C.3. Stormwater discharges from construction activities involving less than one (1) acre where the primary permittee used secondary or tertiary permittees which are part of a larger common development (i.e., greater than one (1) acre; henceforth referred to as existing common development) occurring on or before, and continuing after, the effective date of this permit are authorized subject to the conditions of this permit;
  - b. all discharges of stormwater associated with common plans of development, or other construction activity where the primary permittee chooses to use secondary permittees, that will result in land disturbance equal to or greater than one (1) acre occurring after the effective date of this permit, (henceforth referred to as stormwater discharges from construction activities), except for discharges identified under Part I.C.3. Stormwater discharges from construction activities involving less than one (1) acre where the primary permittee uses secondary permittees or tertiary permittees which are part of a larger common development (i.e., greater than one (1) acre) are authorized subject to the conditions of this permit; and
  - c. coverage under this permit is not required for discharges of stormwater associated with minor land disturbing activities (such as home gardens and individual home landscaping, repairs, maintenance work, fences and other related activities which result in minor soil erosion) conducted outside of the 25 foot buffer along the banks of all State waters requiring a buffer and outside of the 50 foot buffer along the banks of all State waters classified as 'trout streams' requiring a buffer on individual residential lots sold to homeowners where all planned construction activities on that lot have been completed and have undergone final stabilization.
- **2. Mixed Stormwater Discharges.** This permit may only authorize a stormwater discharge from a construction site or construction activities mixed with a stormwater discharge from an industrial source or activity other than construction where:
  - a. the industrial source or activity other than construction is located on the same site as the construction activity and is an integral part of the construction activity;
  - b. the stormwater discharges associated with industrial activity from the areas of the site where construction activities are occurring are in compliance with the terms of this permit; and

- c. stormwater discharges associated with industrial activity from the areas of the site where industrial activity other than construction are occurring are covered by a different NPDES general permit or individual permit authorizing such discharges and the discharges are in compliance with a different NPDES permit.
- **3. Limitations on Coverage.** The following stormwater discharges from construction sites are not authorized by this permit:
  - a. stormwater discharges associated with an industrial activity that originate from the site after construction activities have been completed and the site has undergone final stabilization;
  - b. discharges that are mixed with sources of non-stormwater other than discharges which are identified in Part III.A.2. of this permit and which are in compliance with Part IV.D.7. (non-stormwater discharges) of this permit;
  - c. stormwater discharges associated with industrial activity that are subject to an existing NPDES individual or general permit. Such discharges may be authorized under this permit after an existing permit expires provided the existing permit did not establish numeric limitations for such discharges; and
  - d. stormwater discharges from construction sites that the Director (EPD) has determined to be or may reasonably be expected to be contributing to a violation of a water quality standard.
- **4. Compliance with Water Quality Standards.** No discharges authorized by this permit shall cause violations of Georgia's in-stream water quality standards as provided by the Rules and Regulations for Water Quality Control, Chapter 391-3-6-.03.

#### D. Authorization.

- 1. Any person desiring coverage under this permit as either a primary permittee, a secondary permittee or a tertiary permittee must submit a Notice of Intent (NOI) to the EPD and the NOI must be received by the EPD in accordance with the requirements of Part II, using the electronic submittal service provided by the EPD, in order for stormwater discharges from construction sites to be authorized. A Notice of Intent for secondary permittee coverage can be submitted either concurrently with or after the submittal of a Notice of Intent by the primary permittee.
- 2. Unless notified by the Director to the contrary, a permittee (either primary, secondary or tertiary) who submits an NOI in accordance with the requirements of this permit is authorized to discharge stormwater from construction sites under the terms and conditions of this permit fourteen (14) days after the date that the NOI is submitted and confirmation is received. The Director may deny coverage under this permit and require submittal of an application for an individual NPDES permit or alternative general NPDES permit based on a review of the NOI or

other information. Should the Director deny coverage under this permit, coverage under this permit is authorized until the date specified in the notice of denial by the Director.

- 3. Where a new primary or secondary permittee is to begin work on-site after an NOI for the facility/construction site has been submitted, that new primary or secondary permittee must submit a new NOI in accordance with Part II. A secondary permittee is not required to submit a new NOI or re-submit an NOI when a new primary permittee is named.
- **E. Continuing Obligations of Permittees.** Unless and until responsibility for a site covered under this permit is properly terminated or ownership changes according to the terms of the permit, the current permittee remains responsible for compliance with all applicable terms of the permit and for any violations of said terms.

# Part II. NOTICE OF INTENT REQUIREMENTS

#### A. Deadlines for Notification.

- 1. Except as provided in Part II.A.2., II.A.3. and II.A.5., Owners or Operators or both who intend to obtain coverage under this general permit for stormwater discharges from a construction site (where construction activities begin after issuance of this permit), shall submit a Notice of Intent (NOI) in accordance with the requirements of this Part at least fourteen (14) days prior to the commencement of construction activities.
- 2. For sites where construction activities, subject to this permit, are occurring on or before the effective date of this permit, the Owner or Operator or both shall submit a re-issuance NOI for an existing construction site in accordance with the requirements of this part no later than ninety (90) days after the effective date of this permit. Failure to comply with this requirement shall constitute a violation of the Georgia Water Quality Control Act for each day until the Owner or Operator or both submit an initial NOI for a new construction site in accordance with Part II.A.1., comply with the special conditions in Part III., prepare and submit a new Erosion, Sedimentation and Pollution Control Plan in accordance with Part IV., and pay all applicable fees in accordance with Part II.D.
- 3. A discharger is not precluded from submitting an NOI in accordance with the requirements of this part after the dates provided in Parts II.A.1. or II.A.2. of this permit. In such instances, EPD may bring an enforcement action for failure to submit an NOI in a timely manner or for any unauthorized discharges of stormwater associated with construction activity that have occurred on or after the dates specified in Part II.A.1. and II.A.2.
- 4. Where an Owner or an Operator or both changes after an NOI has been filed, the subsequent Owner or Operator or both must submit a modification NOI in accordance with this Part by the earlier to occur of (a) seven (7) days before beginning work at the facility/construction site or (b) thirty (30) days from acquitting legal title to the facility/construction site. In the event a lender or other secured creditor acquires legal title to the facility/construction site, such party must submit a modification NOI in accordance with this Part by the earlier to occur of (a) seven (7)

days before beginning work at the facility/construction site; or (b) thirty (30) days from acquiring legal title to the facility/construction site. Stabilization and BMP installation and/or maintenance measures of a disturbed site, by the subsequent Owner or Operator, may occur in advance of filing a new NOI, without violation of this permit. A secondary permittee is not required to submit a modification NOI when a new primary permittee is named. Failure to comply with this requirement shall constitute a violation of the Georgia Water Quality Control Act for each day until the Owner or Operator or both submit an initial NOI for a new construction site in accordance with Part II.A.1., comply with the special conditions in Part III., prepare and submit a new Erosion, Sedimentation and Pollution Control Plan in accordance with Part IV., and pay all applicable fees in accordance with Part II.D.

5. For sites where construction activities will result in land disturbance equal to or greater than one (1) acre that are required as a result of storm- or emergency-related repair work, the Owner or Operator or both shall notify the appropriate EPD District Office within three (3) days of commencement of said construction activities. The Owner or Operator or both shall submit the NOI to the appropriate EPD district office as soon as possible after the storm- or emergency-related event but no later than fourteen (14) days after the commencement of construction activities and shall submit the Plan in accordance with Part IV.A.6.

#### **B.** Notice of Intent Contents.

- **1. Primary Permittee.** A single Notice of Intent for the primary permittee (i.e., one NOI signed by the Owner or the Operator or both) shall be signed in accordance with Part V.G.1. of this permit and shall include the following information:
  - a. The project construction site name, GPS location (decimal degrees) of construction exit, construction site location (e.g., street address), common development name (if applicable), city (if applicable) and county of the construction site for which the notification is submitted. The construction site location information must be sufficient to accurately locate the construction site;
  - b. The Owner's legal name, address, telephone number and email address; and if available, the Operator's legal name, address, telephone number and email address; and if applicable, the Duly Authorized Representative's legal name and/or position name, telephone number and email address;
  - c. The name, telephone number and email address of the individual to whom the permittee has assigned the responsibility for the daily operational control (i.e., construction superintendent, etc.) of the construction site;
  - d. The name of the initial receiving water(s) or if unnamed the first named blue line stream indicated on the appropriate USGS Topographic map, and when the discharge is through a municipal separate storm sewer system (MS4), the name of the local government operating the municipal separate storm sewer system and the name of the receiving water(s) which receives the discharge from the MS4, and the permittee's

determination of whether the receiving water(s) supports warm water fisheries or is a trout stream as indicated in the Rules and Regulations for Water Quality Control, Chapter 391-3-6;

- e. The name of the receiving water(s) located within one (1) linear mile upstream of and within the same watershed as, any portion of an Impaired Stream Segment identified as "not supporting" its designated use(s) shown on Georgia's most current "305(b)/303(d) List Documents (Approved)" for the criteria violated/cause, "Bio F" (Impaired Fish Community) and/or "Bio M" (Impaired Macroinvertebrate Community), within Category 4a, 4b or 5, and the potential cause is either "NP" (nonpoint source) or "UR" (urban runoff);
- f. An estimate of project start date and completion date, a schedule for the timing of the various construction activities, the number of acres of the site on which soil will be disturbed and the surface water drainage area (if applicable). For projects that began on or before the effective date of this permit, the start date must be the actual start date of construction;
- g. The following certification shall be signed in accordance with Part V.G.1. of this permit:
  - "I certify that to the best of my knowledge and belief, that the Erosion, Sedimentation and Pollution Control Plan (Plan) was prepared by a design professional, as defined by this permit, that has completed the appropriate certification course approved by the Georgia Soil and Water Conservation Commission in accordance with the provisions of O.C.G.A. 12-7-19 and that I will adhere to the Plan and comply with all requirements of this permit."
- h. An estimate of the number of secondary permittees, if applicable;
- i. The type of construction activity category (from those listed on the NOI) conducted at the site;
- j. The location of the receiving water(s) or outfall(s) or a combination of receiving water(s) and outfall(s) to be sampled on a map or drawing of appropriate scale. When it is determined by the primary permittee that some or all of the outfall(s) will be sampled, the applicable nephelometric turbidity unit (NTU) selected from Appendix B (i.e., based upon the size of the common development construction site and the surface water drainage area) must be shown for each outfall to be sampled;
- k. NOIs may be submitted for separate phases of projects with a total planned disturbance greater than 5.0 acres, provided that each phase shall not be less than 1.0 acre. Phased NOIs shall include all documentation required by this permit for each phase, including applicable fees, and

- 1. Any other information specified on the NOI in effect at the time of submittal.
- **2. Secondary Permittee.** The Notice of Intent for each secondary permittee shall be signed in accordance with Part V.G.1. of this permit. The Notice of Intent shall include the following information:
  - a. The project construction site name, construction site location (e.g., street address), common development name (if applicable), lot number(s) (if applicable), city (if applicable) and county of the construction site for which the notification is submitted. The construction site location information must be sufficient to accurately locate the construction site;
  - b. The secondary permittee's legal name, address, telephone number and email address and if applicable, the Duly Authorized Representative's legal name and/or position name, telephone number and email address;
  - c. The name, address, telephone number and email address of the primary permittee (as shown on the primary permittee's NOI);
  - d. If this submittal is by a blanket secondary permittee, the legal name, address, telephone number and email address of the utility sub-contractor;
  - e. The name, telephone number and email address of the individual to whom the secondary permittee has assigned the responsibility for the daily operational control of the construction site;
  - f. The name of the initial receiving water(s) or if unnamed, the first named blue line stream indicated on the appropriate USGS Topographic map, and when the discharge is through a municipal separate storm sewer system (MS4), the name of the local government operating the municipal separate storm sewer system and the name of the receiving water(s) which receives the discharge from the MS4, and the permittee's determination of whether the receiving water(s) supports warm water fisheries or is a trout stream as indicated in the Rules and Regulations for Water Quality Control, Chapter 391-3-6;
  - g. The name of the receiving water(s) located within one (1) linear mile upstream of and within the same watershed as, any portion of an Impaired Stream Segment identified as "not supporting" its designated use(s) shown on Georgia's most current "305(b)/303(d) List Documents (Approved)" for the criteria violated/cause, "Bio F" (Impaired Fish Community) and/or "Bio M" (Impaired Macroinvertebrate Community), within Category 4a, 4b or 5, and the potential cause is either "NP" (nonpoint source) or "UR" (urban runoff);
  - h. An estimate of project start date and completion date of the construction activity by the entity making this submission, and an estimate of the number of acres of the site on

which soil will be disturbed by the entity making this submission. For projects that began on or before the effective date of this permit, the start date must be the actual start date of construction;

- i. A certification that the provisions of the primary permittee's Erosion, Sedimentation and Pollution Control Plan applicable to the secondary permittee's activities will be adhered to while conducting any construction activity at this site. (A copy of the Plans should not be included with the NOI submission by the secondary permittee);
- j. The type of construction activity category (from those listed on the NOI) conducted at the site for this submission;
- k. Any other information specified on the NOI in effect at the time of submittal; and
- l. As an alternative to submitting a project specific NOI in accordance with subparts a. through k. above, a utility company may submit an annual Blanket Notice of Intent covering all construction activities within common developments statewide on or before January 15 of the year in which coverage is desired, but in no case less than seven (7) days before commencement of construction activities. The Blanket NOI will contain the information contained in subparts b, d, i and j above. A copy of the Blanket NOI or equivalent written contact information shall be provided to the primary permittee no less than seven (7) days prior to the commencement of construction activities by the secondary permittee at each site. The primary permittee shall provide appropriate means for posting this information or otherwise making it publicly accessible.
- **3. Tertiary Permittee.** The Notice of Intent for each tertiary permittee shall be signed in accordance with Part V.G.1. of this permit and shall include the following information:
  - a. The project construction site name, GPS location (decimal degrees) of construction exit, construction site location (e.g., street address), common development name (if applicable), lot number(s) (if applicable), city (if applicable) and county of the construction site for which the notification is submitted. The construction site location information must be sufficient to accurately locate the construction site;
  - b. The Owner's legal name, address, telephone number and email address; and if available, the Operator's legal name, address, telephone number and email address; and if applicable, the Duly Authorized Representative's legal name and/or position name, telephone number and email address;
  - c. If available, the original primary permittee's legal name, address, telephone number and email address;
  - d. The name, telephone number and email address of the individual to whom the permittee has assigned the responsibility for the daily operational control (i.e., construction superintendent, etc.) of the construction site;

- e. The name of the initial receiving water(s) or if unnamed, the first named blue line stream indicated on the appropriate USGS Topographic map, and when the discharge is through a municipal separate storm sewer system (MS4), the name of the local government operating the municipal separate storm sewer system and the name of the receiving water(s) which receives the discharge from the MS4, and the permittee's determination of whether the receiving water(s) supports warm water fisheries or is a trout stream as indicated in the Rules and Regulations for Water Quality Control, Chapter 391-3-6:
- f. The name of the receiving water(s) located within one (1) linear mile upstream of and within the same watershed as, any portion of an Impaired Stream Segment identified as "partially supporting" or "not supporting" its designated use(s) shown on Georgia's most current "305(b)/303(d) List Documents (Approved)" listed for Biota due to sediment (i.e., "Bio F" or "Bio M") and the potential cause is either "NP" (nonpoint source) or "UR" (urban runoff). This requirement of this permit is not applicable to tertiary permittees with a Plan(s) for a typical individual lot(s), if the total land disturbance within the construction site is less than five (5) acres and the total land disturbance within each individual lot is less than one (1) acre;
- g. An estimate of project start date and completion date, a schedule for the timing of the various construction activities, the number of acres of the site on which soil will be disturbed and the surface water drainage area (if applicable);
- h. The following certification shall be signed in accordance with Part V.G.1. of this permit:
  - "I certify that to the best of my knowledge and belief, that the Erosion, Sedimentation and Pollution Control Plan (Plan) was prepared by a design professional, as defined by this permit, that has completed the appropriate certification course approved by the Georgia Soil and Water Conservation Commission in accordance with the provisions of O.C.G.A. 12-7-19 and that I will adhere to the Plan and comply with all requirements of this permit."
- i. The type of construction activity category (from those listed on the NOI) conducted at the site;
- j. The location of the receiving water(s) or outfall(s) or a combination of receiving water(s) and outfall(s) to be sampled on a map or drawing of appropriate scale. When it is determined by the tertiary permittee that some or all of the outfall(s) will be sampled, the applicable nephelometric turbidity unit (NTU) selected from Appendix B (i.e., based upon the size of the construction site and the surface water drainage area) must be shown for each outfall to be sampled;

- k. NOIs may be submitted for separate phases of projects with a total planned disturbance greater than 5.0 acres, provided that each phase shall not be less than 1.0 acre. Phased NOIs shall include all documentation required by this permit for each phase; and
- 1. Any other information specified on the NOI in effect at the time of submittal.
- **C. Notice of Intent Submittal.** NOIs are to be submitted to EPD using the electronic submittal service provided by EPD and a copy to the Local Issuing Authority in jurisdictions authorized to issue a Land Disturbance Activity permit for the permittee's construction site pursuant to O.C.G.A. 12-7-1, et seq. The permittee shall retain a copy of the proof of submittal at the construction site or the proof of submittal shall be readily available at a designated location from commencement of construction until such time as a Notice of Termination (NOT) is submitted in accordance with Part VI.
- **D. Fees.** Any applicable fees shall be submitted by the **Primary Permittee** in accordance with Rules and Regulations for Water Quality Control (Rules) promulgated by the Board of Natural Resources. By submitting an NOI for coverage under this permit the primary permittee agrees to pay any fees required, now or in the future, by such Rules authorized under O.C.G.A. Section 12-5-23(a)(5)(A), which allows the Board of Natural Resources to establish a fee system. Fees may be assessed on land disturbing activity proposed to occur on or after the effective date of this permit and shall be paid in accordance with such Rules.
- **E. Renotification.** Upon issuance of a new or different general permit for some or all of the stormwater discharges covered by this permit, the permittee is required to notify the EPD of their intent to be covered by the new or different general permit. The permittee must submit a renewal Notice of Intent (NOI) in accordance with the notification requirements of the new or different general permit.

# PART III. SPECIAL CONDITIONS, MANAGEMENT PRACTICES, PERMIT VIOLATIONS AND OTHER LIMITATIONS

#### A. Prohibition on Non-Stormwater Discharges.

- 1. Except as provided in Part I.C.2. and III.A.2., all discharges covered by this permit shall be composed entirely of stormwater.
- 2. The following non-stormwater discharges may be authorized by this permit provided the non-stormwater component of the discharge is explicitly listed in the Erosion, Sedimentation and Pollution Control Plan and is in compliance with Part IV.D.7.; discharges from fire fighting activities; fire hydrant flushing; potable water sources including water line flushing; irrigation drainage; air conditioning condensate; springs; uncontaminated ground water; and foundation or footing drains where flows are not contaminated with process materials or pollutants.
- 3. This permit does not authorize the discharge of soaps or solvents used in vehicle and equipment washing.

4. This permit does not authorize the discharge of wastewater from washout and cleanout of stucco, paint, form release oils, curing compounds and other construction materials.

# B. Releases in Excess of Reportable Quantities.

- 1. The discharge of hazardous substances or oil in the stormwater discharge(s) from a site shall be prevented. This permit does not relieve the permittee of the reporting requirements of Georgia's Oil or Hazardous Material Spills or Releases Act (O.C.G.A. §§12-14-2, et seq.), 40 CFR Part 117 and 40 CFR Part 302. Where a release containing a hazardous substance in an amount equal to or in excess of a reporting quantity established under either Georgia's Oil or Hazardous Material Spills or Releases Act (O.C.G.A. §§12-14-2, et seq.), 40 CFR 117 or 40 CFR 302 occurs during a 24 hour period, the permittee is required to notify EPD at (404) 656-4863 or (800) 241-4113 and the National Response Center (NRC) at (800) 424-8802 in accordance with the requirements of Georgia's Oil or Hazardous Material Spills or Releases Act (O.C.G.A. §§12-14-2, et seq.), 40 CFR 117 and 40 CFR 302 as soon as he/she has knowledge of the discharge.
- 2. This permit does not authorize the discharge of hazardous substances or oil resulting from an on-site spill.

# C. Discharges into, or within One Mile Upstream of and within the Same Watershed as, Any Portion of a Biota Impaired Stream Segment.

The requirements of Part III.C. of this permit are not applicable to utility companies and utility contractors if they are secondary permittees provided that the utility companies and utility contractors implement the applicable best management practices detailed in the primary permittee's Plan. The requirements of Part III.C. of this permit are not applicable to tertiary permittees with a Plan(s) for a typical individual lot(s), if the total land disturbance within the construction site is less than five (5) acres and the total land disturbance within each individual lot is less than one (1) acre.

Any permittee who intends to obtain coverage under this permit for stormwater discharges associated with construction activity into an Impaired Stream Segment, or within one (1) linear mile upstream of and within the same watershed as, any portion of an Impaired Stream Segment identified as "not supporting" its designated use(s), as shown on Georgia's most current "305(b)/303(d) List Documents (Approved)" at the time of NOI submittal, must satisfy the requirements of Part III.C. of this permit if the Impaired Stream Segment has been listed for criteria violated/cause, "Bio F" (Impaired Fish Community) and/or "Bio M" (Impaired Macroinvertebrate Community), within Category 4a, 4b or 5, and the potential cause is either "NP" (nonpoint source) or "UR" (urban runoff). Those discharges that are located within one (1) linear mile of an Impaired Stream Segment, but are not located within the watershed of any portion of that stream segment, are excluded from this requirement. Georgia's "305(b)/303(d) List Documents (Approved)" can be viewed on the EPD website.

- 1. If a Total Maximum Daily Load (TMDL) Implementation Plan for sediment has been finalized at least six (6) months prior to the permittee's submittal of the NOI, the Erosion, Sedimentation and Pollution Control Plan (Plan) must address any site-specific conditions or requirements included in the TMDL Implementation Plan that are applicable to the permittee's discharge(s) to the Impaired Stream Segment within the timeframe specified in the TMDL Implementation Plan establishes a specific numeric wasteload allocation that applies to a permittee's discharge(s) to the Impaired Stream Segment, then the permittee must incorporate that allocation into the Erosion, Sedimentation and Pollution Control Plan and implement all necessary measures to meet that allocation. A list of TMDL Implementation Plans can be viewed on the EPD website.
- 2. In order to ensure that the permittee's discharge(s) do not cause or contribute to a violation of State water quality standards, the Plan must include at least four (4) of the following best management practices (BMPs) for those areas of the site which discharge to the Impaired Stream Segment:
  - a. During all construction activities as defined in this permit, double the width of the 25 foot undisturbed vegetated buffer along all State waters requiring a buffer and the 50 foot undisturbed vegetated buffer along all State waters classified as "trout streams" requiring a buffer. During construction activities, EPD will not grant variances to any such buffers that are increased in width pursuant to this section.
  - b. Increase all temporary sediment basins and retrofitted stormwater management basins to provide sediment storage of at least 3600 cubic feet (134 cubic yards) per acre drained.
  - c. Use baffles in all temporary sediment basins and retrofitted stormwater management basins to at least double the conventional flow path length to the outlet structure.
  - d. A large sign (minimum 4 feet x 8 feet) must be posted on site by the actual start date of construction. The sign must be visible from a public roadway. The sign must identify the following: (1) the construction site, (2) the permittee(s), (3) the contact person(s) along with their telephone number(s), and (4) the permittee-hosted website where the Plan can be viewed. The permittee-hosted website where the Plan can be viewed must be provided on the submitted NOI. The sign must remain on site and the Plan must be available on the provided website until a NOT has been submitted.
  - e. Use flocculants or coagulants and/or mulch to stabilize all areas left disturbed for more than seven (7) calendar days in accordance with Part III.D.1. of this permit.
  - f. Conduct turbidity sampling after every rain event of 0.5 inch or greater within any 24 hour period, recognizing the exceptions specified in Part IV.D.6.d. of this permit.
  - g. Comply with the applicable end-of-pipe turbidity effluent limit, without the "BMP defense" as provided for in O.C.G.A. 12-7-6(a)(1).

- h. Reduce the total planned site disturbance to less than 50% impervious surfaces (excluding any State-mandated buffer areas from such calculations). All calculations must be included on the Plan.
- i. Limit the amount of disturbed area at any one time to no greater than 25 acres or 50% of the total planned site, whichever is less. All calculations must be included on the Plan.
- j. Use "Dirt II" techniques available on the EPD website, to model and manage construction stormwater runoff (including sheet flow). All calculations must be included on the Plan.
- k. Add appropriate organic soil amendments (e.g., compost) and conduct pre- and post-construction soil sampling to a depth of six (6) inches to document improved levels of soil carbon after final stabilization of the construction site.
- l. Use mulch filter berms, in addition to a silt fence, on the site perimeter wherever construction stormwater (including sheet flow) may be discharged. Mulch filter berms cannot be placed in waterways or areas of concentrated flow.
- m. Use appropriate erosion control slope stabilization instead of concrete in all construction stormwater ditches and storm drainages designed for a 25 year, 24 hour rainfall event.
- n. Use flocculants or coagulants under a passive dosing method (e.g., flocculant blocks) within all construction stormwater ditches and storm drainages that feed into temporary sediment basins and retrofitted management basins.
- o. Install sod for a minimum 20 foot width (in lieu of seeding) after final grade has been achieved, along the site perimeter wherever construction stormwater (including sheet flow) may be discharged.
- p. Conduct soil tests to identify and to implement site-specific fertilizer needs.
- q. Certified personnel shall conduct inspections at least twice every seven (7) calendar days and within 24 hours of the end of the storm that is 0.5 inches rainfall or greater in accordance with Part IV.D.4.a.(3).(a)–(c), Part IV.D.4.b.(3).(a)–(c) or Part IV.D.4.c.(3).(a)–(c) of this permit, as applicable.
- r. Apply the appropriate compost blankets (minimum depth 1.5 inches) to protect soil surfaces until vegetation is established during the final stabilization phase of the construction activity.
- s. Use alternative BMPs whose performance has been documented to be superior to conventional BMPs as certified by a Design Professional (unless disapproved by EPD or the Georgia Soil and Water Conservation Commission).

- t. Limit the total planned site disturbance to less than 15% impervious surfaces (excluding any State mandated buffer areas from such calculations). All calculations must be included in the Plan.
- u. Conduct inspections during the intermediate grading and drainage BMP phase and during the final BMP phase of the project by the design professional who prepared the Plan in accordance with Part IV.A.5. of the permit.
- v. Install Post Construction BMPs (e.g., runoff reduction BMPs) which remove 80% TSS as outlined in the Georgia Stormwater Management Manual known as the Blue Book or an equivalent or more stringent design manual.

# D. Management Practices and Permit Violations.

- 1. Best management practices, as set forth in this permit, are required for all construction activities, and must be implemented in accordance with the design specifications contained in the "Manual for Erosion and Sediment Control in Georgia" (Manual) published by the Georgia Soil and Water Conservation Commission as of January 1 of the year in which the land-disturbing activity was permitted to prevent or reduce the pollution of waters of Georgia. Proper design, installation, and maintenance of best management practices shall constitute a complete defense to any action by the Director or to any other allegation of noncompliance with Part III.D.4. and Part III.D.5.
- 2. Except as required to install the initial sediment storage requirements and perimeter control BMPs as described in Part IV.D.3., the initial sediment storage requirements and perimeter control BMPs must be installed and implemented prior to conducting any other construction activities (e.g., clearing, grubbing and grading) within the construction site or when applicable, within phased sub-parts or segments of the construction site. Failure to comply shall constitute a violation of this permit for each day on which construction activities occur. The design professional who prepared the Plan must inspect the initial sediment storage requirements and perimeter control BMPs in accordance with Part IV.A.5. within seven (7) days after installation.
- 3. Failure to properly design, install, or maintain best management practices shall constitute a violation of this permit for each day on which such failure occurs. BMP maintenance as a result of the permittee's routine inspections shall not be considered a violation for the purposes of this paragraph. If during the course of the permittee's routine inspection BMP failures are observed which have resulted in sediment deposition into Waters of the State, the permittee shall correct the BMP failures and shall submit a summary of the violations to EPD in accordance with Part V.A.2. of this permit.
- 4. A discharge of stormwater runoff from disturbed areas where best management practices have not been properly designed, installed, and maintained shall constitute a separate violation for each day on which such discharge results in the turbidity of receiving water(s) being increased by more than ten (10) nephelometric turbidity units for waters classified as trout streams or more

than twenty-five (25) nephelometric turbidity units for waters supporting warm water fisheries, regardless of a permittee's certification under Part II.B.1.j. and Part II.B.3.j.

- 5. When the permittee has elected to sample outfall(s), the discharge of stormwater runoff from disturbed areas where best management practices have not been properly designed, installed, and maintained shall constitute a separate violation for each day on which such condition results in the turbidity of the discharge exceeding the value selected from Appendix B applicable to the construction site. As set forth therein, the nephelometric turbidity unit (NTU) value shall be selected from Appendix B based upon the size of the construction site, the surface water drainage area and whether the receiving water(s) supports warm water fisheries or is a trout stream as indicated in the Rules and Regulations for Water Quality Control, Chapter 391-3-6.
- 6. Whenever a permittee finds that a BMP has failed or is deficient (beyond routine maintenance) and has resulted in sediment deposition into waters of the State, the permittee shall immediately take all reasonable steps to address the condition, including cleaning up any contaminated surfaces so the material will not discharge in subsequent storm events. The permittee shall submit a summary of the violations to EPD in accordance with Part V.A.2. of this permit and shall correct such BMP as follows:
  - a. When the repair does not require a new or replacement BMP or significant repair, the BMP failure or deficiency must be repaired within two (2) business days from the time of discovery;
  - b. When the repair requires a new or replacement BMP or significant repair, the installation of the new or modified BMP must be completed and the BMP must be operational by no later than seven (7) days from the time of discovery. If it is infeasible to complete the installation or repair within seven (7) days, the permittee must document why it is infeasible to complete the installation or repair within the seven (7) day timeframe and document the schedule for installing or repairing the BMPs and making the BMPs operational as soon as feasible after the seven (7) day timeframe.

## Part IV. EROSION, SEDIMENTATION AND POLLUTION CONTROL PLAN

A site-specific Erosion, Sedimentation and Pollution Control Plan (Plan) shall be designed, installed and maintained for the phase or phases of the common development covered by this permit. The Erosion, Sedimentation and Pollution Control Plan must be prepared by a design professional as defined by this permit. All persons involved in Plan preparation shall have completed the appropriate certification course, pursuant to O.C.G.A. 12-7-19(b), approved by the Georgia Soil and Water Conservation Commission. The design professional preparing the Plan must include and sign the following certification in the Plan:

"I certify that the permittee's Erosion, Sedimentation and Pollution Control Plan provides for an appropriate and comprehensive system of best management practices required by the Georgia Water Quality Control Act and the document "Manual for Erosion and Sediment Control in Georgia" (Manual) published by the Georgia Soil and Water Conservation Commission as of January 1 of the year in which the land-disturbing activity was permitted, provides for the sampling of the receiving water(s) or the sampling of the stormwater outfalls and that the designed system of best management practices and sampling methods is expected to meet the requirements contained in the General NPDES Permit No. GAR100003."

The Plan shall include any additional certifications regarding the design professional's site visit in accordance with the Rules for Erosion and Sedimentation Control promulgated by the Board of Natural Resources:

"I certify under penalty of law that this Plan was prepared after a site visit to the locations described herein by myself or my authorized agent, under my supervision."

The Plan shall include, as a minimum, best management practices, including sound conservation and engineering practices to prevent and minimize erosion and resultant sedimentation, which are consistent with, and no less stringent than, those practices contained in the "Manual for Erosion and Sediment Control in Georgia" (Manual) published by the Georgia Soil and Water Conservation Commission as of January 1 of the year in which the land-disturbing activity was permitted and O.C.G.A. 12-7-6, as well as the following:

- (i). Except as provided in Part IV.(iii). below, no construction activities shall be conducted within a 25 foot buffer along the banks of all State waters, as measured horizontally from the point where vegetation has been wrested by normal stream flow or wave action, except where the Director has determined to allow a variance that is at least as protective of natural resources and the environment in accordance with the provisions of O.C.G.A. 12-7-6, or where a drainage structure or a roadway drainage structure must be constructed, provided that adequate erosion control measures are incorporated in the project plans and specifications and are implemented, or along any ephemeral stream, or where bulkheads and seawalls must be constructed to prevent the erosion of the shoreline on Lake Oconee and Lake Sinclair. The buffer shall not apply to the following activities provided that adequate erosion control measures are incorporated into the project plans and specifications and are implemented:
  - (1) public drinking water system reservoirs;
  - (2) stream crossings for water and sewer lines, provided that the stream crossings occur at an angle, as measured from the point of crossing, within 25 degrees of perpendicular to the stream and cause a width of disturbance of not more than 50 feet within the buffer, and native riparian vegetation is re-established in any bare or disturbed areas within the buffer;
  - (3) buffer crossing for fences, provided that the crossings occur at an angle, as measured from the point of crossing, within 25 degrees of perpendicular to the stream and cause a width of disturbance of not more than 50 feet within the buffer, and native riparian vegetation is re-established in any bare or disturbed areas within the buffer; and
  - (4) stream crossings for aerial utility lines, provided that: (a) the new utility line right-of-way width does not exceed 100 linear feet, (b) utility lines are routed and constructed so as to minimize the number of stream crossings and disturbances to the buffer, (c) only trees

and tree debris are removed from within the buffer resulting in only minor soil erosion (i.e., disturbance to underlying vegetation is minimized), and (d) native riparian vegetation is re-established in any bare or disturbed areas within the buffer. The Plan shall include a description of the stream crossings with details of the buffer disturbance including area and length of buffer disturbance, estimated length of time of buffer disturbance, and justification.

- (ii). No construction activities shall be conducted within a 50 foot buffer, as measured horizontally from the point where vegetation has been wrested by normal stream flow or wave action, along the banks of any State waters classified as 'trout streams' except when approval is granted by the Director for alternate buffer requirements in accordance with the provisions of O.C.G.A. 12-7-6, or where a roadway drainage structure must be constructed; provided, however, that small springs and streams classified as 'trout streams' which discharge an average annual flow of 25 gallons per minute or less shall have a 25 foot buffer or they may be piped, at the discretion of the permittee, pursuant to the terms of a rule providing for a general variance promulgated by the Board of Natural Resources including notification of such to EPD and the Local Issuing Authority of the location and extent of the piping and prescribed methodology for minimizing the impact of such piping and for measuring the volume of water discharged by the stream. Any such pipe must stop short of the downstream permittee's property, and the permittee must comply with the buffer requirement for any adjacent trout streams. The buffer shall not apply to the following activities provided that adequate erosion control measures are incorporated into the project plans and specifications and are implemented:
  - (1) public drinking water system reservoirs;
  - (2) stream crossings for water and sewer lines, provided that the stream crossings occur at an angle, as measured from the point of crossing, within 25 degrees of perpendicular to the stream and cause a width of disturbance of not more than 50 feet within the buffer, and native riparian vegetation is re-established in any bare or disturbed areas within the buffer;
  - (3) buffer crossing for fences, provided that the crossings occur at an angle, as measured from the point of crossing, within 25 degrees of perpendicular to the stream and cause a width of disturbance of not more than 50 feet within the buffer, and native riparian vegetation is re-established in any bare or disturbed areas within the buffer; and
  - (4) stream crossings for aerial utility lines, provided that: (a) the new utility line right-of-way width does not exceed 100 linear feet, (b) utility lines are routed and constructed so as to minimize the number of stream crossings and disturbances to the buffer, (c) only trees and tree debris are removed from within the buffer resulting in only minor soil erosion (i.e., disturbance to underlying vegetation is minimized), and (d) native riparian vegetation is re-established in any bare or disturbed areas within the buffer. The Plan shall include a description of the stream crossings with details of the buffer disturbance including area and length of buffer disturbance, estimated length of time of buffer disturbance, and justification.
- (iii). Except as provided in Part IV(iv) below, no construction activities shall be conducted within a 25 foot buffer along coastal marshlands, as measured horizontally from the coastal

marshland-upland interface, as determined in accordance with Part 4 of Article 4 of Chapter 5 of Title 12, the Coastal Marshlands Protection Act of 1970, and the rules and regulations promulgated thereunder, except where the Director determines to allow a variance that is at least as protective of natural resources and the environment in accordance with the provisions of O.C.G.A. 12-7-6, or where otherwise allowed by the Director pursuant to Code Section 12-2-8, or where an alteration within the buffer area has been authorized pursuant to Code Section 12-5-286, or for maintenance of any currently serviceable structure, landscaping, or hardscaping, including bridges, roads, parking lots, golf courses, golf cart paths, retaining walls, bulkheads, and patios, provided that adequate erosion control measures are incorporated into the project plans and specifications and such measures are fully implemented, or where a drainage structure or roadway drainage structure is constructed or maintained, provided that adequate erosion control measures are incorporated into the project plans and specifications and such measures are fully implemented, or on the landward side of any currently serviceable shoreline stabilization structure, or for the maintenance of any manmade stormwater detention basin, golf course pond, or impoundment that is located entirely within the property of a single individual, partnership, or corporation, provided that adequate erosion control measures are incorporated into the project plans and specifications and such measures are fully implemented. The buffer shall not apply to the following activities provided that adequate erosion control measures are incorporated into the project plans and specifications and such measures are fully implemented:

- (1) Public drinking water system reservoirs;
- (2) Crossings for utility lines that cause a width of disturbance of not more than 50 feet within the buffer;
- (3) Any land-disturbing activity conducted pursuant to and in compliance with a valid and effective land-disturbing permit issued subsequent to April 22, 2014, and prior to December 31, 2015;
- (4) Any lot for which the preliminary plat has been approved prior to December 31, 2015 if roadways, bridges, or water and sewer lines have been extended to such lot prior to the effective date of this Act and if the requirement to maintain a 25 foot buffer would consume at least 18 percent of the high ground of the platted lot otherwise available for development;
- (5) Buffer crossings for fences, provided that the crossings occur at an angle, as measured from the point of crossing, within 25 degrees of perpendicular to the Jurisdictional Line and cause a width of disturbance of not more than 50 feet within the buffer, and vegetation is re-established in any bare or disturbed areas within the buffer; and
- (6) Crossings for aerial utility lines, provided that: (a) the new utility line right-of-way width does not exceed 100 linear feet, (b) utility lines are routed and constructed so as to minimize the number of crossings and disturbances to the buffer, (c) only trees and tree debris are removed from within the buffer resulting in only minor soil erosion (i.e., disturbance to underlying vegetation is minimized), and (d) vegetation is re-established in any bare or disturbed areas within the buffer. The Plan shall include a description of the crossings with details of the buffer disturbance including area and length of buffer disturbance, estimated length of time of buffer disturbance, and justification.

(iv). Except as provided above, for buffers required pursuant to Part IV.(i). and (ii) and (iii), no construction activities shall be conducted within a buffer and a buffer shall remain in its natural, undisturbed, state of vegetation until all land-disturbing activities on the construction site are completed. During coverage under this permit, a buffer cannot be thinned or trimmed of vegetation and a protective vegetative cover must remain to protect water quality and aquatic habitat and a natural canopy must be left in sufficient quantity to keep shade on the stream bed or marsh.

The Erosion, Sedimentation and Pollution Control Plan shall identify all potential sources of pollution which may reasonably be expected to affect the quality of stormwater discharges from the construction site. In addition, the Plan shall describe and the applicable permittee shall ensure the implementation of practices which will be used to reduce the pollutants in stormwater discharges associated with construction activity at the site and to assure compliance with the terms and conditions of this permit. The applicable permittee must implement and maintain the provisions of the Plan required under this part as a condition of this permit.

Except as provided in Part IV.A.2, a single Erosion, Sedimentation and Pollution Control Plan for a common development must be prepared by the primary permittee for all sites within the common development whether or not all of the sites within the common development are owned or operated by a single entity or by multiple entities. The Erosion, Sedimentation and Pollution Control Plan must address the best management practices for the phase or phases of the common development which includes all sites (i.e., individual home lots, out-parcels, etc) regardless of who owns or operates the individual sites.

The primary permittee must provide a copy of the Plan or applicable portions of the Plan and copy of the primary permittee's most current Notice of Intent to each secondary permittee prior to the secondary permittee conducting any construction activity. Any revisions to the Plan and/or the Notice of Intent must be provided to the secondary permittees in a timely manner. A written acknowledgment of receipt of the Plan and Notice of Intent must be made by the secondary permittee and a copy of such be retained in the primary permittee's records in accordance with Part IV.F. of this permit. If the primary permittee changes after the Plan is prepared and implemented, any subsequent primary permittee must ensure that the Plan complies with all terms and conditions of this permit and that each secondary permittee is provided with any revisions to the Plan and Notice of Intent made by the new primary permittee. A written acknowledgment of receipt of the Plan or amendments to the Plan and Notice of Intent must be made by the secondary permittee and a copy of such be retained in the new primary permittee's records in accordance with Part IV.F. of this permit.

#### A. Deadlines for Plan Preparation and Compliance.

1. Except as provided in Part IV.A.2. and Part IV.A.6., the Erosion, Sedimentation and Pollution Control Plan shall be completed prior to submitting the NOI and prior to conducting any construction activity by any permittee.

- 2. For construction activities that began on or before the effective date of this permit and were subject to regulations under the previous general permit, the permittee(s) shall continue to operate under the existing Plan.
- 3. For construction activities that begin after the effective date of this permit, the primary permittee shall be required to prepare the Plan for that phase of the common development that corresponds with the NOI being submitted and the primary and all secondary permittee(s) shall implement the applicable portion of the Plan on or before the day construction activities begin.

### 4. Additional Plan Submittals.

- a. For all projects identified under Part I.C.1.b., which begin after the effective date of this permit, in a jurisdiction where there is no certified Local Issuing Authority regulating that project, a single copy of the Plan must be submitted to the EPD Watershed Protection Branch and a second copy of the Plan must be submitted to the appropriate EPD District Office prior to or concurrent with the NOI submittal. The second copy of the Plan must be submitted electronically as a Portable Document Format (PDF) file through the electronic submittal service provided by EPD, or by return receipt certified mail or similar service as a PDF on CD-ROM or other storage device to the appropriate EPD District Office. The permittee shall retain a copy of the proof of the submittal at the construction site or the proof of submittal shall be readily available at a designated alternative location from commencement of construction until such a time as a Notice of Termination (NOT) is submitted in accordance with Part VI. The EPD Watershed Protection Branch will review Plans for deficiencies using the applicable Erosion, Sedimentation and Pollution Control Plan Checklist established by the Georgia Soil and Water Conservation Commission as of January 1 of the year in which the land-disturbing activity was permitted.
- b. For all projects where the construction activity as indicated on the existing NOI has changed, the amended Plans must be submitted in accordance with Part IV.A.4.a. In addition, the permittee must file submit a modification NOI in accordance with Part II.
- 5. For common developments that begin construction activity after the effective date of this permit, the primary permittee and tertiary permittee(s) must retain the design professional who prepared the Erosion, Sedimentation and Pollution Control Plan, or an alternative design professional approved by EPD in writing, to inspect the installation of the initial sediment storage requirements and perimeter control BMPs within seven (7) days after installation. The design professional shall determine if these BMPs have been installed and are being maintained as designed. The design professional shall report the results of the inspection to the permittee within seven (7) days and the permittee must correct all deficiencies within two (2) business days of receipt of the inspection report from the design professional unless weather related site conditions are such that additional time is required. This requirement of this permit is not applicable to tertiary permittees with a Plan(s) for a typical individual lot(s), if the total land disturbance within the construction site is less than five (5) acres and the total land disturbance within each individual lot is less than one (1) acre.

6. For storm- or emergency-related repair work, the permittee shall implement appropriate BMPs and certified personnel (provided by the primary permittee) shall inspect at least once every seven (7) calendar days and within 24 hours of the end of a storm that is 0.5 inches or greater. If the storm- or emergency-related repair work will not be completed within sixty (60) days of commencement of construction activity, a single copy of the Plan shall be submitted to EPD and the permittee shall comply with all requirements of this permit on the sixty-first (61st) day.

## **B.** Signature and Plan Review.

- 1. The Erosion, Sedimentation and Pollution Control Plan shall be signed in accordance with Part IV., and be retained on the site (or, if not possible, at a readily accessible location) which generates the stormwater discharge in accordance with Part IV.F. of this permit. The primary permittee shall ensure, as provided for elsewhere in this permit, that each secondary permittee is provided with a copy of the Plan and that the secondary permittee understands their role in implementing the Plan. The secondary permittee shall sign the Plan or the portion of the Plan applicable to their site in accordance with Part V.G.1. and the Plan or applicable portion thereof shall be retained on the site or be readily available at a designated alternate location from the date of project initiation to the date of final stabilization.
- 2. The primary permittee and tertiary permittee(s) shall make Plans available upon request to the EPD; to designated officials of the local government reviewing soil Erosion, Sedimentation and Pollution Control Plans, grading plans, or stormwater management plans; or in the case of a stormwater discharge associated with construction activity which discharges through a municipal separate storm sewer system with an NPDES permit, to the local government operating the municipal separate storm sewer system. A secondary shall make the Plan or portion of the Plan applicable to their site available upon request to the EPD; to the local government reviewing soil Erosion, Sedimentation and Pollution Control Plans, grading plans, or stormwater management plans; or in the case of a stormwater discharge associated with construction activity which discharges through a municipal separate storm sewer system with an NPDES permit, to the local government operating the municipal separate storm sewer system. The Plan must be submitted to EPD or to the local government within three business days of such notification or within an alternate time frame established by EPD.
- 3. EPD may notify the primary, secondary or tertiary permittee at any time that the Plan does not meet one or more of the minimum requirements of this Part. Within seven (7) days of such notification (or as otherwise provided by EPD), the primary or tertiary permittee shall make the required changes to the Plan and shall submit to EPD either the amended Plan or a written certification that the requested changes have been made. For sites commencing construction on or before the effective date of this permit, EPD may notify the secondary permittee at any time that the Plan does not meet one or more of the minimum requirements of this permit. Within seven (7) days of such notification (or as otherwise provided by EPD), the secondary permittee shall implement the required changes to the Plan and shall submit to EPD either the amended Plan or a written certification that the requested changes have been made. For sites commencing construction after the effective date of this permit, when EPD notifies a secondary permittee of any Plan deficiencies, the secondary permittee must notify the primary permittee within 24-hours

of the deficiencies. The primary permittee must amend the Plan in accordance with this paragraph to address those deficient BMPs within seven (7) days of being notified by the secondary permittee. When the Plan is amended, the primary permittee must notify and provide a copy of the amendment to any and all affected secondary permittees within this seven (7) day period. The secondary permittees must implement any new Plan requirements within 48-hours of notification by the primary permittee.

- C. Keeping Plans Current. The primary, secondary or tertiary permittees, as applicable, shall amend their Plan whenever there is a change in design, construction, operation, or maintenance, which has a significant effect on BMPs with a hydraulic component (i.e., those BMPs where the design is based upon rainfall intensity, duration and return frequency of storms) or if the Plan proves to be ineffective in eliminating or significantly minimizing pollutants from sources identified under Part IV.D.3. of this permit. Amendments to the Plan must be certified by a design professional as provided in this permit. Secondary permittees must notify the primary permittee within 24-hours of becoming aware of any suspected BMP designed deficiencies which are not effective in controlling the discharge of pollutants from the secondary permittee's site. The primary permittee must evaluate whether these deficiencies exist within 48-hours of such notice, and if these deficiencies are found to exist must amend the Plan in accordance with this paragraph to address those deficient BMPs within seven (7) days of being notified by the secondary permittee. When the Plan is amended, the primary permittee must notify and provide a copy of the amendment to all affected secondary permittees within this seven (7) day period. The secondary permittee(s) must implement any new Plan requirements affecting their site(s) within 48-hours of notification by the primary permittee. Notwithstanding the foregoing, the primary or tertiary permittee remains responsible for insuring that the Plan, as appropriate, meets the requirements of this permit.
- **D.** Contents of Plan. The Erosion, Sedimentation and Pollution Control Plan shall include, as a minimum, best management practices, including sound conservation and engineering practices to prevent and minimize erosion and resultant sedimentation, which are consistent with, and no less stringent than, those practices contained in the "Manual for Erosion and Sediment Control in Georgia" (Manual) published by the Georgia Soil and Water Conservation Commission as of January 1 of the year in which the land-disturbing activity was permitted, as well as the following:
- 1. Checklist. Each plan shall include a completed Erosion, Sedimentation and Pollution Control Plan Checklist established by the Georgia Soil and Water Conservation Commission (GSWCC) as of January 1 of the year in which the land-disturbing activity was permitted and amendments to the applicable Checklist as approved by the GSWCC up until the date of the NOI submittal. The applicable checklists are available on the GSWCC website.
- **2. Site description.** Each site-specific Plan shall provide a description of pollutant sources and other information as indicated:
  - a. A description of the nature of the construction activity;

- b. A detailed description and chart or timeline of the intended sequence of major activities which disturb soils for major portions of the site (i.e., initial sediment storage requirements and perimeter BMPs, clearing and grubbing activities, excavation activities, grading activities, utility activities, immediate and final stabilization activities). This requirement of this permit is not applicable to tertiary permittees with Plan(s) for a typical individual lot(s), if the total land disturbance within the construction site is less than five (5) acres and the total land disturbance within each individual lot is less than one (1) acre;
- c. Estimates of the total area of the site and the total area of the site that is expected to be disturbed by excavation, grading, or other activities;
- d. An estimate of the runoff coefficient or peak discharge flow of the site prior to the construction activities and after construction activities are completed and existing data describing the soil or the quality of any discharge from the site. This requirement of this permit is not applicable to tertiary permittees with Plan(s) for a typical individual lot(s), if the total land disturbance within the construction site is less than five (5) acres and the total land disturbance within each individual lot is less than one (1) acre;
- e. A site-specific map indicating drainage patterns and approximate slopes anticipated after major grading activities, areas of soil disturbance, an outline of areas which are not to be disturbed, the location of major structural and nonstructural controls identified in the Plan, the location of areas where stabilization practices are expected to occur, surface waters (including wetlands), and locations where stormwater is discharged to a surface water;
- f. Identify the receiving water(s) and areal extent of wetland acreage at the site; and
- g. For Plans prepared by a primary permittee for a common development, a list of the names and addresses of all secondary permittees must be included in the Plan and be amended as appropriate. These amendments are not subject to the design professional certification requirements specified in Part IV.C.
- **3. Controls.** Each Plan shall include a description of appropriate controls and measures that will be implemented at the construction site including: (1) initial sediment storage requirements and perimeter control BMPs, (2) intermediate grading and drainage BMPs, and (3) final BMPs. For construction sites where there will be no mass grading and the initial perimeter control BMPs, intermediate grading and drainage BMPs, and final BMPs are the same, the Plan may combine all of the BMPs into a single phase Plan. The Plan will include appropriate staging and access requirements for construction equipment. Plans submitted after the effective date of this permit shall limit the amount of disturbed area to no greater than 50 acres for each individual permittee (i.e., primary, secondary or tertiary permittees) at any one time, and to no more than 50 contiguous acres total at any one time, without prior written authorization from the appropriate EPD District Office according to the schedule in Appendix A of this permit. EPD will approve or disapprove such requests within 35 days of receipt. Failure of EPD to act within 35 days shall be

considered an approval of such requests. If the EPD District Office approves a request to disturb 50 acres or more at any one time, the Plan must include at least four (4) of the best management practices listed in Part III.C.2. of this permit.

The Plan will clearly describe for each major activity identified in Part IV.D.1.b. appropriate control measures and the timing during the construction process that the measures will be implemented. The primary permittee and tertiary permittee(s) are encouraged to utilize the document, Developing Your Stormwater Pollution Prevention Plan: A Guide for Construction Sites, EPA 833-R-060-04, May 2007, when preparing the Plan. The description and implementation of controls shall address the following minimum components:

#### a. Erosion and sediment controls.

- (1). Stabilization measures. A description of interim and permanent stabilization measures, including site-specific scheduling of the implementation of the measures. Site plans should ensure that existing vegetation is preserved and that disturbed portions of the site are stabilized. Stabilization measures may include: temporary seeding, permanent seeding, mulching, geotextiles, sod stabilization, vegetative buffer strips, protection of trees, preservation of mature vegetation, and other appropriate measures. A record of the dates when major grading activities occur, when construction activities temporarily or permanently cease on a portion of the site, and when stabilization measures are initiated shall be included in the Plan. Except as provided in paragraphs IV.D.3.(a).(1).(a). below, stabilization measures shall be initiated as soon as practicable in portions of the site where construction activities have temporarily or permanently ceased, but in no case more than 14 days after the construction activity in that portion of the site has temporarily or permanently ceased.
  - (a). Where the initiation of stabilization measures by the 14th day after construction activity temporarily or permanently ceases is precluded by snow cover or other adverse weather conditions, stabilization measures shall be initiated as soon as practicable.
- (2). Structural practices. A description of structural practices to divert flows from exposed soils, store flows or otherwise limit runoff and the discharge of pollutants from exposed areas of the site to the degree attainable. Such practices may include silt fences, earth dikes, drainage swales, sediment traps, check dams, subsurface drains, pipe slope drains, level spreaders, storm drain inlet protection, rock outlet protection, reinforced soil retaining systems, gabions, and temporary or permanent sediment basins. Structural practices should be placed on upland soils to the degree attainable. The installation of these devices may be subject to Section 404 of the CWA.
- (3). Sediment basins. For common drainage locations a temporary (or permanent) sediment basin providing at least 1800 cubic feet (67 cubic yards) of storage per

acre drained, or equivalent control measures, shall be provided until final stabilization of the site. The 1800 cubic feet (67 cubic yards) of storage area per acre drained does not apply to flows from off-site areas and flows from on-site areas that are either undisturbed or have undergone final stabilization where such flows are diverted around both the disturbed area and the sediment basin. For drainage locations where a temporary sediment basin providing at least 1800 cubic feet (67 cubic yards) of storage per acre drained, or equivalent controls is not attainable, sediment traps, silt fences, wood mulch berms or equivalent sediment controls are required for all side slope and down slope boundaries of the construction area. When the sediment fills to a volume at most of 22 cubic yards per acre for each acre of drainage area, the sediment shall be removed to restore the original design volume. This sediment must be properly disposed. Sediment basins may not be feasible at some construction sites. Careful consideration must be used to determine when a sediment basin cannot be used and/or 67 cubic yards of storage per acre drained is not attainable and a written justification explaining the decision(s) must be included in the Plan. Perennial and intermittent waters of the State shall not be used for temporary or permanent sediment detention.

When discharging from sediment basins and impoundments, permittees are required to utilize outlet structures that withdraw water from the surface, unless infeasible. If outlet structures that withdraw water from the surface are not feasible, a written justification explaining this decision must be included in the Plan. Outlet structures that withdraw water from the surface are temporary BMPs and must be removed prior to submitting a Notice of Termination. For construction activities where the NOI was submitted prior to January 1, 2014, this requirement of the permit is not applicable.

- (4). Alternative BMPs. The use of alternative BMPs whose performance has been documented to be equivalent or superior to conventional BMPs as certified by a Design Professional may be allowed (unless disapproved by EPD or the Georgia Soil and Water Conservation Commission).
- (5). High performance BMPs. The use of infiltration trenches, seep berms, sand filters, dry wells, flocculants or coagulants, etc. for minimizing point source discharges except for large rainfall events is encouraged.
- b. Stormwater management. A description of measures that will be installed during the construction process to control pollutants in stormwater discharges that will occur after construction operations have been completed. Structural measures should be placed on upland soils to the degree attainable. The installation of these devices may be subject to Section 404 of the CWA. This permit only addresses the installation of stormwater management measures, and not the ultimate operation and maintenance of such structures after the construction activities have been completed and the site has undergone final stabilization. Operators are only responsible for the installation and maintenance of stormwater management measures prior to final stabilization of the site, and are not

responsible for maintenance after stormwater discharges associated with construction activity have been eliminated from the site.

- (1). Such practices may include: stormwater detention structures (including wet ponds); stormwater retention structures; flow attenuation by use of open vegetated swales and natural depressions; infiltration of runoff on-site; and sequential systems (which combine several practices). The Plan shall include an explanation of the technical basis used to select the practices to control pollution where flows exceed pre-development levels.
- (2). Velocity dissipation devices shall be placed at discharge locations and along the length of any outfall channel for the purpose of providing a non-erosive velocity flow from the structure to a water course so that the natural physical and biological characteristics and functions are maintained and protected (e.g. no significant changes in the hydrological regime of the receiving water(s)).
- (3). Installation and use of green infrastructure approaches and practices that mimic natural processes and direct stormwater where it can be infiltrated, evapotranspirated or re-used with significant utilization of soils and vegetation rather than traditional hardscape collection, conveyance and storage structures are encouraged to the maximum extent practicable. Green infrastructure practices or approaches include permeable or porous paving, vegetated swales instead of curbs and gutters, green roofs, tree boxes, rain gardens, constructed wetlands, infiltration planters, vegetated median strips, protection and enhancement of riparian buffers and floodplains, and the overall reduction in site disturbance and impervious area. Design information on green infrastructure practices and other ways to manage stormwater can be found in the Georgia Stormwater Management Manual and Coastal Stormwater Supplement. Additional information on green infrastructure can be found on USEPA's website

#### c. Other controls.

- (1). Waste disposal. Locate waste collection areas away from streets, gutters, watercourses and storm drains. Waste collection areas, such as dumpsters, are often best located near construction site entrances to minimize traffic on disturbed soils. The Plan should include secondary containment around liquid waste collection areas to further minimize the likelihood of contaminated discharges. Solid materials, including building materials, shall not be discharged to waters of the State, except as authorized by a Section 404 permit.
- (2). For building materials, building products, construction wastes, trash, landscape materials, fertilizers, pesticides, herbicides, detergents, sanitary waste and other materials present on the site, provide cover (e.g. plastic sheeting, temporary roofs) to minimize the exposure of these products to precipitation and to stormwater, or a similarly effective means designed to minimize the discharge

of pollutants from these areas. Minimization of exposure is not required in cases where exposure to precipitation and to stormwater will not result in a discharge of pollutants, or where exposure of a specific material or product poses little risk to stormwater contamination (such as final products and materials intended for outdoor use).

- (3). Off-site vehicle tracking of dirt, soils, and sediments and the generation of dust shall be minimized or eliminated to the maximum extent practical. The Plan shall include the best management practice to be implemented at the site or common development.
- (4). Nothing in this permit relieves a permittee from any obligation to comply with all applicable State and local regulations of waste disposal, sanitary sewer, septic and petroleum storage systems.
- (5). The Plan shall include best management practices for the remediation of all petroleum spills and leaks as appropriate.
- (6). The Plan shall include best management practices for concrete washdown of tools, concrete mixer chutes, hoppers and the rear of vehicles. Washout of the drum at the construction site is prohibited. Additional information about best management practices for concrete washout is available at the USEPA website.
- (7). All permittees are required to minimize the discharge of pollutants from dewatering trenches and excavations. Discharges are prohibited unless managed by appropriate controls.

#### 4. Inspections.

#### a. Primary Permittee.

- (1). Each day when any type of construction activity has taken place at a primary permittee's site, certified personnel provided by the primary permittee shall inspect: (a) all areas at the primary permittee's site where petroleum products are stored, used, or handled for spills and leaks from vehicles and equipment and (b) all locations at the primary permittee's site where vehicles enter or exit the site for evidence of off-site sediment tracking. These inspections must be conducted until a Notice of Termination is submitted.
- (2). Measure and record rainfall within disturbed areas of the site that have not met final stabilization once every 24 hours except any non-working Saturday, non-working Sunday and non-working Federal holiday. The data collected for the purpose of compliance with this permit shall be representative of the monitored activity. Measurement of rainfall may be suspended if all areas of the site have

undergone final stabilization or established a crop of annual vegetation and a seeding of target perennials appropriate for the region.

- (3). Certified personnel (provided by the primary permittee) shall inspect the following at least once every seven (7) calendar days and within 24 hours of the end of a storm that is 0.5 inches rainfall or greater (unless such storm ends after 5:00 PM on any Friday or on any non-working Saturday, non-working Sunday or any non-working Federal holiday in which case the inspection shall be completed by the end of the next business day and/or working day, whichever occurs first): (a) disturbed areas of the primary permittee's construction site; (b) areas used by the primary permittee for storage of materials that are exposed to precipitation; and (c) structural control measures. Erosion and sediment control measures identified in the Plan applicable to the primary permittee's site shall be observed to ensure that they are operating correctly. Where discharge locations or points are accessible, they shall be inspected to ascertain whether erosion control measures are effective in preventing significant impacts to receiving water(s). For areas of a site that have undergone final stabilization or established a crop of annual vegetation and a seeding of target perennials appropriate for the region, the permittee must comply with Part IV.D.4.a.(4). These inspections must be conducted until a Notice of Termination is submitted.
- (4). Certified personnel (provided by the primary permittee) shall inspect at least once per month during the term of this permit (i.e., until a Notice of Termination is submitted to EPD) the areas of the site that have undergone final stabilization or established a crop of annual vegetation and a seeding of target perennials appropriate for the region. These areas shall be inspected for evidence of, or the potential for, pollutants entering the drainage system and the receiving water(s). Erosion and sediment control measures identified in the Plan shall be observed to ensure that they are operating correctly. Where discharge locations or points are accessible, they shall be inspected to ascertain whether erosion control measures are effective in preventing significant impacts to receiving water(s).
- (5). Based on the results of each inspection, the site description and the pollution prevention and control measures identified in the Erosion, Sedimentation and Pollution Control Plan, the Plan shall be revised as appropriate not later than seven (7) calendar days following each inspection. Implementation of such changes shall be made as soon as practical but in no case later than seven (7) calendar days following each inspection. The primary permittee must amend the Plan in accordance with Part IV.D.4.b.(5). when a secondary permittee notifies the primary permittee of any Plan deficiencies.
- (6). A report of each inspection that includes the name(s) of certified personnel making each inspection, the date(s) of each inspection, construction phase (i.e., initial, intermediate or final), major observations relating to the implementation of the Erosion, Sedimentation and Pollution Control Plan, and actions taken in

accordance with Part IV.D.4.a.(5). of the permit shall be made and retained at the site or be readily available at a designated alternate location until the entire site or that portion of a construction site that has been phased has undergone final stabilization and a Notice of Termination is submitted to EPD. Such reports shall be readily available by end of the second business day and/or working day and shall identify all incidents of best management practices that have not been properly installed and/or maintained as described in the Plan. Where the report does not identify an incident, the inspection report shall contain a statement that the best management practices are in compliance with the Erosion, Sedimentation and Pollution Control Plan. The report shall be signed in accordance with Part V.G.2. of this permit.

## b. Secondary Permittee.

- (1). Each day when any type of construction activity has taken place at a secondary permittee's site, certified personnel provided by the secondary permittee shall inspect: (a) all areas used by the secondary permittee where petroleum products are stored, used, or handled for spills and leaks from vehicles and equipment; and (b) all locations at the secondary permittee site where that permittee's vehicles enter or exit the site for evidence of off-site sediment tracking. These inspections must be conducted until a Notice of Termination is submitted. This paragraph is not applicable to utility companies and utility contractors if they are secondary permittees.
- (2). Certified personnel (provided by the utility companies and utility contractors if they are secondary permittees) shall inspect the following each day any type of construction activity has taken place at the construction site: (a) areas of the construction site disturbed by the utility companies and utility contractors that have not undergone final stabilization or established a crop of annual vegetation and a seeding of target perennials appropriate for the region; (b) areas used by the utility companies and utility contractors for storage of materials that are exposed to precipitation that have not undergone final stabilization or established a crop of annual vegetation and a seeding of target perennials appropriate for the region or established a crop of annual vegetation and a seeding of target perennials appropriate for the region; and (c) structural control measures. Erosion and sediment control measures identified in the Plan applicable to the utility companies and utility contractors' construction activities shall be observed to ensure that they are operating correctly. Where discharge locations or points are accessible, they shall be inspected to ascertain whether erosion control measures are effective in preventing significant impacts to receiving water(s). This paragraph is not applicable to utility companies and utility contractors when they are secondary permittees performing service line installations or when conducting repairs on existing line installations.

- (3). Certified personnel (provided by the secondary permittee) shall inspect the following at least once every seven calendar days and within 24 hours of the end of a storm that is 0.5 inches rainfall or greater (unless such storm ends after 5:00 PM on any Friday or on any non-working Saturday, non-working Sunday or any non-working Federal holiday in which case the inspection shall be completed by the end of the next business day and/or working day, whichever occurs first): (a) disturbed areas of the secondary permittee's construction site; (b) areas used by the secondary permittee for storage of materials that are exposed to precipitation; and (c) structural control measures. Erosion and sediment control measures identified in the Plan applicable to the secondary permittee's site shall be observed to ensure that they are operating correctly. Where discharge locations or points are accessible, they shall be inspected to ascertain whether erosion control measures are effective in preventing significant impacts to receiving water(s). For areas of a site that have undergone final stabilization or established a crop of annual vegetation and a seeding of target perennials appropriate for the region, the permittee must comply with Part IV.D.4.b.(4). These inspections must be conducted until a Notice of Termination is submitted. This paragraph is not applicable to utility companies and utility contractors if they are secondary permittees.
- (4). Certified personnel (provided by the secondary permittee) shall inspect at least once per month during the term of this permit (i.e., until a Notice of Termination is submitted to EPD) the areas of their sites that have undergone final stabilization or established a crop of annual vegetation and a seeding of target perennials appropriate for the region. These areas shall be inspected for evidence of, or the potential for, pollutants entering the drainage system and the receiving water(s). Erosion and sediment control measures identified in the Plan shall be observed to ensure that they are operating correctly. Where discharge locations or points are accessible, they shall be inspected to ascertain whether erosion control measures are effective in preventing significant impacts to receiving water(s). This paragraph is not applicable to utility companies and utility contractors if they are secondary permittees.
- (5). Based on the results of each inspection, the secondary permittee must notify the primary permittee within 24-hours of any suspected BMP design deficiencies. The primary permittee must evaluate whether these deficiencies exist within 48-hours of such notice, and if these deficiencies are found to exist must amend the Plan in accordance with Part IV.C. of this permit to address those deficient BMPs within seven (7) days of being notified by the secondary permittee. When the Plan is amended, the primary permittee must notify and provide a copy of the amendment to all affected secondary permittee(s) within this seven (7) day period. The secondary permittees must implement any new Plan requirements affecting their site(s) within 48-hours of notification by the primary permittee.

(6). A report of each inspection that includes the name(s) of certified personnel making each inspection, the date(s) of each inspection, construction phase (i.e., initial, intermediate or final), major observations relating to the implementation of the Erosion, Sedimentation and Pollution Control Plan, and actions taken in accordance with Part IV.D.4.b.(5). of the permit shall be made and retained at the site or be readily available at a designated alternate location until the entire site has undergone final stabilization and a Notice of Termination is submitted to EPD. Such reports shall be readily available by the end of the second business day and /or working day and shall identify all incidents of best management practices that have not been properly installed and/or maintained as described in the Plan. Where the report does not identify any incidents, the inspection report shall contain a certification that the best management practices are in compliance with the Erosion, Sedimentation and Pollution Control Plan. The report shall be signed in accordance with Part V.G.2. of this permit. This paragraph is not applicable to utility companies and utility contractors if they are secondary permittees performing only service line installations or when conducting repairs on existing line installations.

## c. Tertiary Permittee.

- (1). Each day when any type of construction activity has taken place at a tertiary permittee's site, certified personnel provided by the tertiary permittee shall inspect: (a) all areas used by the tertiary permittee where petroleum products are stored, used, or handled for spills and leaks from vehicles and equipment; and (b) all locations at the tertiary permittee site where that permittee's vehicles enter or exit the site for evidence of off-site sediment tracking. These inspections must be conducted until a Notice of Termination is submitted. This paragraph is not applicable to utility companies and utility contractors performing only service line installations or when conducting repairs on existing line installations.
- (2). Measure and record rainfall within disturbed areas of the site that have not met final stabilization once every 24 hours except any non-working Saturday, non-working Sunday and non-working Federal holiday. The data collected for the purpose of compliance with this permit shall be representative of the monitored activity. Measurement of rainfall may be suspended if all areas of the site have undergone final stabilization or established a crop of annual vegetation and a seeding of target perennials appropriate for the region.
- (3). Certified personnel (provided by the tertiary permittee) shall inspect at least the following once every seven calendar days and within 24 hours of the end of a storm that is 0.5 inches rainfall or greater (unless such storm ends after 5:00 PM on any Friday or on any non-working Saturday, non-working Sunday or any non-working Federal holiday in which case the inspection shall be completed by the end of the next business day and/or working day, whichever occurs first): (a) disturbed areas of the tertiary permittee's construction site; (b) areas used by the

tertiary permittee for storage of materials that are exposed to precipitation; and (c) structural control measures. Erosion and sediment control measures identified in the Plan applicable to the tertiary permittee's site shall be observed to ensure that they are operating correctly. Where discharge locations or points are accessible, they shall be inspected to ascertain whether erosion control measures are effective in preventing significant impacts to receiving water(s). For areas of a site that have undergone final stabilization or established a crop of annual vegetation and a seeding of target perennials appropriate for the region, the permittee must comply with Part IV.D.4.c.(4). These inspections must be conducted until a Notice of Termination is submitted. This paragraph is not applicable to utility companies and utility contractors performing only service line installations or when conducting repairs on existing line installations.

- (4). Certified personnel (provided by the tertiary permittee) shall inspect at least once per month during the term of this permit (i.e., until a Notice of Termination is submitted to EPD) the areas of their sites that have undergone final stabilization or established a crop of annual vegetation and a seeding of target perennials appropriate for the region. These areas shall be inspected for evidence of, or the potential for, pollutants entering the drainage system and the receiving water(s). Erosion and sediment control measures identified in the Plan shall be observed to ensure that they are operating correctly. Where discharge locations or points are accessible, they shall be inspected to ascertain whether erosion control measures are effective in preventing significant impacts to receiving water(s). This paragraph is not applicable to utility companies and utility contractors performing only service line installations or when conducting repairs on existing line installations.
- (5). Based on the results of each inspection, the site description and the pollution prevention and control measures identified in the Erosion, Sedimentation and Pollution Control Plan, the Plan shall be revised as appropriate not later than seven (7) calendar days following each inspection. Implementation of such changes shall be made as soon as practical but in no case later than seven (7) calendar days following the inspection.
- (6). A report of each inspection that includes the name(s) of certified personnel making each inspection, the date(s) of each inspection, construction phase (i.e., initial, intermediate or final), major observations relating to the implementation of the Erosion, Sedimentation and Pollution Control Plan, and actions taken in accordance with Part IV.D.4.c.(5) of the permit shall be made and retained at the site or be readily available at a designated alternate location until the entire site has undergone final stabilization and a Notice of Termination is submitted to EPD. Such reports shall be readily available by the end of the second business day and/or working day and shall identify all incidents of best management practices that have not been properly installed and/or maintained as described in the Plan. Where the report does not identify any incidents, the inspection report shall

contain a certification that the best management practices are in compliance with the Erosion, Sedimentation and Pollution Control Plan. The report shall be signed in accordance with Part V.G.2. of this permit. This paragraph is not applicable to utility companies and utility contractors performing only service line installations or when conducting repairs on existing line installations.

- **5. Maintenance.** The Plan shall include a description of procedures to ensure the timely maintenance of vegetation, erosion and sediment control measures and other protective measures identified in the site plan.
- **6. Sampling Requirements.** This permit requires the monitoring of nephelometric turbidity in receiving water(s) or outfalls in accordance with this permit. This section is applicable to primary permittees with a total planned disturbance equal to or greater than one (1) acre and tertiary permittees with a total planned disturbance equal to or greater than five (5) acres. This section is not applicable to secondary permittees. The following procedures constitute EPD's guidelines for sampling turbidity.
  - a. Sampling Requirements shall include the following:
    - (1). A USGS topographic map, a topographic map or a drawing (referred to as a topographic map) that is a scale equal to or more detailed than a 1:24000 map showing the location of the site or the common development; (a) the location of all perennial and intermittent streams and other water bodies as shown on a USGS topographic map, and all other perennial and intermittent streams and other water bodies located during mandatory field verification, into which the stormwater is discharged and (b) the receiving water and/or outfall sampling locations. When the permittee has chosen to use a USGS topographic map and the receiving water(s) is not shown on the USGS topographic map, the location of the receiving water(s) must be hand-drawn on the USGS topographic map from where the stormwater(s) enters the receiving water(s) to the point where the receiving water(s) combines with the first blue line stream shown on the USGS topographic map;
    - (2). The analytical method used to collect and analyze the samples including quality control/quality assurance procedures. This narrative must include precise sampling methodology for each sampling location;
    - (3). When the permittee has determined that some or all outfalls will be sampled, a rationale must be included on the Plan for the NTU limit(s) selected from Appendix B. This rationale must include the size of the construction site, the calculation of the size of the surface water drainage area, and the type of receiving water(s) (i.e., trout stream or supporting warm water fisheries); and

- (4). Any additional information EPD determines necessary to be part of the Plan. EPD will provide written notice to the permittee of the information necessary and the time line for submittal.
- b. *Sample Type*. All sampling shall be collected by "grab samples" and the analysis of these samples must be conducted in accordance with methodology and test procedures established by 40 CFR Part 136 (unless other test procedures have been approved); the guidance document titled "NPDES Storm Water Sampling Guidance Document, EPA 833-B-92-001" and guidance documents that may be prepared by the EPD.
  - (1). Sample containers should be labeled prior to collecting the samples.
  - (2). Samples should be well mixed before transferring to a secondary container.
  - (3). Large mouth, clean and rinsed glass or plastic jars should be used for collecting samples. The jars should be cleaned thoroughly to avoid contamination.
  - (4). Manual, automatic or rising stage sampling may be utilized. Samples required by this permit should be analyzed immediately, but in no case later than 48 hours after collection. However, samples from automatic samplers must be collected no later than the next business day after their accumulation, unless flow through automated analysis is utilized. If automatic sampling is utilized and the automatic sampler is not activated during the qualifying event, the permittee must utilize manual sampling or rising stage sampling during the next qualifying event. Dilution of samples is not required. Samples may be analyzed using a direct reading, properly calibrated turbidimeter. Samples are not required to be cooled.
  - (5). Sampling and analysis of the receiving water(s) or outfalls beyond the minimum frequency stated in this permit must be reported to EPD as specified in Part IV.E.

#### c. Sampling Points.

- (1). For construction activities the primary permittee with a total planned disturbance equal to or greater than one (1) acre and tertiary permittee with a total planned disturbance equal to or greater than five (5) acres must sample all receiving water(s), or all outfall(s), or a combination of receiving water(s) and outfall(s). Samples taken for the purpose of compliance with this permit shall be representative of the monitored activity and representative of the water quality of the receiving water(s) and/or the stormwater outfalls using the following minimum guidelines:
  - (a). The upstream sample for each receiving water(s) must be taken immediately upstream of the confluence of the first stormwater discharge from the permitted activity (i.e., the discharge farthest upstream at the site)

but downstream of any other stormwater discharges not associated with the permitted activity. Where appropriate, several upstream samples from across the receiving water(s) may need to be taken and the arithmetic average of the turbidity of these samples used for the upstream turbidity value.

- (b). The downstream sample for each receiving water(s) must be taken downstream of the confluence of the last stormwater discharge from the permitted activity (i.e., the discharge farthest downstream at the site) but upstream of any other stormwater discharge not associated with the permitted activity. Where appropriate, several downstream samples from across the receiving water(s) may need to be taken and the arithmetic average of the turbidity of these samples used for the downstream turbidity value.
- (c). Ideally the samples should be taken from the horizontal and vertical center of the receiving water(s) or the stormwater outfall channel(s).
- (d). Care should be taken to avoid stirring the bottom sediments in the receiving water(s) or in the outfall stormwater channel.
- (e). The sampling container should be held so that the opening faces upstream.
- (f). The samples should be kept free from floating debris.
- (g). Permittees do not have to sample sheet flow that flows onto undisturbed natural areas or areas stabilized by the project. For purposes of this section, stabilized shall mean, for unpaved areas and areas not covered by permanent structures and areas located outside the waste disposal limits of a landfill cell that has been certified by EPD for waste disposal, 100% of the soil surface is uniformly covered in permanent vegetation with a density of 70% or greater, or landscaped according to the Plan (uniformly covered with landscaping materials in planned landscaped areas), or equivalent permanent stabilization measures as defined in the Manual (excluding a crop of annual vegetation and seeding of target crop perennials appropriate for the region).
- (h). All sampling pursuant to this permit must be done in such a way (including generally accepted sampling methods, locations, timing, and frequency) as to accurately reflect whether stormwater runoff from the construction site is in compliance with the standard set forth in Parts III.D.3. or III.D.4., whichever is applicable.

# d. Sampling Frequency.

- (1). The primary permittee with a total planned disturbance equal to or greater than one (1) acre and tertiary permittee with a total planned disturbance equal to or greater than five (5) acres must sample in accordance with the Plan at least once for each rainfall event described below. For a qualifying event, the permittee shall sample at the beginning of any stormwater discharge to a monitored receiving water and/or from a monitored outfall within forty-five (45) minutes or as soon as possible.
- (2). However, where manual and automatic sampling are impossible (as defined in this permit), or are beyond the permittee's control, the permittee shall take samples as soon as possible, but in no case more than twelve (12) hours after the beginning of the stormwater discharge.
- (3). Sampling by the permittee shall occur for the following qualifying events:
  - (a). For each area of the site that discharges to a receiving water or from an outfall, the first rain event that reaches or exceeds 0.5 inch with a stormwater discharge that allows for sampling during normal business hours as defined in this permit after all clearing and grubbing operations have been completed, but prior to completion of mass grading operations, in the drainage area of the location selected as the sampling location;
  - (b). In addition to (a) above, for each area of the site that discharges to a receiving water or from an outfall, the first rain event that reaches or exceeds 0.5 inch with a stormwater discharge that occurs during normal business hours as defined in this permit either 90 days after the first sampling event or after all mass grading operations have been completed, but prior to submittal of a NOT, in the drainage area of the location selected as the sampling location, whichever comes first;
  - (c). At the time of sampling performed pursuant to (a) and (b) above, if BMPs in any area of the site that discharges to a receiving water or from an outfall are not properly designed, installed and maintained, corrective action shall be defined and implemented within two (2) business days, and turbidity samples shall be taken from discharges from that area of the site for each subsequent rain event that reaches or exceeds 0.5 inch during normal business hours\* until the selected turbidity standard is attained, or until post-storm event inspections determine that BMPs are properly designed, installed and maintained;
  - (d). Where sampling pursuant to (a), (b) or (c) above is required but not possible (or not required because there was no discharge), the primary permittee, in accordance with Part IV.D.4.a.(6)., or the tertiary permittee,

in accordance with Part IV.D.4.c.(6)., must include a written justification in the inspection report of why sampling was not performed. Providing this justification does not relieve the permittee of any subsequent sampling obligations under (a), (b) or (c) above; and

- (e). Existing construction activities, i.e., those that are occurring on or before the effective date of this permit, that have met the sampling required by (a) above shall sample in accordance with (b). Those existing construction activities that have met the sampling required by (b) above shall not be required to conduct additional sampling other than as required by (c) above.
- \*Note that the Permittee may choose to meet the requirements of (a) and (b) above by collecting turbidity samples from any rain event that reaches or exceeds 0.5 inch and allows for sampling at any time of the day or week.
- **7. Non-stormwater discharges.** Except for flows from fire fighting activities, sources of non-stormwater listed in Part III.A.2. of this permit that are combined with stormwater discharges associated with construction activity must be identified in the Plan. The Plan shall identify and ensure the implementation of appropriate pollution prevention measures for the non-stormwater component(s) of the discharge.

#### E. Reporting.

- 1. The applicable permittees are required to submit the sampling results to the EPD at the address shown in Part II.C. by the fifteenth day of the month following the reporting period. Reporting periods are months during which samples are taken in accordance with this permit. Sampling results shall be in a clearly legible format. Upon written notification, EPD may require the applicable permittee to submit the sampling results on a more frequent basis. Sampling and analysis of any stormwater discharge(s) or the receiving water(s) beyond the minimum frequency stated in this permit must be reported in a similar manner to the EPD. The sampling reports must be signed in accordance with Part V.G.2. Sampling reports must be submitted to EPD until such time as a NOT is submitted in accordance with Part VI.
- 2. All sampling reports shall include the following information:
  - a. The rainfall amount, date, exact place and time of sampling or measurements;
  - b. The name(s) of the certified personnel who performed the sampling and measurements;
  - c. The date(s) analyses were performed;
  - d. The time(s) analyses were initiated;
  - e. The name(s) of the certified personnel who performed the analyses;

- f. References and written procedures, when available, for the analytical techniques or methods used;
- g. The results of such analyses, including the bench sheets, instrument readouts, computer disks or tapes, etc., used to determine these results;
- h. Results which exceed 1000 NTU shall be reported as "exceeds 1000 NTU;" and
- i. Certification statement that sampling was conducted as per the Plan.
- 3. All written correspondence required by this permit shall be submitted by return receipt certified mail (or similar service) to the appropriate District Office of the EPD according to the schedule in Appendix A of this permit. The applicable permittees shall retain a copy of the proof of submittal at the construction site or the proof of submittal shall be readily available at a designated location from commencement of construction until such time as a NOT is submitted in accordance with Part VI.

## F. Retention of Records.

- 1. The primary permittee shall retain the following records at the construction site or the records shall be readily available at a designated alternate location from commencement of construction until such time as a NOT is submitted in accordance with Part VI:
  - a. A copy of all Notices of Intent submitted to EPD;
  - b. A copy of the Erosion, Sedimentation and Pollution Control Plan required by this permit;
  - c. The design professional's report of the results of the inspection conducted in accordance with Part IV.A.5. of this permit;
  - d. A copy of all sampling information, results, and reports required by this permit;
  - e. A copy of all inspection reports generated in accordance with Part IV.D.4.a. of this permit;
  - f. A copy of all violation summaries and violation summary reports generated in accordance with Part III.D.2. of this permit; and
  - g. Daily rainfall information collected in accordance with Part IV.D.4.a.(2). of this permit.
- 2. Each secondary permittee shall retain the following records at the construction site or the records shall be readily available at a designated alternate location from commencement of construction until such time as a NOT is submitted in accordance with Part VI:
  - a. A copy of all Notices of Intent submitted to EPD;
  - b. A copy of the Erosion, Sedimentation and Pollution Control Plan required by this permit or the applicable portion of the Erosion, Sedimentation and Pollution Control Plan for their activities at the construction site required by this permit;
  - c. A copy of all inspection reports generated in accordance with Part IV.D.4.b. of this permit; and
  - d. A copy of all violation summaries and violation summary reports generated in accordance with Part III.D.2. of this permit.

- 3. Each tertiary permittee shall retain the following records at the construction site or the records shall be readily available at a designated alternate location from commencement of construction until such time as a NOT is submitted in accordance with Part VI:
  - a. A copy of all Notices of Intent submitted to EPD;
  - b. A copy of the Erosion, Sedimentation and Pollution Control Plan required by this permit;
  - c. The design professional's report of the results of the inspection conducted in accordance with Part IV.A.5. of this permit;
  - d. A copy of all sampling information, results, and reports required by this permit;
  - e. A copy of all inspection reports generated in accordance with Part IV.D.4.c. of this permit;
  - f. A copy of all violation summaries and violation summary reports generated in accordance with Part III.D.2. of this permit; and.
  - g. Daily rainfall information collected in accordance with Part IV.D.4.c.(2). of this permit.
- 4. Copies of all Notices of Intent, Notices of Termination, inspection reports, sampling reports (including all calibration and maintenance records and all original strip chart recordings for continuous monitoring instrumentation) or other reports requested by the EPD, Erosion, Sedimentation and Pollution Control Plans, records of all data used to complete the Notice of Intent to be covered by this permit and all other records required by this permit shall be retained by the permittee who either produced or used it for a period of at least three years from the date that the NOT is submitted in accordance with Part VI of this permit. These records must be maintained at the permittee's primary place of business once the construction activity has ceased at the permitted site. This period may be extended by request of the EPD at any time upon written notification to the permittee.

#### Part V. STANDARD PERMIT CONDITIONS

#### A. Duty to Comply.

- 1. Each permittee must comply with all applicable conditions of this permit. Any permit noncompliance constitutes a violation of the Georgia Water Quality Control Act (O.C.G.A. §§12-5-20, et seq.) and is grounds for enforcement action; for permit termination; or for denial of a permit renewal application. Failure of a primary permittee, secondary permittee or tertiary permittee to comply with any applicable term or condition of this permit shall not relieve any other primary, secondary or tertiary permittee from compliance with their applicable terms and conditions of this permit.
- 2. Each permittee must document in their records any and all known violations of this permit at his/her site within seven (7) days of his/her knowledge of the violation. A summary of these violations must be submitted to EPD by the permittee at the addresses shown in Part II.C. within fourteen (14) days of his/her discovery of the violation.

- 3. Penalties for violations of permit conditions. The Federal Clean Water Act and the Georgia Water Quality Control Act (O.C.G.A. §§12-5-20, et seq.) provide that any person who falsifies, tampers with, or knowingly renders inaccurate any monitoring device or method required to be maintained under this permit, makes any false statement, representation, or certification in any record or other document submitted or required to be maintained under this permit, including monitoring reports or reports of compliance or noncompliance shall, upon conviction be punished by a fine or by imprisonment, or by both. The Federal Clean Water Act and the Georgia Water Quality Control Act also provide procedures for imposing civil penalties which may be levied for violations of the Acts, any permit condition or limitation established pursuant to the Acts, or negligently or intentionally failing or refusing to comply with any final or emergency order of the Director.
- **B.** Continuation of the Expired General Permit. This permit expires on the date shown on the cover page of this permit. However, an expired general permit continues in force and effect until a new general permit is issued, final and effective.
- C. Need to Halt or Reduce Activity Not a Defense. It shall not be a defense for the permittee in an enforcement action that it would have been necessary to halt or reduce the permitted activity in order to maintain compliance with the conditions of this permit.
- **D. Duty to Mitigate.** The permittee shall take all reasonable steps to minimize or prevent any discharge in violation of this permit which has a reasonable likelihood of adversely affecting human health or the environment.
- **E. Duty to Provide Information.** The permittee shall furnish to the Director; a State or local agency approving soil Erosion Sedimentation and Pollution Control Plans, grading plans, or stormwater management plans; or in the case of a stormwater discharge associated with construction activity which discharges through a municipal separate storm sewer system with an NPDES permit, to the local government operating the municipal separate storm sewer system, any information which is requested to determine compliance with this permit. In the case of information submitted to the EPD such information shall be considered public information and available under the Georgia Open Records Act.
- **F. Other Information.** When the permittee becomes aware that he/she failed to submit any relevant facts or submitted incorrect information in the Notice of Intent or in any other report required to be submitted to the EPD, the permittee shall promptly submit such facts or information.
- **G. Signatory Requirements.** All Notices of Intent, Notice of Terminations, inspection reports, sampling reports, or other reports requested by the EPD shall be signed as follows:
- 1. All Notices of Intent and Notices of Termination shall be signed as follows:

- a. For a corporation: by a responsible corporate officer. For the purpose of this permit, a responsible corporate officer means: (1) a president, secretary, treasurer, or vice-president of the corporation in charge of a principal business function, or any other person who performs similar policy- or decision-making functions for the corporation; or (2) the manager of one or more manufacturing, production or operating facilities provided the manager is authorized to make management decisions which govern the operation of the regulated facility including having the explicit or implicit duty of making major capital investment recommendations, and initiating and directing other comprehensive measures to assure long term environmental compliance with environmental laws and regulations; the manager can ensure the necessary systems are established or actions taken to gather complete and accurate information for permit application requirements; and where authority to sign documents has been assigned or delegated to the manager in accordance with corporate procedures; or
- b. For a partnership or sole proprietorship: by a general partner or the proprietor, respectively; or
- c. For a municipality, State, Federal, or other public facility: by either a principal executive officer or ranking elected official; and
- d. Changes to authorization. If an authorization under Part II.B. is no longer accurate, a modification NOI satisfying the requirements of Part II.B. must be submitted to the EPD prior to or together with any inspection reports, sampling reports, or other reports requested by the EPD to be signed by a person described above or by a duly authorized representative of that person.
- 2. All inspection reports, sampling reports, or other reports requested by the EPD shall be signed by a person described above or by a duly authorized representative of that person. A person is a duly authorized representative only if:
  - a. The authorization is made in writing by a person(s) described above and submitted to the EPD;
  - b. The authorization specifies either an individual or a position having responsibility for specified operation(s) of the regulated facility or activity, such as the position of manager, operator, superintendent, or position of equivalent responsibility or an individual or position having overall responsibility for environmental matters for the company. (A duly authorized representative may be either a named individual or any individual occupying a named position); and
  - c. *Certification*. Reports delineated in Part V.G.2. shall be signed by the permittee or duly authorized representative and shall make the following certification:

"I certify under penalty of law that this report and all attachments were prepared under my direction or supervision in accordance with a system designed to assure that certified personnel properly gather and evaluate the information submitted. Based on my inquiry of the person or persons who manage the system, or those persons directly responsible for gathering the information, the information submitted is, to the best of my knowledge and belief, true, accurate, and complete. I am aware that there are significant penalties for submitting false information, including the possibility of fine and imprisonment for knowing violations."

- **H. Oil and Hazardous Substance Liability.** Nothing in this permit shall be construed to preclude the institution of any legal action or relieve the permittee from any responsibilities, liabilities, or penalties to which the permittee is or may be subject under the Georgia Hazardous Waste Management Act, O.C.G.A. § 12-8-60, et seq. or under Chapter 14 of Title 12 of the Official Code of Georgia Annotated; nor is the Operator relieved from any responsibilities, liabilities or penalties to which the permittee is or may be subject under Section 311 of the Clean Water Act or Section 106 of Comprehensive Environmental Response Compensation And Liability Act.
- **I. Property Rights.** The issuance of this permit does not convey any property rights of any sort, nor any exclusive privileges, nor does it authorize any injury to private property nor any invasion of personal rights, nor any infringement of Federal, State or local laws or regulations.
- **J. Severability.** The provisions of this permit are severable, and if any provision of this permit, or the application of any provision of this permit to any circumstance, is held invalid, the application of such provision to other circumstances, and the remainder of this permit shall not be affected thereby.
- **K. Other Applicable Environmental Regulations and Laws.** Nothing in this permit shall be construed to preclude the institution of any legal action or relieve the permittee from any responsibilities, liabilities, or penalties established pursuant to any applicable State law or regulation under authority preserved by Section 510 of the Clean Water Act. Nothing in this permit, unless explicitly stated, exempts the permittee from compliance with other applicable local, state and federal ordinances, rules, regulations, and laws. Furthermore, it is not a defense to compliance with this permit that a local government authority has approved the permittee's Erosion, Sedimentation and Pollution Control Plan or failed to take enforcement action against the permittee for violations of the Erosion, Sedimentation and Pollution Control Plan, or other provisions of this permit.

No condition of this permit shall release the permittee from any responsibility or requirements under other environmental statutes or regulations.

**L. Proper Operation and Maintenance.** The permittee shall at all times properly operate and maintain all facilities and systems of treatment and control (and related appurtenances) which are installed or used by the permittee to achieve compliance with the conditions of this permit and with the required plans. Proper operation and maintenance also includes adequate laboratory controls and appropriate quality assurance procedures. Proper operation and maintenance

requires the operation of backup or auxiliary facilities or similar systems, installed by a permittee only when necessary to achieve compliance with the conditions of the permit.

- **M.** Inspection and Entry. The permittee shall allow the Director or an authorized representative of EPA, EPD or to designated officials of the local government reviewing soil Erosion, Sedimentation and Pollution Control Plans, grading plans, or stormwater management plans; or, in the case of a construction site which discharges through a municipal separate storm sewer system, an authorized representative of the municipal operator of the separate storm sewer system receiving the discharge, upon the presentation of credentials and other documents as may be required by law, to:
- 1. Enter upon the permittee's premises where a regulated facility or activity is located or conducted or where records must be kept under the conditions of this permit; and
- 2. Have access to and copy at reasonable times, any records that must be kept under the conditions of this permit; and
- 3. Inspect at reasonable times any facilities or equipment (including monitoring and control equipment).
- **N. Permit Actions.** This permit may be revoked and reissued, or terminated for cause including but not limited to changes in the law or regulations. The filing of a request by the permittee for termination of the permit, or a notification of planned changes or anticipated noncompliance, does not stay any permit condition.

## Part VI. TERMINATION OF COVERAGE

- **A. Notice of Termination Eligibility.** Notice of Termination signed in accordance with Part V.G.1. of this permit must be submitted:
- 1. For construction activities, by the primary permittee where the entire common development has undergone final stabilization, all stormwater discharges associated with construction activity that are authorized by this permit have ceased, the site is in compliance with this permit and all temporary BMPs have been removed. For construction activities where the primary permittee has elected to submit NOIs for separate phases of the common development, the phase or phases of the common development on the NOT shall correspond to the phase or phases on the NOI.

In addition, if the primary permittee decides not to proceed with all permitted construction activities, the primary permittee may submit a Notice of Termination, if and only if, (a) all construction activities have ceased for a minimum of 90 days; (b) final stabilization has been implemented by the primary permittee and by all secondary permittee(s); (c) all secondary permittees have submitted a NOT signed in accordance with Part V.G.1. of this permit (excluding utility companies and/or utility contractors working under a Blanket NOI); (d) the site is in compliance with this permit; and (e) all temporary BMPs have been removed.

- 2. After the filing of the Notice of Termination, the primary permittee shall notify by written correspondence with *return receipt certified mail* (or similar service) to the subsequent legal title holder of each remaining lot(s) that these lot Owners or Operators will become tertiary permittees for purposes of this permit and these tertiary permittees will be responsible for off-site best management practices, as applicable.
  - (i). If a person currently owns or purchases one or more of the remaining undeveloped lots within a common development for the purpose of engaging in construction activity in which a Notice of Termination has been filed by the primary permittee and all secondary permittees (excluding utility companies and/or utility contractors working under a Blanket NOI) or where a primary permittee no longer exists, then the person must file a Notice of Intent as a tertiary permittee (as set forth in Part II.B.3.). Except as provided in Part IV.A.2., a tertiary permittee must prepare and submit a new Erosion, Sedimentation and Pollution Control Plan in accordance with Part IV. If the total land disturbance within the tertiary permittee's construction site is less than five (5) acres and the total land disturbance within the individual lot(s) is less than one (1) acre, a tertiary permittee may submit a single Notice of Intent and an Erosion, Sedimentation and Pollution Control Plan(s) for a typical individual lot(s). EPD may notify the tertiary permittee at any time that the Plan does not meet one or more of the minimum requirements of the permit. The tertiary permittee must correct and implement any required changes to the Plan in accordance with Part IV.B.3. of this permit within the time frame established by EPD.
  - (ii). Tertiary permittees must submit a Notice of Termination when their sites within a common development have undergone final stabilization, all stormwater discharges from their construction activities have ceased, their construction sites are in compliance with this permit and all temporary BMPs have been removed. If the total land disturbance within the tertiary permittee's construction site is less than five (5) acres, tertiary permittees may also submit a Notice of Termination for each individual lot resulting in land disturbance of less than one (1) acre with a Plan for a typical individual lot within the tertiary permittee's construction site.
- 3. By the Owner or Operator or both when the Owner or Operator of the site changes. Where stormwater discharges will continue after the identity of the Owner or Operator or both changes, the permittee must, prior to filing the Notice of Termination, notify any subsequent Owner or Operator or both of the permitted site as to the requirements of this permit;
- 4. By secondary permittees when their sites within a common development have undergone final stabilization, all stormwater discharges from their construction activities have ceased, their sites are in compliance with this permit and all temporary BMPs have been removed; and
- 5. By secondary permittees working under a Blanket NOI postmarked no later than January 15 of the subsequent year in which the NOI was filed. The NOT shall contain the information contained in Part II. B. 2. a., b., c. and h.

## **B. Notice of Termination Contents:**

- 1. The NPDES permit number for the stormwater discharge associated with construction activity identified by the Notice of Termination (i.e., GAR100003 Common Development);
- 2. The project construction site name, GPS location (decimal degrees) of construction exit of the project or if applicable, of each typical lot in accordance with Part VI.A.6., construction site location, common development name (if applicable), lot number(s) (if applicable), city (if applicable) and county of the construction site for which the notification is submitted. This information must correspond to the similar information as provided on the NOI. Where an address for the construction site is not available, the construction site location information must be sufficient to accurately locate the construction site;
- 3. The owner's legal name, address, telephone number and email address and the operator's legal name, address, telephone and email address;
- 4. An indication as to whether the permittee is a primary, secondary or tertiary permittee;
- 5. When the NOT is submitted by a secondary permittee, the primary permittee's legal name, address, telephone number and email address;
- 6. A listing of the legal name, address, telephone number and email address of all secondary permittees at the site for which this notification is submitted, if applicable;
- 7. The name of the receiving water(s), and when the discharge is through a municipal separate storm sewer system (MS4), the name of the local government operating the municipal separate storm sewer system and the name of the receiving water(s) which receives the discharge from the MS4;
- 8. When sampling is required by this permit, copies of all sampling reports not previously submitted to EPD and/or a written justification why sampling was not conducted. Copies of all sampling reports may be submitted as a Portable Document Format (PDF) file on CD-ROM or other storage device;
- 9. Any other information specified on the NOT in effect at the time of submittal; and
- 10. The following certification signed in accordance with Part V.G.1. (signatory requirements):

"I certify under penalty of law that either: (a) all stormwater discharges associated with construction activity authorized by this permit have ceased, the site is in compliance with this permit and all temporary BMPs have been removed or (b) I am no longer an Owner or Operator at the construction site and a new Owner or Operator has assumed operational control of the permitted construction site where I previously had ownership or operational control. If I am a primary permittee filing this Notice of Termination under Part VI.A.2. of this permit, I will notify by written correspondence to the subsequent

State of Georgia
Department of Natural Resources
Environmental Protection Division

Page 53 of 56 Permit No. GAR100003

legal title holder of any remaining lots that these lot Owners or Operators will become tertiary permittees for purposes of this permit and I will provide these tertiary permittees with the primary permittee's Erosion, Sedimentation and Pollution Control Plan and Notice of Termination. I understand that by submitting this Notice of Termination, that I am no longer authorized to discharge stormwater associated with construction activity by the general permit, and that discharging pollutants in stormwater associated with construction activity to waters of Georgia is unlawful under the Georgia Water Quality Control Act and the Clean Water Act where the discharge is not authorized by a NPDES permit."

**C. Notice of Termination Submittal.** All Notices of Termination (NOT) by this permit shall be submitted to EPD using the electronic submittal service provided by EPD and a copy to the Local Issuing Authority in jurisdictions authorized to issue a Land Disturbance Activity permit for the permittee's construction site pursuant to O.C.G.A. 12-7-1, et seq.

## **APPENDIX A**

## **EPD DISTRICT OFFICES**

A. For facilities/construction sites located in the following counties: Bibb. Bleckley. Chattahoochee, Crawford, Dooly, Harris, Houston, Jones, Lamar, Macon, Marion, Meriwether, Monroe, Muscogee, Peach, Pike, Pulaski, Schley, Talbot, Taylor, Troup, Twiggs, Upson

Information shall be submitted to: West Central District Office

Georgia Environmental Protection Division

2640 Shurling Drive Macon, GA 31211-3576

(478) 751-6612

**B.** For facilities/construction sites located in the following counties: Columbia. Burke. Emanuel, Glascock, Jefferson, Jenkins, Johnson, Laurens, McDuffie, Montgomery, Richmond, Screven, Treutlen, Warren, Washington, Wheeler, Wilkinson

Information shall be submitted to: East Central District Office

Georgia Environmental Protection Division

3525 Walton Way Extension Augusta, GA 30909-1821

(706) 667-4343

C. For facilities/construction sites located in the following counties: Baldwin. Banks. Barrow, Butts, Clarke, Elbert, Franklin, Greene, Hall, Hancock, Hart, Jackson, Jasper, Lincoln, Madison, Morgan, Newton, Oconee, Oglethorpe, Putnam, Stephens, Taliaferro, Walton, Wilkes

Information shall be submitted to: Northeast District Office

Georgia Environmental Protection Division

745 Gaines School Road Athens, GA 30605-3129

(706) 369-6376

D. For facilities/construction sites located in the following counties: Carroll. Clayton, Coweta, DeKalb, Douglas, Fayette, Fulton, Gwinnett, Heard, Henry, Rockdale, Spalding

Information shall be submitted to: Mountain District - Atlanta Satellite

Georgia Environmental Protection Division

4244 International Parkway, Suite 114

Atlanta, GA 30354-3906

(404) 362-2671

Page 55 of 56 Permit No. GAR100003

**E. For facilities/construction sites located in the following counties:** Bartow, Catoosa, Chattooga, Cherokee, Cobb, Dade, Dawson, Fannin, Floyd, Forsyth, Gilmer, Gordon, Habersham, Haralson, Lumpkin, Murray, Paulding, Pickens, Polk, Rabun, Towns, Union, Walker, White, Whitfield

Information shall be submitted to: Mountain District - Cartersville Office

Georgia Environmental Protection Division

P.O. Box 3250

Cartersville, GA 30120-1705

(770) 387-4900

**F. For facilities/construction sites located in the following counties:** Appling, Atkinson, Bacon, Brantley, Bryan, Bulloch, Camden, Candler, Charlton, Chatham, Clinch, Coffee, Effingham, Evans, Glynn, Jeff Davis, Liberty, Long, McIntosh, Pierce, Tattnall, Toombs, Ware, Wayne

Information shall be submitted to: Coastal District - Brunswick Office

Georgia Environmental Protection Division

400 Commerce Center Drive Brunswick, GA 31523-8251

(912) 264-7284

**G. For facilities/construction sites located in the following counties:** Baker, Ben Hill, Berrien, Brooks, Calhoun, Clay, Colquitt, Cook, Crisp, Decatur, Dodge, Dougherty, Early, Echols, Grady, Irwin, Lanier, Lee, Lowndes, Miller, Mitchell, Quitman, Randolph, Seminole, Stewart, Sumter, Telfair, Terrell, Thomas, Tift, Turner, Webster, Wilcox, Worth

Information shall be submitted to: Southwest District Office

Georgia Environmental Protection Division

2024 Newton Road Albany, GA 31701-3576

(229) 430-4144

## H. For facilities/construction sites required to submit Plans required under Part IV.A.4.a. of this Permit:

Information shall be submitted to: Watershed Protection Branch

Environmental Protection Division 2 Martin Luther King Jr. Drive

Suite 1462 East

Atlanta, Georgia 30334

(404) 463-1511

## **APPENDIX B**

## **Nephelometric Turbidity Unit (NTU) TABLES**

## **Trout Streams**

Surface Water Drainage Area, square miles

|                     |           | 0-4.99 | 5-9.99 | 10-24.99 | 25-49.99 | 50-99.99 | 100-249.99 | 250-499.99 | 500+ |
|---------------------|-----------|--------|--------|----------|----------|----------|------------|------------|------|
|                     | 1.00-10   | 25     | 50     | 75       | 150      | 300      | 500        | 500        | 500  |
| a. a.               | 10.01-25  | 25     | 25     | 50       | 75       | 150      | 200        | 500        | 500  |
| Site Size,<br>acres | 25.01-50  | 25     | 25     | 25       | 50       | 75       | 100        | 300        | 500  |
|                     | 50.01-100 | 20     | 25     | 25       | 35       | 59       | 75         | 150        | 300  |
|                     | 100.01 +  | 20     | 20     | 25       | 25       | 25       | 50         | 60         | 100  |

## **Waters Supporting Warm Water Fisheries**

Surface Water Drainage Area, square miles

|                     |           | 0-4.99 | 5-9.99 | 10-24.99 | 25-49.99 | 50-99.99 | 100-249.99 | 250-499.99 | 500+ |
|---------------------|-----------|--------|--------|----------|----------|----------|------------|------------|------|
|                     | 1.00-10   | 75     | 150    | 200      | 400      | 750      | 750        | 750        | 750  |
| a. a.               | 10.01-25  | 50     | 100    | 100      | 200      | 300      | 500        | 750        | 750  |
| Site Size,<br>acres | 25.01-50  | 50     | 50     | 100      | 100      | 200      | 300        | 750        | 750  |
|                     | 50.01-100 | 50     | 50     | 50       | 100      | 100      | 150        | 300        | 600  |
|                     | 100.01 +  | 50     | 50     | 50       | 50       | 50       | 100        | 200        | 100  |

To use these tables, select the size (acres) of the construction site. Then, select the surface water drainage area (square miles). The NTU matrix value arrived at from the above tables is the one to use in Part III.D.4.

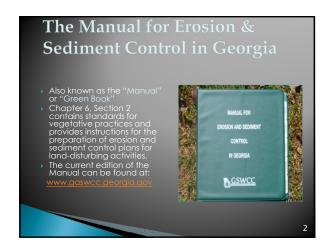
Example 1: For a site size of 12.5 acres and a "trout stream" drainage area of 37.5 square miles, the NTU value to use in Part III.D.4. is 75 NTU.

Example 2: For a site size of 51.7 acres and "waters supporting warm water fisheries" drainage area of 72 square miles, the NTU value to use in Part III.D.4. is 100 NTU.

## Insert Tab 5 Vegetative Measures

## Back of Tab





## **Equivalent Product List**

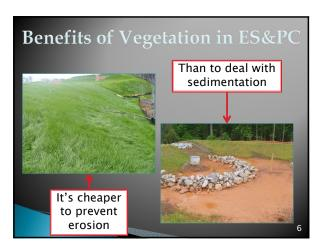
- The products and practices presented in this presentation show the standard installation methods for each conventional BMP. New products and practices may not necessarily meet the requirements for each conventional BMP. Please see the Equivalent Best Management Practice List for specific manufacturer guidelines and specifications.
- The current Equivalent BMP List can be found at: http://gaswcc.georgia.gov/ under "Documents List"

## Shall/Will, Should, and May

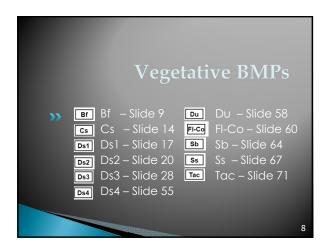
- ▶ Shall or Will A mandatory condition. When certain requirements are described with the "shall" or "will" stipulations, it is mandatory that the requirements be met.
- ▶ Should An advisory condition. Considered to be recommended but not mandatory
- May A permissive condition. No requirement is intended.

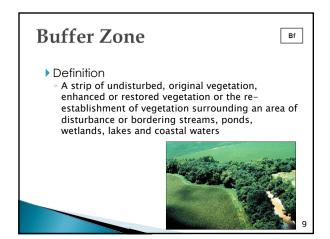
## Benefits of Vegetation in ES&PC

- ▶ Intercepts raindrops
  - Reduces detachment of soil particles
  - Results in less soil erosion
- ▶ Slows & Cleans runoff
  - Increases water infiltration
  - Increased soil moisture aids plant growth
- ▶ Protects structures, rivers, streams, and ponds
- ▶ Reduces maintenance of structural measures
- Reduced deposition in sediment basins
- Improves aesthetics, soil quality, and wildlife
- habitat









## **Buffer Zone**

Bf

## ▶ Purpose

- Reduce storm water runoff
- · Act as a screen for "visual pollution"
- Reduce construction noise
- Improve aesthetics
- · Filtering and infiltrating runoff
- Providing shade, food, and cover for wildlife and aquatic organisms
- Flood protection
- Protect channel banks from scour and erosion

10

## **Buffer Zone**

Bf

### Types

- General Buffer A strip of undisturbed, original land surrounding the disturbed site
- Vegetated Stream Buffer A strip of undisturbed, original land bordering a stream

## ▶ Design Specifications

- Important factors such as slope, hydrology, width, and structure, and maintenance shall be considered
- The GA EPD enforces a minimum stream buffer requirement for warm water (25 ft.) and cold water (50 ft.) fisheries

11


## Specific Buffer Objectives Wildlife Habitat (40°-270′) Flood Control (80°-200″) Sediment Control (70°-185′) Nutrient Removal(60°-150″) Nutrient Removal(60°-150″) Streambanks Stabilization and Aquatic Food Web Water Temperature Moderation D 25 50 75 100 150 200 250 Buffer Width in Feet Figure 6-1.1 - Range of Minimum Width for Meeting Specific Buffer Objectives (Palone and Todd, draft)



## Coastal Dune Stabilization [cs]

- - The planting of vegetation on dunes that are denuded, artificially constructed, or re-nourished
- Purpose
- Allow the development of dunes in areas where they have been damaged or destroyed
- Stabilize soil on dunes allowing them to become more resistant to wind and waves
- Permits must be requested and granted by all appropriate jurisdictions, including all Federal, State, and local agencies, before work is performed





## Disturbed Area Stabilization (With Mulching Only)

- Definition
  - The application of plant residue or other suitable material, produced on site if possible, to the soil surface
- Purpose
  - Reduce runoff
  - Conserve moisture
- Prevent surface compaction or crusting
- Control undesirable vegetation
- Modify soil temperature
- Increase biological activity

17



## Disturbed Area Stabilization (With Temporary Seeding)

- Definition
- The establishment of temporary vegetative cover with fast growing species for seasonal protection on disturbed or denuded areas
- Purpose
  - Reduce runoff and sediment damage of downstream resources
  - Protect the soil surface from erosion
  - Improve wildlife habitat
  - Improve aesthetics
  - Improve tilth, infiltration, aeration, and organic matter

20

Ds2

Ds2

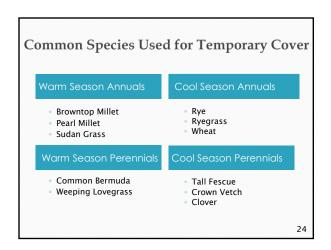
## Disturbed Area Stabilization (With Temporary Seeding)

- Mulch or temporary grassing shall be applied to all exposed areas within 14 days of disturbance
- If an area is expected to be undisturbed for longer than 6 months, permanent perennial vegetation shall be used
- Can be applied to:
  - · Rough graded areas
  - Temporary Diversions
  - Temporary Sediment Basins
  - Topsoil stockpile
  - Temporary Dams

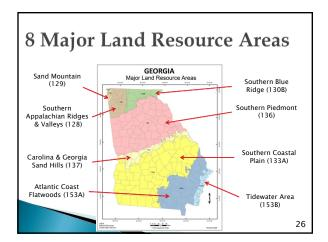
|        |         | 1     |      |         |            |
|--------|---------|-------|------|---------|------------|
|        |         | N . b |      | 18      |            |
| 111    |         |       |      | San San |            |
| Maria. | Marie . |       |      |         |            |
| *      |         |       | v 4. |         |            |
|        |         |       |      |         | <b>(2)</b> |







| Example                                     | Tempo                      | orary S   | Spec        | ies (         | Char       |
|---|----------------------------|---|-------------|---------------|------------|
| Table 1. Se                                 | ome Temporary Plant        |   |             |               | 1          |
| Species                                     | Rates Per<br>1,000 sq. ft. | Rates per<br>Acre                                   | M-L         | ng Dates by F | C          |
| Barley Alone<br>Barley in Mixtures          | 3.3 lbs.<br>.6 lbs.        | 3 bu.<br>.5 bu.                                     | 9/1-10/31   | 9/15-11/15    | 10/1-12/31 |
| Lespedeza, Annual<br>Lespedeza in Mixtures  | 0.9 lbs.<br>0.2 lbs.       | 40 lbs.<br>10 lbs.                                  | 3/1-3/31    | 3/1-3/31      | 2/1-2/28   |
| Lovegrass, Weeping<br>Lovegrass in Mixtures | 0.1 lbs.<br>.05 lbs.       | 4lbs.<br>2 lbs.                                     | 4/1-5/31    | 4/1-5/31      | 3/1-5/31   |
| Millet, Browntop<br>Millet in Mixtures      | .9 lbs.<br>.2 lbs.         | 40 lbs.<br>10 lbs.                                  | 4/15-6/15   | 4/15-6/30     | 4/15- 6/30 |
| Millet, Pearl                               | 1.1 lbs.                   | 50 lbs.   | 5/15-7/15   | 5/1-7/31      | 4/15-8/15  |
| Oats Alone<br>Oats in Mixtures              | 2.99 lbs.<br>.7 lbs.       | 4 bu.<br>1 bu.                                      | 9/15 -11/15 | 9/15-11/15    | 9/15-11/15 |
| A comp                                      | lete listing of all        | ed. Field Guid<br>temporary spec<br>ce Information" | ies can be  | found         | 2          |



# Soils Matter • Web Soil Survey - NRCS • Provides soil data and information produced by the National Cooperative Soil Survey • Has soil maps for more than 95% of the nation's counties http://websoilsurvey.sc.egov.usda.gov/

## Disturbed Area Stabilization (With Permanent Vegetation)

Ds3

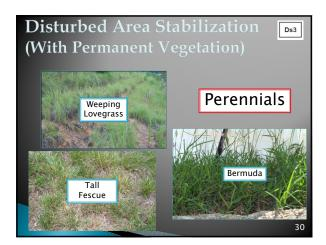
- Definition
- The planting of perennial vegetation such as trees, shrubs, vines, grasses, or legumes on exposed areas for final permanent stabilization
- Purpose
- Protect the soil surface from erosion
- · Reduce damage to downstream areas
- Improve wildlife habitat and visual resources
- Improve aesthetics

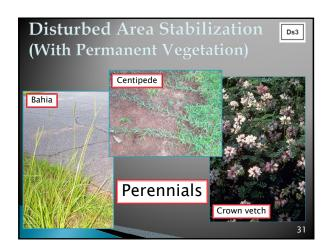
28

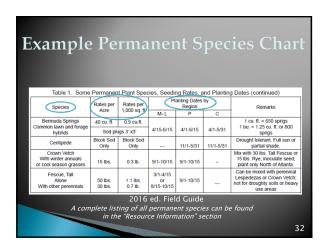
## Disturbed Area Stabilization (With Permanent Vegetation)



- This practice shall be applied immediately to rough graded areas that will be undisturbed for longer than 6 months
- Final Stabilization All of the soil disturbing activities at the site have been completed, and that for unpaved areas and areas not covered by permanent structures, 100% of the soil surface is uniformly covered in permanent vegetation with a density of 70% or greater, or landscaped according to the ES&PC plan (uniformly covered with landscaping materials in planned landscaped areas)







| Planned Comp   | onents  |    |
|--|---|----|
| <ul> <li>Grading &amp; Shaping</li> <li>Lime &amp; Fertilizer         <ul> <li>Rates &amp; Application</li> </ul> </li> <li>Inoculants</li> <li>Plant Selection</li> <li>Seed Quality</li> <li>Seedbed         <ul> <li>Preparation</li> </ul> </li> </ul> | <ul> <li>Planting Method</li> <li>Applying Mulch</li> <li>Anchoring Mulch</li> <li>Irrigation</li> <li>Maintenance – top dressing</li> <li>Planned Use</li> <li>Management</li> <li>Bedding Material</li> </ul> |    |
|  |   | 33 |

## Lime & Fertilizer • Soil Acidity (pH) • Can affect plant growth • Almost all soils in Georgia are acidic • Most plants used in erosion control need a soil pH of 6.0-6.5 pH-neutral 0 1 2 3 4 5 6 7 8 9 10 11 12 13 14

## Lime

- Agricultural Lime
- Required at the rate of 1-2 tons/acre unless soil tests indicate otherwise
- If lime is applied within 6 months of planting permanent perennial vegetation, additional lime is not required
- Conventional Planting apply before seedbed preparation
- Hydraulic Seeding apply in a slurry mixed with seed, inoculant, and/or wood pulp fiber mulch


35

34

## Lime • Can be lost in runoff • Does not move rapidly through the soil • Encourage a healthier and thicker stand • Fast-acting Lime • Starts working immediately • Raises Soil pH quicker

|   |                                |                                    |  | ertilizer Rates   |  |  |  |  |  |
|---|--------------------------------|------------------------------------|--|---|--|--|--|--|--|
|   | Table 6                        | 6-5.1. Fertilizer Requ             | uirements  |   |  |  |  |  |  |
| TYPE OF SPECIES                             | YEAR                           | ANALYSIS OR<br>EQUIVALENT<br>N-P-K | RATE   | N<br>TOP DRESSING<br>RATE                               |  |  |  |  |  |
| Cool season grasses                         | First<br>Second<br>Maintenance | 6-12-12<br>6-12-12<br>10-10-10     | 1500 lbs./ac.<br>1000 lbs./ac.<br>400 lbs./ac.                   | 50-100 lbs./ac. 1                                       |  |  |  |  |  |
| 2. Cool season<br>grasses and<br>legumes    | First<br>Second<br>Maintenance | 6-12-12<br>0-10-10<br>0-10-10      | 1500 lbs./ac.<br>1000 lbs./ac.<br>400 lbs./ac.                   | 0-50 lbs./ac. 1/<br>                                    |  |  |  |  |  |
| 3. Ground covers                            | First<br>Second<br>Maintenance | 10-10-10<br>10-10-10<br>10-10-10   | 1300 lbs./ac. 3/<br>1300 lbs./ac. 3/<br>1100 lbs./ac.            | =   |  |  |  |  |  |
| Pine seedlings                              | First                          | 20-10-6                            | one 21-gram pellet<br>per seedling placed<br>in the closing hole | -   |  |  |  |  |  |
| 5. Shrub Lespedeza                          | First<br>Maintenance           | 0-10-10<br>0-10-10                 | 700 lbs./ac.<br>700 lbs./ac. 4/                                  | -   |  |  |  |  |  |
| 6. Temporary<br>cover crops<br>seeded alone | First                          | 10-10-10                           | 500 lbs./ac.   | 30 lbs./ac. 5/  |  |  |  |  |  |
| 7. Warm season grasses                      | First<br>Second<br>Maintenance | 6-12-12<br>6-12-12<br>10-10-10     | 1500 lbs/ac.<br>800 lbs/ac.<br>400 lbs/ac.                       | 50-100 lbs./ac. 2/<br>50-100 lbs./ac. 2/<br>30 lbs./ac. |  |  |  |  |  |
| 8. Warm season<br>grasses and<br>legumes    | First<br>Second<br>Maintenance | 6-12-12<br>0-10-10<br>0-10-10      | 1500 lbs./ac.<br>1000 lbs./ac.<br>400 lbs./ac.                   | 50 lbs./ac./6/  |  |  |  |  |  |



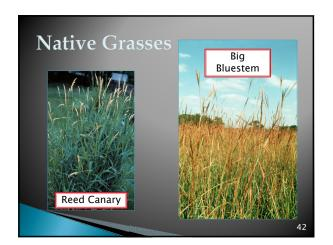





## **Plant Selection**

- Plant Selection
- Species characteristics (Consider native grasses)
- Site conditions
- $\cdot$  Location, topography, concentrated flow areas
- Soil conditions
- $\bullet \ \ \text{Composition, fertility, pH}$
- Planned land use season
- Time of year
- Planting method





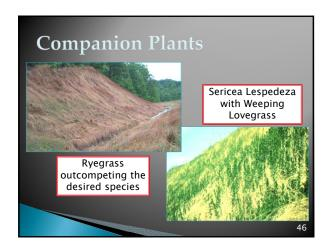





## **Companion Plants**

- Some perennial species, such as Common Bermuda, Tall Fescue and Weeping Lovegrass, are easily established and can be planted
- Other perennials, such as Bahiagrass and Sericea Lespedeza, are slow to become established and should be planted with another perennial species
- Common seeding combinations
   Weeping Lovegrass with Sericea Lespedeza (scarified)

  - Tall Fescue with Sericea Lespedeza (un-scarified) Browntop Millet (annual) with Common Bermuda



## Seed Quality Pure Live Seed (PLS) – expressed as a percentage of the seeds that are pure and will germinate % purity & germination can be found on seed tags AMENS SED CO. WINTO: TALL FESCUE VARIETY: KENTUCKY 31 LOT # 4.036 VARIETY: KENTUCKY 31 AMEN 32 AMEN 32 VARIETY: KENTUCKY 31 AMEN 32 AMEN 34 AM



## Scarification

- "Hard" seeds are nearly impervious to water and remain dormant for a long time
- Scarification overcomes the seed coat dormancy period by scratching, splitting, or <u>puncturing</u> the seed coat
  - Enables the seed to absorb water and sprout more

### Example: Sericea Lespedeza

Use scarified seed for spring/summer plantings

Use un-scarified seed for fall/winter plantings



## **Optimum Planting Dates**


- Warm Season Plants (i.e. Common Bermuda & Weeping Lovegrass) April 1st - May 15th
- ▶ Cool Season Plants (i.e. Rye, Ryegrass & Tall Fescue) September 1<sup>st</sup> - October 15<sup>th</sup>
- Seeding rates are very important!!!
  - Under-seeding reduces the stand
  - · Over-seeding creates excess demand for moisture and nutrients

50

## **Seedbed Preparation**

- Provides a suitable growing medium for roots
- Not required where hydraulic seeding and fertilizer equipment is to be used, but strongly recommended when possible
- Tillage shall adequately
   Loosen soil to a depth of 4"-6"

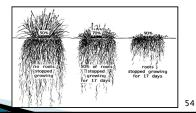
  - Alleviate compaction
  - Incorporate lime & fertilizer
  - Smooth and firm the soil
  - Allow for the proper placement of seed
  - Allow for the anchoring of straw or hay if a disk is to be used



## Applying & Anchoring Mulch Dry straw 2 tons/acre Dry hay 2 ½ tons/acre Wood pulp fiber or cellulose mulch hydraulic seeding Pine straw/pine bark Thickness of 3" Hay & Straw shall be immediately pressed into the soil with a packer disk or harrow Synthetic tackifiers, binders, hydraulic mulch shall be applied in conjunction with or immediately after mulch is spread Plastic mesh or netting may be required on unstable soils and concentrated flow areas

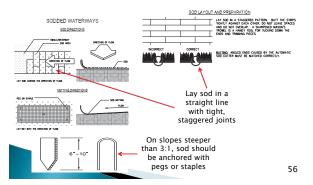
## Management

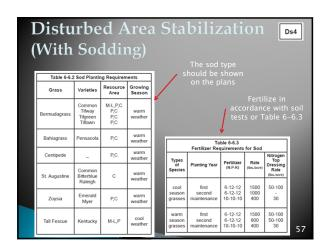
- Irrigation Apply at a rate that will not cause runoff
- Maintain at least 6" of top growth under any use and management





## Disturbed Area Stabilization (With Sodding)





## **Dust Control**

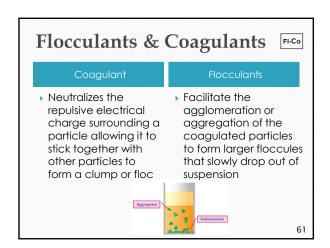
Du

- Definition
- The control of surface and air movement of dust on construction, roads, and demolition sites
- Purpose
- Prevent movement of dust from exposed surfaces
- Reduce the presence of airborne substances that may be harmful

58



## FI-Co Definition Formulated to assist in the solids/liquids separation of suspended particles in solution. Only anionic forms shall be used This practice is not intended for application to surface waters of the state It is intended for application within constructed storm water ditches that feed into constructed ponds or basins FI-CO FI-CO FI-CO Coagulants FI-CO FI-CO Coagulants FI-CO F







## Streambank Stabilization Using Permanent Vegetation

- Definition
- The use of readily available native plant materials to maintain and enhance streambanks
- Purpose
  - Prevent small streambank erosion problems
  - Form a root mat to stabilize and reinforce the soil on the streambank
  - Enhance the appearance of the stream
- Enhance water quality and wildlife habitat

64

65

## Streambank Stabilization Preferred Practices Live Staking Live Fascines Branchpacking Vegetated Geo-grid Brushmattress Coconut Fiber Roll Dormant Post Plantings (live posts) Streambank Stabilization Practices Joint Planting Live Cribwall Vegetated Gabion Baskets Tree Revetments Log, Rootwad & Boulder Revetments

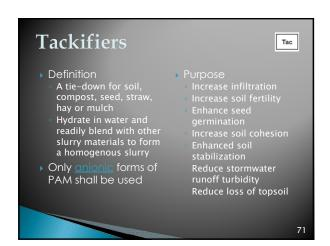


## **Slope Stabilization** Ss Definition A protective covering used to prevent erosion and establish temporary or permanent vegetation on steep slopes, shore lines, or channels Purpose Provide a cover layer that stabilizes the soil and act as a rain drop dissipater Provide a microclimate that protects young vegetation and promote its establishment Two general types of Ss products: RECP - Rolled Erosion Control Products HECP - Hydraulic Erosion Control Products 67 Rolled Erosion Control Products - RECP ss A natural fiber blanket with single or double photodegradable or biodegradable nets ▶ Blankets shall be nontoxic to vegetation, seed, or wildlife Installation and stapling shall conform to manufacturer's guidelines for application ▶ Short-term (~12 months) RECPs shall be used: In concentrated flow areas less than 5 ft/sec On slopes 3:1 or greater with a height of 10 ft. or ▶ Extended-term (~ 24 months): 70% straw/30% coconut Long-term (~36 months): 100% coconut 68 Hydraulic Erosion Control Products - HECP ss HECP utilize straw, cotton, wood, or other natural based fibers held together by a soil binding agent Materials shall be prepackaged from the manufacturer. Field mixing of performance enhancing additives will not be allowed All fibrous components should be natural or biodegradable and nontoxic to vegetation, seed or wildlife Applications rates shall conform to the

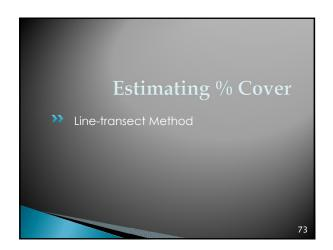
69

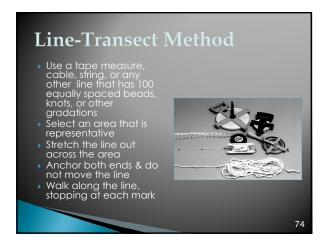
manufacturer's guidelines



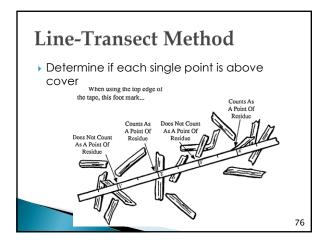









# Line-Transect Method • Look straight down at a single point on each mark • The entire knot or mark is usually too large • Look at the same point on each mark



| Line-Transect Method  |             |  |  |  |  |  |  |  |
|---|-------------|--|--|--|--|--|--|--|
| <ul> <li>Count only those points that have a piece<br/>of residue or vegetation beneath them</li> <li>To count, the cover must be large enough to<br/>intercept a raindrop, or about 3/32" (the size of<br/>wooden pencil)</li> </ul> |             |  |  |  |  |  |  |  |
| 3/02 dia rod  1 FT  5 FT  15 FT  Do not count—raindrup will strike residue only.  Do not count—raindrup will so few will aftike both nell and residue.  | irike soil. |  |  |  |  |  |  |  |
| огор чил хуме ооиз эна гезовее.   | 77          |  |  |  |  |  |  |  |

#### **Line-Transect Method**

- Determine % cover
  - $^{\circ}$  When 100 points are observed, the number directly over cover will be the %
  - $\,^\circ$  If cover is under 90 points, there is 90% cover  $^\circ$  If 50 points are observed, simply multiply the number directly over cover by 2 to get the %
  - If cover is under 40 points, there is 80% cover
- Make at least 3 measurements
- For accuracy, use this process in 3 or more representative areas and average the measurements





#### **Insert Yellow Sheet**

#### **Back of Yellow Sheet**

#### VEGETATIVE BEST MANAGEMENT PRACTICES

Bf Buffer Zone

Cs Coastal Dune Stabilization

Ds1 Disturbed Area Stabilization (With Mulching Only)

Ds2 Disturbed Area Stabilization (With Temporary Seeding)

Ds3 Disturbed Area Stabilization (With Permanent Vegetation)

Ds4 Disturbed Area Stabilization (With Sodding)

**Du** Dust Control on Disturbed Area

FI-Co Flocculants and Coagulants

Sb Streambank Stabilization (With Permanent Vegetation)

Ss Slope Stabilization

**Tac** Tackifiers

The products and practices presented in this Field Manual show the standard installation methods for each conventional BMP. New products and practices may not necessarily meet the requirements for each conventional BMP. Please see the Equivalent Best Management Practice List for specific manufacturer guidelines and specifications.

# Bf

#### **BUFFER ZONE**

#### **DEFINITION**

A strip of undisturbed, original vegetation, enhanced or restored existing vegetation or the re-establishment of vegetation surrounding an area of disturbance or bordering streams, ponds, wetlands, lakes, and coastal waters



#### **PURPOSE**

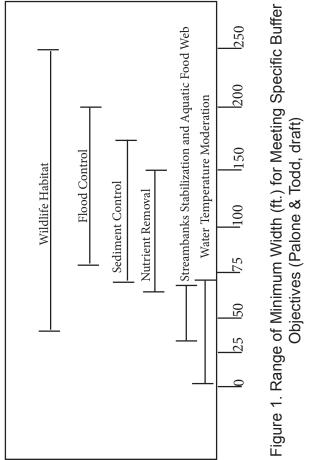
- Reduce storm runoff velocities
- · Act as screen for "visual pollution"
- · Reduce construction noise
- Improve aesthetics
- Filtering and infiltrating runoff
- Cooling rivers and streams by creating shade
- Provide food and cover for wildlife and aquatic organisms
- Flood protection
- · Protect channel banks from erosion

#### **INSTALLATION**

- Important factors, such as slope, hydrology, width, and structure shall be considered.
- The GA EPD enforces a 25 ft minimum undisturbed stream buffer requirement for warm water fisheries and a 50 ft minimum undisturbed stream buffer requirement for cold water fisheries.

Bf

 If any land-disturbing activity, exempt or nonexempt, occurs within a mandated stream buffer, all cut and fills shall be stabilized with appropriate slope stabilization.



Types of Buffers

#### General Buffer

- A strip of undisturbed, original land surrounding the disturbed site.
- A width should be selected to permit the zone to serve the purpose(s) listed above.

#### Vegetated Stream Buffer

 A vegetated stream buffer of 50 ft or greater can protect waters from excess sedimentation.

#### Bf

- The size of the stream and topography of the area must be considered to determine the appropriate width.
- The buffer should be increased 2 ft in width for every 1% slope.

#### Planting Techniques

- Plantings for buffer re-establishment and enhancement can consist of bare root seedlings, container-grown seedlings, container-grown plants, and balled and burlapped plants.
- Standard erosion control grasses and legumes may be used in denuded areas for quick stabilization.
- Refer to Tables 6-1.1 & 6-1.2 in the Manual for Erosion & Sediment Control in Georgia for complete listing of all Native Plants & Unrooted Hardwood Cuttings.
- Streambank stabilization techniques may be required if steep slopes and hydrologic patterns deem it necessary.
- Soil preparation and maintenance are essential for the establishment of planted vegetation.

Table 1. Effectiveness of Vegetative Buffer Strips

| Purpose                   | Grass      | Shrub  | Tree |
|---------------------------|------------|--------|------|
| Filter<br>Sediment        | High       | Low    | Low  |
| Filter<br>Chemicals       | Medium     | Low    | Low  |
| Stabilize<br>Stream Banks | I I I High |        | High |
| Improve<br>Aesthetics     | Low        | Medium | High |
| Improve<br>Habitat        | Low        | Medium | High |
| Reduce Noise              | Low        | Medium | High |

Bf

#### **MAINTENANCE**

- Areas closet to the stream should be maintained with minimal impact.
- During periods of drought, water as necessary in all buffer areas planted for enhancement.
- Remove weeds by hand or with careful spraying.
- Monitor to determine if plant material needs to be replaced.
- Fertilizer is unnecessary if the appropriate vegetation is chosen.

#### **REFERENCES**

Ds1 Disturbed Area Stabilization (With Mulching Only)

Ds2 Disturbed Area Stabilization (With Temporary Seeding)

Ds3 Disturbed Area Stabilization (With Permanent Vegetation)

Sb Streambank Stabilization (With Permanent Vegetation)

Cs

# COASTAL DUNE STABILIZATION

(WITH VEGETATION)

#### **DEFINITION**

Planting vegetation on dunes that are denuded, artificially constructed, or renourished.



#### **PURPOSE**

- Stabilize soil on dunes allowing them to become more resistant to wind and waves.
- Allow development of dunes in areas where they have been damaged or destroyed.

#### **INSTALLATION**

- Install in accordance with the approved plan.
- Install in accordance with all Federal, State and local regulations.
- Protect dunes from vehicular and human traffic.
- Provide crosswalks or crossover structures to allow for beach access.
- Irrigate during the first growing season in order to obtain good survival.
- Native plants commercially available that may be planted are included in Table 1.



Table 1. Planting Requirements for Native Plants

| Species   | Stock              | Date   | Depth |
|---|--------------------|--------|-------|
| Marshay<br>Cordgrass<br>(Spartina patens)           | Plants             | Spring | 4"-5" |
| Bitter Panicum<br>(Panicum<br>amarum)               | Rhizomes           | Spring | ~4"   |
| Coastal Panigrass<br>(Panicum amarum<br>v. amaralum | Seeds or<br>Plants | Spring | 1"-3" |



Figure 1. Sand Fence and Native Plants

#### Sand Fence

- Install according to approved plan.
- Use posts made of Black Locust, Red or White Cedar, or similarly durable wood.
- Use posts with minimum length of 7 ft and minimum diameter of 3".
- Space posts at a maximum of 10 ft.
- Entrench posts a minimum of 3 ft.
- Fasten fence to posts with four 12-gauge galvanized wires.
- Vegetation must be established immediately following development of the dunes.
- Use standard commercial 4-ft high snow fence that consists of wooden slats wired together with 1-1/4" spaces between the slats (See Figure 2)

### Cs

#### **Barrier Dune Construction**

- Install sand fence a minimum of 100 ft from the mean high tide line.
- Space 2 or more parallel fences 30-40 ft apart.
- Locate fences as close to perpendicular with the prevailing winds, but as near parallel to the water line as possible
- When the winds are generally parallel to the water line, construct a single line of fence at least 140 ft from the mean high tide line with a shorter 30 ft section perpendicular to the original fence.
- Place these fences opposite the water side and space these fences about 40 ft apart.

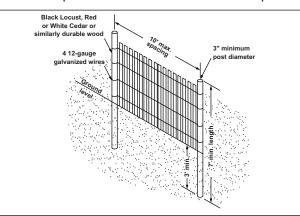


Figure 2. Sand Fence Installation Requirements

#### **MAINTENANCE**

- Repair any blowouts, wash pits, or other natural or man-made damage quickly.
- Maintain fences and erect additional fences if needed until the eroding area is replenished.
- Replant lost or destroyed vegetation.
- Apply 50 lbs of nitrogen/acre/year.
- Protect dunes from traffic by using elevated walks, semi-permanent paved paths, and portable roll-up walkways.





# DISTURBED AREA STABILIZATION

(WITH MULCHING ONLY)

#### **DEFINITION**

A temporary cover of plant residues or other suitable materials, produced on site if possible, applied to the soil surface.



(This page left blank intentionally.)

#### **PURPOSE**

- Reduce runoff and erosion
- Modify soil temperature
- Conserve moisture
- Prevent surface compaction and crusting
- Control undesirable vegetation
- Increase biological activity in the soil

#### **INSTALLATION**

- Apply mulch or temporary grassing to all exposed areas within 14 days of disturbance.
- Applicable to graded or cleared areas where seedings may not have a suitable growing season to produce an erosion retardant cover.
- Mulch can be used as a singular erosion control device for up to 6 months.
- Apply at the appropriate depth. Refer to Table 1 for specific materials.

#### Site Preparation

Grade to permit the use of equipment for applying and anchoring mulch



- Install needed erosion control measures such as dikes, berms, and sediment barriers.
- Loosen compacted soil to a minimum depth of 3".

#### Applying Mulch

- Apply dry straw or hay and wood chips uniformly by hand or by mechanical equipment.
- Apply 20-30 lbs of nitrogen/acre if the area will eventually be covered with perennial vegetation.
- · Apply polyethylene film on exposed areas.

#### **Anchoring Mulch**

- Press straw or hay into the soil with a disk harrow immediately after application.
   Tackifiers may be used when spreading mulch with blower-type equipment.
- Anchor wood waste using the appropriate size netting
- Trench polyethylene at the top as well as incrementally as necessary.

Table 1. Mulching Application Requirements

| Material                                 | Rate   | Depth    |
|--|--|----------|
| Straw or hay                             | -  | 2" to 4" |
| Wood waste,<br>chips, sawdust,<br>bark   | -  | 2" to 3" |
| Polyethylene film                        | Secure with soil, anchors, weights           | -        |
| Geotextiles, jute matting, netting, etc. | See manufac-<br>turer's recom-<br>mentations | -        |

#### **MAINTENANCE**

 The appropriate depth and 90% cover shall be maintained at all times.

#### REFERENCES

Tac

**Tackifiers** 

Ds2

# DISTURBED AREA STABILIZATION

(WITH TEMPORARY SEEDING)

#### **DEFINITION**

The establishment of temporary vegetative cover with fast growing seedings for seasonal protection on disturbed or denuded areas.



#### **PURPOSE**

- Reduce runoff and sediment damage of down stream resources
- Protect the soil surface from erosion
- Improve wildlife habitat
- Improve aesthetics
- Improve tilth, infiltration, and aeration as well as organic matter for permanent plantings

#### INSTALLATION

- Apply mulch or temporary grassing to all exposed areas within 14 days of disturbance.
- Applicable to rough graded areas that will be exposed for less than 6 months.
- Coordinate with permanent measures to ensure economical and effective stabilization.
- Take note of which species are not appropriate for companion crop plantings.
- When the soil has been sealed by rainfall or consists of smooth cut slopes, scarify the soil in order to provide a place for the seed to lodge and germinate.



- Apply agricultural lime at the rate determined by soil test pH.
- Apply lime before land preparation and incorporate with a disk, ripper, or chisel.
- On steep slopes, apply fertilizer hydraulically.
- Select grass or grass-legume mixtures based on the area and season of the year.
- Apply seed uniformly by hand, cyclone seeder, drill, culti-packer-seeder, or hydraulic seeder.
- The appropriate depth of planting is 10x the seed diameter.
- Apply irrigation at a rate that will not cause runoff and erosion. Thoroughly wet the soil to insure germination of the seed.

#### **MAINTENANCE**

- Re-seed areas where an adequate stand of temporary vegetation fails to emerge.
- If optimum conditions for temporary vegetation is lacking, mulch can be used a singular erosion control device.

#### **REFERENCES**

Ds1

Disturbed Area Stabilization (With Mulching Only)

Tac

**Tackifiers** 





Figure 2. Browntop Millet



Figure 3. Ryegrass



Figure 3. Rye

Table 1. Some Temporary Plant Species, Seeding Rates and Planting Dates

| Charina                                     | Rates Per            | Rates per          | Planting Dates by Region |            |            |  |
|---|----------------------|--------------------|--------------------------|------------|------------|--|
| Species                                     | 1,000 sq. ft.        | Acre               | M-L                      | Р          | С          |  |
| Barley Alone<br>Barley in Mixtures          | 3.3 lbs.<br>.6 lbs.  | 3 bu.<br>.5 bu.    | 9/1-10/31                | 9/15-11/15 | 10/1-12/31 |  |
| Lespedeza, Annual<br>Lespedeza in Mixtures  | 0.9 lbs.<br>0.2 lbs. | 40 lbs.<br>10 lbs. | 3/1-3/31                 | 3/1-3/31   | 2/1-2/28   |  |
| Lovegrass, Weeping<br>Lovegrass in Mixtures | 0.1 lbs.<br>.05 lbs. | 4lbs.<br>2 lbs.    | 4/1-5/31                 | 4/1-5/31   | 3/1-5/31   |  |
| Millet, Browntop<br>Millet in Mixtures      | .9 lbs.<br>.2 lbs.   | 40 lbs.<br>10 lbs. | 4/15-6/15                | 4/15-6/30  | 4/15- 6/30 |  |
| Millet, Pearl                               | 1.1 lbs.             | 50 lbs.            | 5/15-7/15                | 5/1-7/31   | 4/15-8/15  |  |
| Oats Alone<br>Oats in Mixtures              | 2.99 lbs.<br>.7 lbs. | 4 bu.<br>1 bu.     | 9/15 -11/15              | 9/15-11/15 | 9/15-11/15 |  |



| Table 1. Come remporary Flam openies, decamy rates and Flaming Dates (continued) |                     |                 |                          |             |             |  |  |  |
|--|---------------------|-----------------|--------------------------|-------------|-------------|--|--|--|
| Species  | Rates Per           | Rates per       | Planting Dates by Region |             |             |  |  |  |
| Species  | 1,000 sq. ft.       | Acre            | M-L                      | Р           | С           |  |  |  |
| Rye (Grain) Alone<br>Rye in Mixtures   | 3.9 lbs.<br>.6 lbs. | 3 bu.<br>.5 bu. | 8/15-10/31               | 9/15/-11/30 | 10/1-12/31  |  |  |  |
| Ryegrass   | 0.9 lbs.            | 40 lbs.         | 8/15-11/15               | 9/1-12/15   | 9/15-12/31  |  |  |  |
| Sudangrass   | 1.4 lbs.            | 60 lbs.         | 5/1-7/31                 | 5/1-7/31    | 4/1-7/31    |  |  |  |
| Triticale Alone<br>Triticale in Mixtures   | 3.3 lbs.<br>.6 lbs  | 3 bu.<br>.5 bu. | NA                       | NA          | 10/15-11/30 |  |  |  |
| Wheat Alone<br>Wheat in Mixtures   | 4.1 lbs.<br>.7 lbs. | 3 bu.<br>.5 bu. | 9/15 -11/30              | 10/1-12/15  | 10/15-12/31 |  |  |  |

- 1. Unusual site conditions may require heavier seeding rates.
- 2. Seeding dates may need to be altered to fit temperature variations and local conditions.
- 3. For Major Land Resource Areas (MLRAs), see page 60.
- 4. Seeding rates are based on pure live seed (PLS).

Table 2. Fertilizer Requirements for Temporary Vegetation

| Types of Species                             | Planting Year | Fertilizer<br>(N-P-K) | Rate<br>(lbs./acre) | N Top Dressing<br>Rate (lbs./acre) |
|--|---------------|-----------------------|---------------------|------------------------------------|
| Cool season grasses First Second Maintenance |               | 6-12-12               | 1500                | 50-100                             |
|  |               | 6-12-12               | 1000                |                                    |
|  |               | 10-10-10              | 400                 | 30                                 |
| Cool seasn grasses & legumes                 | First         | 6-12-12               | 1500                | 0-50                               |
|  | Second        | 0-10-10               | 1000                |                                    |
|  | Maintenance   | 0-10-10               | 400                 |                                    |
| Temporary cover crops seeded alone           | First         | 10-10-10              | 500                 | 30                                 |
| Warm season grasses                          | First         | 6-12-12               | 1500                | 50-100                             |
|  | Second        | 6-12-12               | 800                 | 50-100                             |
|  | Maintenance   | 10-10-10              | 400                 | 30                                 |





# DISTURBED AREA STABILIZATION

(WITH PERMANENT SEEDING)

#### **DEFINITION**

The planting of perennial vegetation such as trees, shrubs, vines, grasses, or legumes on exposed areas for final permanent stabilization.



#### **PURPOSE**

- Protect the soil surface from erosion
- Reduce damage from sediment and runoff to down-stream areas
- Improve wildlife habitat and visual resources
- Improve aesthetics

#### **INSTALLATION**

- Use conventional planting methods where possible.
- Final Stabilization means that 100% of the soil surface is uniformly covered in permanent vegetation with a density of 70% or greater, or landscaped according to the plan (uniformly covered landscaping materials in planned lanscaped areas), or equivalent permanent stabilization measures.
- Select plants species based on site and soil conditions, planned use and maintenance of the area, time of year, method of planting, and the needs of the land user. (Refer to Table 1)



- Apply agricultural lime at a rate of 1-2 tons/ acre unless soil tests indicate otherwise.
   Please refer to Table 2 for initial fertilization, nitrogen, topdressing, and maintenance fertilizer requirements for each species.
- Apply seed hydraulically. If using conventional methods, use a culti-packer seeder, drill, rotary seeder, or by hand.
- Cover the seed lightly with 1/8"-1/4" of soil for small seed and 1/2"-1" of soil for large seed when using a cultipacker.
- Check seed tags for % germination & % purity in order to calculate Pure Live Seed (PLS), which is the percentage of the seeds that are pure and will germinate.
- Mulch is required for all permanent vegetation applications. Please refer to **Ds1** for application rates and anchoring methods for different materials.
- Irrigate when the soil is dry and at a rate that will not cause runoff.

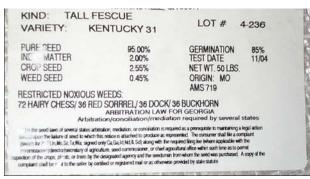


Figure 1. Typical Tag on a Bag of Seed

#### PLS Example

Tall Fescue

85% germination & 95% purity

PLS = 0.85 germination x 0.95 purity

PLS = 80.75%

Seeding rate = 50 lbs. PLS/acre = 61.92 lbs/acre PLS 80.75% PLS

Table 1. Some Permanent Plant Species, Seeding Rates, and Planting Dates

| Species   | Rates per<br>Acre  | Rates per           | Pla       | inting Dates<br>Region | by        | Remarks   |
|---|--------------------|---------------------|-----------|------------------------|-----------|---|
|   | Acre               | 1,000 sq. ft        | M- L      | Р                      | С         |   |
| Bahia, Pensacola<br>Alone or with temporary cover<br>With other perennials          | 60 lbs.<br>30 lbs. | 1.4 lbs.<br>0.7 lb. |           | 4/1 -5/31              | 3/1-5/31  | Low growing; sod producing;<br>will spread into Bermuda<br>lawns. |
| Bahia, Wilmington<br>Alone or with temporary cover<br>With other perennials         | 60 lbs.<br>30 lbs. | 1.4 lbs.<br>0.7 lb. | 3/15-5/31 | 3/1-5/31               |           | Same as above   |
| Bermuda, Common<br>(Hulled seed)<br>Alone<br>With other perenials                   | 10 lbs.<br>6 lbs.  | 0.2 lb.<br>0.1 lb.  |           | 4/1-5/31               | 3/15-5/31 | Quick cover; low growing;<br>sod forming; needs full sun.         |
| Bermuda, Common<br>(Unhulled seed)<br>With temporary cover<br>With other perennials | 10 lbs.<br>6 lbs.  | 0.2 lb.<br>0.1 lb   |           | 10/1-2/28              | 11/1-1/31 | Plant with Winter annuals.<br>Plant with Tall Fescue              |

Table 1. Some Permanent Plant Species, Seeding Rates, and Planting Dates (continued)

|    | Species  | Rates per<br>Acre  | Rates per           | Pla                          | anting Dates<br>Region | by        | Remarks   |
|----|--|--------------------|---------------------|------------------------------|------------------------|-----------|---|
|    |  | Acre               | 1,000 Sq. 11        | M- L                         | Р                      | С         |   |
|    | Bermuda Springs<br>Common lawn and forage                    | 40 cu. ft.         | 0.9 cu.ft.          |                              |                        |           | 1 cu. ft. = 650 sprigs<br>1 bu. = 1.25 cu. ft. or 800   |
|    | hybrids  | Sod plugs 3' x3'   |                     | 4/15-6/15                    | 4/1-6/15               | 4/1-5/31  | sprigs  |
| 29 | Centipede  | Blcok Sod<br>Only  | Block Sod<br>Only   |                              | 11/1-5/31              | 11/1-5/31 | Drought tolerant. Full sun or partial shade.  |
|    | Crown Vetch<br>With winter annuals<br>or cool season grasses | 15 lbs.            | 0.3 lb.             | 9/1-10/15                    | 9/1-10/15              |           | Mix with 30 lbs. Tall Fescue or<br>15 lbs. Rye; inoculate seed;<br>plant only North of Atlanta.           |
|    | Fescue, Tall<br>Alone<br>With other perennials               | 50 lbs.<br>30 lbs. | 1.1 lbs.<br>0.7 lb. | 3/1-4/15<br>or<br>8/15-10/15 | 9/1-10/15              |           | Can be mixed with perennial<br>Lespedezas or Crown Vetch;<br>not for droughty soils or heavy<br>use areas |

Table 1. Some Permanent Plant Species, Seeding Rates, and Planting Dates (continued)

|    | Species                         | Rates per<br>Acre | Rates per    | · I Kedion |           | Remarks    |   |
|----|---------------------------------|-------------------|--------------|------------|-----------|------------|---|
|    |                                 | Acre              | 1,000 Sq. II | M- L       | Р         | С          |   |
| 30 | Lespedeza, Sericea<br>Scarified | 60 lbs.           | 1.4 lbs.     | 4/1-5/31   | 3/15-5/31 | 3/1-5/15   | Widely adapted and low maintenance;<br>takes 2-3 years to establish; inoculate<br>seed with EL inoculant; mix with<br>Weeping lovegrass, Common<br>Bermuda, Bahia or Tall Fescue. |
|    | Unscarified                     | 75 lbs.           | 1.7 lbs.     | 9/1-2/28   | 9/1-2/28  | 9/1-2/28   | Mix with Tall Fescue or winter annuals.   |
|    | Seed-bearing hay                | 3 tons            | 138 lbs.     | 10/1-2/28  | 10/1-1/31 | 10/15-1/15 | Cut when seed is mature but before it shatters. Add Tall Fescue or winter annuals.  |

Table 1. Some Permanent Plant Species, Seeding Rates, and Planting Dates (continued)

|    | Species  | Rates per<br>Acre  | Rates per<br>1,000 sq. ft | Planting Dates by Region M- L P C |                       |  | Remarks  |
|----|--|--------------------|---------------------------|-----------------------------------|-----------------------|--|--|
| 31 | Lespedeza Ambro<br>Virgata or Appalow<br>Scarified<br>Unscarified                    | 60 lbs.<br>75 lbs. | 1.4 lbs.<br>1.7 lbs.      | M- L<br>4/1-5/31<br>9/1-2/28      | 3/15-5/31<br>9/1-2/28 | 3/1-5/15<br>9/1-2/28                               | Spreading growth with height of 18"-24"; good in urban areas; slow to develop good stands; mix with Weeping Lovegrass, Common Bermuda, Bahia Tall Fescue or winter annuals; do not mix with Sericea Lespededeza; inoculate seed with EL inoculant. |
|    | Lespedeza, Shrub (Lespedeza Bicolor or Lespedeza Thumbergii) Plants  3' x 3' spacing |                    | 10/1-3/31                 | 11/1-3/15                         | 11/15-2/28            | Plant in small clumps for wildlife food and cover. |  |

Table 1. Some Permanent Plant Species, Seeding Rates, and Planting Dates (continued)

|    | Species  |                    | Rates per           | Planting Dates by<br>Region |           |          | Remarks  |  |
|----|--|--------------------|---------------------|-----------------------------|-----------|----------|--|--|
|    |  |                    | 1,000 sq. ft        | M- L                        | Р         | С        | Nomano   |  |
| 3  | Lovegrass, weeping<br>Alone<br>With other perennials | 4 lbs.<br>2 lbs.   | 0.1 lb.<br>0.05 lb. | 4/1-5/31                    | 3/15-5/31 | 3/1-5/31 | Quick cover; drought tolerant;<br>grows well with Sericea<br>Lespedeza on road-banks and<br>other steep slopes; short lived. |  |
| 32 | Maidencane sprigs                                    | 2' x 3' spacing    |                     | 2/1-3/31                    | 2/1-3/31  | 2/1-3/31 | For very wet sites such as river banks and shorelines. Dig sprigs locally.   |  |
|    | Panicgrass, Altantic<br>Coastal                      | 20 lbs.            | 0.5 lb.             |                             | 3/1-4/30  | 3/1-4/30 | Grows well on coastal sand dunes; mix with Sericea Lespedeza but not on sand dune.   |  |
|    | Red Canary Grass<br>With other perennials            | 50 lbs.<br>30 lbs. | 1.1 lbs.<br>0.7 lb. | 8/15-10/15                  | 9/1-10/15 |          | Grows similar to Tall Fescue; for wet sites  |  |

Table 1. Some Permanent Plant Species, Seeding Rates, and Planting Dates (continued)

|  | Species                         | Rates per    | Rates per    | Planting Dates by<br>Region |           | by       | Remarks   |
|--|---------------------------------|--------------|--------------|-----------------------------|-----------|----------|---|
|  |                                 | Acre 1,000 s | 1,000 sq. ft | M- L                        | Р         | С        | Remains   |
|  | Sunflower, Aztec<br>Maximillian | 10 lbs.      | 0.2 lb.      | 4/15-5/31                   | 4/15-5/31 | 4/1-5/31 | Mix with Weeping Lovegrass<br>or other low growing grasses<br>or legumes. |

- 1. Rates are for broadcasted seed. If a seed drill is used, reduce the rates by one-half.
- 2. PLS is an abbreviation for Pure Live Seed. Refer to Glossary for an explanation of this term.
- 3. The resource areas are defined in the Glossary. See page 60 for Resource Area.
- 4. Seeding rates are based on pure live seeds (PLS).

Table 2. Fertilizer Requirements for Permanent Vegetation

| Types of Species                | Planting Year | Fertilizer<br>(N-P-K) | Rate<br>(lbs./ acre) | N Top Dressing<br>Rate (lbs./acre) |
|---------------------------------|---------------|-----------------------|----------------------|------------------------------------|
| Cool season grasses             | First         | 6-12-12               | 1500                 | 50-100                             |
|                                 | Second        | 6-12-12               | 1000                 |                                    |
|                                 | Maintenance   | 10-10-10              | 400                  | 30                                 |
| Cool grasses and legumes        | First         | 6-12-12               | 1500                 | 0-50                               |
|                                 | Second        | 0-10-10               | 1000                 |                                    |
|                                 | Maintenance   | 0-10-10               | 400                  |                                    |
| Warm season grasses             | First         | 6-12-12               | 1500                 | 50-100                             |
|                                 | Second        | 6-12-12               | 800                  | 50-100                             |
|                                 | Maintenance   | 10-10-10              | 400                  | 30                                 |
| Warm season grasses and legumes | First         | 6-12-12               | 1500                 | 50                                 |
|                                 | Second        | 0-10-10               | 1000                 |                                    |
|                                 | Maintenance   | 0-10-10               | 400                  |                                    |











Figure 2. Weeping Lovegrass



Figure 3. Sericea Lespedeza



Figure 4. Common Bermuda

#### **MAINTENANCE**

- Re-seed areas where an adequate stand of vegetation fails to emerge or where a poor stand exists.
- Maintain at least 6" of top growth under any use and management.
- Exclude traffic until the plants are well established.
- Please refer to Table 2 for second year and maintenance fertilizer rates.
- Apply one ton of agricultural lime every 4-6 years or as indicated by soil tests.
- Mow Bermudagrass, Bahiagrass, and Tall Fescue as desired.
- Mow Sericea Lespedeza only after frost to ensure that the seeds are mature.

#### **REFERENCES**

- Ds1 Disturbed Area Stabilization (With Mulching Only)
- Ds2 Disturbed Area Stabilization (With Temporary Seeding)
- Ss Slope Stabilization



# DISTURBED AREA STABILIZATION

(WITH SODDING)

#### **DEFINITION**

A permanent vegetative cover using sods on highly erodible or critically eroded lands.



#### **PURPOSE**

- Establish immediate ground cover
- · Reduce runoff and erosion
- Improve aesthetics and land value
- Reduce dust and sediments
- Stabilize waterways and critical areas
- · Filter sediments, nutrients and bugs
- Reduce downstream complaints
- Reduce likelihood of legal action
- Reduce likelihood of work stoppage due to legal action
- Increase "good neighbor" benefits

#### **INSTALLATION**

 Bring soil surface to final grade. Clear surface of trash, woody debris, stones and clods larger than 1". Apply sod to soil surfaces only and not frozen surfaces, or gravel type soils.



- Topsoil properly applied will help guarantee a stand. Don't use topsoil recently treated with herbicides or soil sterilants.
- Mix fertilizer into soil surface. Fertilize based on soil tests or Table 1. For fall planting of warm season species, half the fertilizer should be applied at planting and the other half in the spring.
- Agricultural lime should be applied based on soil tests or at a rate of 1-2 tons/acre.
- Lay sod with tight joints and in straight lines.
   Don't overlap joints. Stagger joints and do not stretch sod.

| Table 1.                          | Table 1. Fertilizer Requirements for Soil Surface Application |                    |        |  |  |
|-----------------------------------|---|--------------------|--------|--|--|
| Fertilizer<br>Type<br>(lbs./acre) | Fertilizer<br>Rate<br>(lbs./sq.ft.)                           | Fertilizer<br>Rate | Season |  |  |
| 10-10-10                          | 1000  | .025               | Fall   |  |  |

- On slopes steeper than 3:1, sod should be anchored with pins or other approved methods.
- Installed sod should be rolled or tamped to provide good contact between sod and soil.
- Irrigate sod and soil to a depth of 4" immediately after installation.
- Sod should not be cut or spread in extremely wet or dry weather.
- Irrigation should be used to supplement rainfall for a minimum of 2-3 weeks.

#### **MATERIALS**

- Sod selected should be certified. Sod grown in the general area of the project is desirable.
- Sod should be machine cut and contain 3/4" (+ or - 1/4") of soil, not including shoots or thatch.



Ds4

- Sod should be cut to the desired size within ±5%. Torn or uneven pads should be rejected.
- Sod should be cut and installed within 36 hours of digging.
- Avoid planting when subject to frost heave or hot weather, if irrigation is not available.
- The sod type should be shown on the plans or installed according to Table 2. See page 60 for your Resource Area.

| Table 2. Sod Planting Requirements |  |                  |                   |  |  |  |
|------------------------------------|--|------------------|-------------------|--|--|--|
| Grass                              | Varieties  | Resource<br>Area | Growing<br>Season |  |  |  |
| Bermudagrass                       | Bermudagrass Common<br>Tifway<br>Tifgreen<br>Tiflawn |                  | Warm<br>weather   |  |  |  |
| Bahiagrass                         | Pensacola  | P,C              | Warm<br>weather   |  |  |  |
| Centipede                          |  | P,C              | Warm<br>weather   |  |  |  |
| St. Augustine                      | Common<br>Bitterblue<br>Raleigh                      | С                | Warm<br>weather   |  |  |  |
| Zoysia                             | Emerald<br>Myer                                      | P,C              | Warm<br>weather   |  |  |  |
| Tall Fescue                        | Kentucky 31  | M-L, P           | Cool<br>weather   |  |  |  |

#### **MAINTENANCE**

- Re-sod areas where an adequate stand of sod is not obtained.
- New sod should be mowed sparingly. Grass height should not be cut less than 2"-3" or as specified.
- Apply one ton of agricultural lime as indicated by soil test or every 4-6 years.

 Fertilize grasses in accordance with soil tests or Table 3.

| Table 3. Fertilizer Requirements for Sod |                  |                       |                     |  |  |  |
|--|------------------|-----------------------|---------------------|--|--|--|
| Types<br>of<br>Species                   | Planting<br>Year | Fertilizer<br>(N-P-K) | Rate<br>(lbs./acre) | Nitrogen<br>Top<br>Dressing<br>Rate<br>(lbs./acre) |  |  |
| Cool                                     | First            | 6-12-12               | 1500                | 50-100   |  |  |
| season                                   | Second           | 6-12-12               | 1000                |  |  |  |
| grasses                                  | Maintenance      | 10-10-10              | 400                 | 30   |  |  |
| Warm                                     | First            | 6-12-12               | 1500                | 50-100   |  |  |
| season                                   | Second           | 6-12-12               | 800                 | 50-100   |  |  |
| grassed                                  | Maintenance      | 10-10-10              | 400                 | 30   |  |  |

#### **REFERENCES**

| Ds1 | Disturbed Area Stabilization |
|-----|------------------------------|
| וצע | (With Mulching Only)         |



# DUST CONTROL ON DISTURBED AREAS

#### **DEFINITION**

Controlling surface and air movement of dust on construction sites, roads, and demolition sites.



#### **PURPOSE**

- Prevent surface and air movement of dust from exposed soil surfaces.
- Reduce the presence of airborne substances that may be harmful or injurious to human health, welfare, or safety, or to animals or plant life.

#### **MATERIALS**

#### **Temporary Methods**

- <u>Mulches</u> See **Ds1 Disturbed Area Stabilization** (with Mulching only). Refer to specification **Tac Tackifiers** for the use of synthetic resin to bind mulch material.
- <u>Vegetative Cover</u> See **Ds2 Disturbed Area Stabilization** (with Temporary Seeding).
- <u>Spray-on Adhesives</u> For use on mineral soils, not muck soils. Refer to specification **Tac -Tackifiers**.



- <u>Tillage</u> Designed to roughen and bring clods to the soil surface. Begin plowing on windward side of site. Use chisel-type plows, spring-toothed harrows, or similar plows to achieve desired effect. This is an emergency measure to be used before wind erosion starts.
- <u>Irrigation</u> Sprinkle the site with water until the surface is wet. Repeat as needed.
- <u>Barriers</u> Use solid board fence, snow fence, burlap fence, crate walls, bales of hay, or similar material to control air currents and soil blowing. Place barriers at right angles at intervals of 15x their height to control wind erosion.
- <u>Calcium Chloride</u> Apply at a rate to keep the surface moist.

#### **Permanent Methods**

- <u>Permanent Vegetation</u> See **Ds3 Disturbed** <u>Area Stabilization</u> (with Permanent seeding).
   Existing trees and large shrubs may afford valuable protection if left in place.
- Topsoiling See specification **Tp Topsoiling**.
- Stone Cover surface with crushed stone or coarse gravel. See specification Cr -Construction Road Stabilization.

#### **MAINTENANCE**

- Prohibit traffic on surface after spraying.
- Supplement surface covering as needed.





#### **REFERENCES**

- Ds1 Disturbed Area Stabilization (With Mulching Only)
- Ds2 Disturbed Area Stabilization (With Temporary Seeding)
- Ds3 Disturbed Area Stabilization (With Permanent Vegetation)
- Ds4 Disturbed Area Stabilization (With Sodding)
- **Tac** Tackifiers
- **Cr** Construction Road Stabilization
- **Tp** Topsoiling

(This page left blank intentionally.)



# FLOCCULANTS & COAGULANTS

## FI-Co

#### DEFINITION

Formulated to assist in the solids/liquid separation of suspended particles in solution.

<u>Coagulant</u> - Required to help give body to the water. A coagulant neutralizes the repulsive electrical charges surrounding particles allowing them to "stick together" creating clumps or flocs that form a small to mid-size particle.

<u>Flocculent</u> - Facilitate the agglomeration or aggreation of the coagulated particles to form larger floccules and act as a net where it gathers up the smaller coagulated particles making a larger particle. This larger particle will slowly drop out of suspension.



#### **PURPOSE**

 Settle suspended sediment, heavy metals and hydrocarbons (TSS) in runoff water from construction sites for water clarification.

#### **INSTALLATION**

- Application shall conform to manufacturer's instructions and guidelines. FI-Co applications shall comply with all federal and local laws.
- Only anionic forms of FI-Co shall be used.

 This practice is not intended for application to surface waters of the state. It is intended for application within construction storm water ditches and storm drainage systems that feed into pre-constructed ponds or basins.

#### **MAINTENANCE**

 Maintenance shall consist of reapplying FI-Co via the measures above when turbidity levels are no longer met or the FI-Co is used up. Bricks, blocks, socks,logs and bags shall be maintained when sediment accumulates on the products.

#### STREAMBANK STABILIZATION

(USING PERMANENT VEGETATION)

#### **DEFINITION**

The use of readily available native plant materials to maintain and enhance streambanks, or to prevent, or restore and repair small streambank erosion problems.



#### **PURPOSE**

- Lessen the impact of rain directly on the soil.
- · Trap sediment from adjacent land.
- Form a root mat to stabilize and reinforce the soil on the streambank.
- Provide wildlife habitat.
- Enhance the appearance of the stream.
- Lower summertime water temperatures for a healthy aquatic population.

NOTE: Careful thought, planning and execution is required to assure that the streambank stabilization project is done efficiently and correctly. Please refer to GSWCC's <u>Guidelines for Streambank Restoration</u> for more detailed information.



#### **SELECTED PRACTICES**

- Revegetation includes seeding and sodding of grasses, seeding in combination with erosion control fabrics, and the planting of woody vegetation (shrubs and trees).
- Use jute mesh and other geotextiles to aid in soil stabilization and revegetation.

#### Live Stake

- Fresh, alive woody plant cuttings tamped into the ground as stakes, intended to root and grow into mature shrubs that will stabilize soils and restore the riparian zone habitats.
- · Willow species work best.
- Provides no immediate streambank stabilization.

#### LIVE STAKING CROSS-SECTION

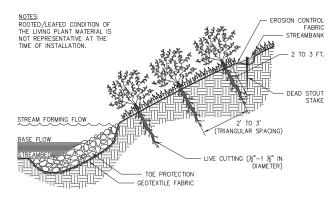


Figure 1. Illustration of a Live Stake

#### Joint Planting

- Installation of live willow stakes between rock previously placed along the streambank.
- Rock needs to be loosely dumped or hand placed and no thicker than 2 ft.
- Enables a bank previously installed with conventional rip-rap to become naturalized.





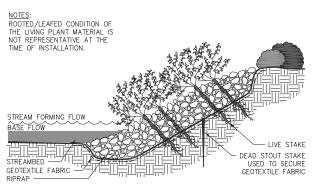


Figure 2. Illustration of Joint Planting

#### Live Fascine

- Sausage-like bundles of live cut branches placed into trenches along the streambank.
- · Willow species work best.
- Provides immediate protection from erosion when properly used and installed.
- Creates very little site disturbance as compared to other systems.
- Works especially well when combined with surface covers such as jute mesh or coir fabrics.



LIVE FASCINE CROSS-SECTION DETAIL

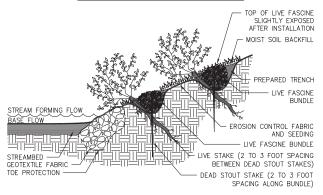


Figure 3. Illustration of a Live Fascine 50

#### Brushmattress

- Combination of living units that form an immediate protective surface cover over the streambank.
- Living units used include live stakes, live fascines, and a mattress branch cover (long, flexible branches placed against the bank surface).
- Requires a great deal of live material.
- Complicated and expensive to evaluate, design, and install.
- Captures sediment during flood conditions.
- Produces habitat rapidly, and quickly develops a healthy riparian zone.

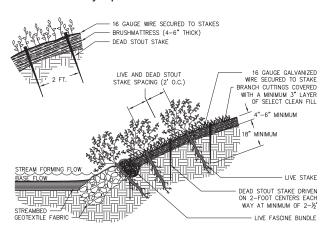


Figure 4. Illustration of a Brushmattress

#### Live Cribwall

- A rectangular framework of logs or timbers, rock, and woody cuttings.
- Requires a great deal of assessment and understanding of stream behavior.
- Can be complicated and expensive if a supply of wood and some volunteer help is not available.
- Develops a natural streambank or upland slope appearance after it has begun to grow.



Sb

- Provides excellent habitat for a variety of fish, birds, and animals.
- Very useful where space is limited on small, narrow stream corridors.

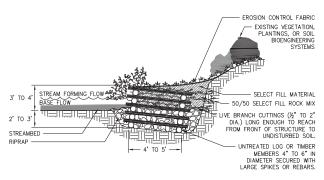


Figure 5. Illustration of a Live Cribwall

#### Branchpacking

- Process of alternating layers of live branches and soil, incorporated into a hole, gully, or slumped-out area in a slope or streambank.
- Moderate to complex level of difficulty for construction.
- Produces an immediate filter barrier, reducing scouring conditions, repairing gully erosion, and providing habitat cover and bank reinforcement.

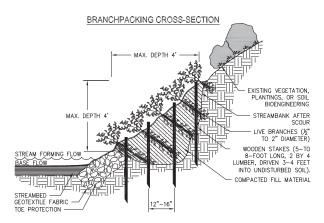


Figure 6. Illustration of Branchpacking

 One of the most effective and inexpensive methods for repairing holes in earthen embankments along small stream sites.

| Table 1. Streambank Erosion Protection<br>Measures Relative Costs Complexity |                        |                           |  |  |  |
|--|------------------------|---------------------------|--|--|--|
| Measure  | Relative<br>Cost       | Relative<br>Complexity    |  |  |  |
| Live stake   | Low                    | Simple                    |  |  |  |
| Joint planting   | Low*                   | Simple*                   |  |  |  |
| Live fascine   | Moderate               | Moderate                  |  |  |  |
| Brushmattress  | Moderate               | Moderate<br>to<br>Complex |  |  |  |
| Live cribwall  | High                   | Complex                   |  |  |  |
| Branchpacking  | Moderate               | Moderate<br>to<br>Complex |  |  |  |
| Conventional vegetation  | Low to<br>Moderate     | Simple<br>to<br>Moderate  |  |  |  |
| Conventional bank armoring (riprap)  | Moderate<br>to<br>High | Moderate<br>to<br>Complex |  |  |  |

<sup>\*</sup>Assumes rock is in place

#### **MAINTENANCE**

- Check banks after every high-water event, fixing gaps in the vegetative cover at once with structural materials or new plants, and mulching if necessary.
- Fresh cuttings from other plants may be used for repairs.
- When fertilizer is applied on the surface, it is best to apply about one-half at planting, onefourth when new growth is about 2" tall, and one-fourth about six weeks later.

#### **REFERENCES**

- Ds1 Disturbed Area Stabilization (With Mulching Only)
- Ds2 Disturbed Area Stabilization (With Temporary Seeding)
- Ds3 Disturbed Area Stabilization (With Permanent Vegetation)
- Ds4 Disturbed Area Stabilization (With Sodding)
- Ss Slope Stabilization

Guidelines for Streambank Restoration, Georgia Soil and Water Conservation Commission (This page left blank intentionally.)

#### SLOPE STABILIZATION

#### **DEFINITION**

A protective covering used to prevent erosion and establish temporary or permanent vegetation on steep slopes, shore lines, or channels.

#### **Rolled Erosion Control Products (RECP)**

 A natural fiber blanket with single or double photodegradable or biodegradable nets.

#### **Hydraulic Erosion Control Products (HECP)**

 HECP shall utilize straw, cotton, wood or other natural based fibers held together by a soil binding agent which works to stabilize soil particles. Paper mulch should not be used for erosion control.



#### **PURPOSE**

 Provide a cover layer that stabilizes the soil and acts as a rain drop impact dissipater while providing a microclimate which protects young vegetation and promotes its establishment.

#### INSTALLATION

- Installation and stapling of RECPs and application rates for the HECPs shall conform to manufacturer's guidelines for application.
- Hydraulic erosion control products shall be prepackaged from the manufacturer. Field mixing of performance enhancing additives will not be allowed. Fibrous components should be all natural or biodegradable.





Figure 1. Hydroseeding on disturbed areas

#### **MAINTENANCE**

- Inspect all erosion control blankets and matting periodically after installation. Inspect immediately after rainstorms to check for erosion and undermining.
- · Repair all dislocations and failures immediately.
- Re-install all materials after washouts or breakage occurs. Repair damage to the slope or ditch first.
- Monitor all areas until they are permanently stabilized.



Figure 2. Installation of Jute Matting



# BLANKET AND MATTING CROSS-SECTIONS UPSTREAM TERMINAL TRANSVERSE CHECK SLOT OFFICE OF THE STATE OF THE WAT LIGHT WITH A CHOSS STEP 2: STAVE WAT LIGHT WITH A CHOSS STEP 2: STAVE WAT INTO SLOT. STEP 2: STAVE MAT INTO SLOT. A STAVE MAT INTO SLOT. STEP 3: TUCK MAT LAP INTO SLOT AND STAVE. STEP 3: TUCK MAT LAP INTO SLOT AND STAVE. STEP 3: TUCK MAT LAP INTO SLOT AND STAVE. STEP 3: TUCK MAT LAP INTO SLOT AND STAVE. STEP 3: TUCK MAT LAP INTO SLOT AND STAVE. STEP 3: TUCK MAT LAP INTO SLOT AND STAVE. STEP 3: TUCK MAT LAP INTO SLOT AND STAVE. STEP 3: STAVE MAT IND SLOT. STEP 3: TUCK MAT LAP INTO SLOT AND STAVE. STEP 3: STAVE MAT IND SLOT. STEP 3: TUCK MAT LAP INTO SLOT AND STAVE. STEP 3: STAVE MAT IND SLOT. STEP 3: TUCK MAT LAP INTO SLOT AND STAVE. STEP 3: STAVE MAT IND SLOT. STEP 4: STAVE MAT IND SLOT. STEP 3: TUCK MAT LAP INTO SLOT AND STAVE. STEP 4: STAVE MAT IND SLOT. STEP 3: TUCK MAT IN

Figure 2. Typical Installation Guidelines for RECP

(This page left blank intentionally.)



#### **TACKIFIERS**



#### **DEFINITION**

A substance used as tie-down for soil, compost, seed, straw, hay or mulch. They hydrate in water and readily blend with other slurry materials to form a homogenous slurry.



#### **PURPOSE**

The purpose of tackifiers are to reduce soil erosion from wind and water on construction sites. It also increases the performance of the mulching material, so that it can:

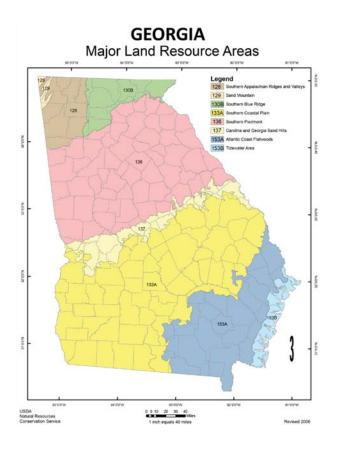
- · Increase infiltration.
- · Increase soil fertility
- · Control undesirable vegetation.
- Reduce runoff stormwater turbidity and loss of topsoil.
- Modify soil temperature.
- · Increase soil cohesion and stabilization.
- · Enhance seed germination

#### **CONDITIONS**

This practice is intended for direct soil surface application to sites where the timely establishment of vegetation may not be feasible or where vegetative cover is absent or inadequate.

#### **CRITERIA**


- All organic mulching materials shall be anchored by tackifiers/binders or matting/netting. Tackifiers and binders are used to anchor wood cellulose, wood pulp fiber, and other mulch materials applied with hydroseeding equipment.
- Only <u>anionic</u> forms of PAM shall be used. Not harmful to plants, animals, and aquatic life.
- Application rates shall conform to manufacturer's guidelines for application.
- Shall not reduce infiltration rates.
- All organic tackifiers must be derived from natural plant sources.
- Contain no growth or germination inhibiting materials.
- Synthetic fibers shall be of nylon or polyester blends.
- There are 5 types of tackifiers:
  - Tac-1 Synthetic Polymers
  - Tac-2 Organic Polymers
  - Tac-3 Synthetic/Organic Blends
  - Tac-4 Organic Polymers w/ Synthetic Fibers
    - **Tac-5** Synthetic/Organic Blends w/ Synthetic Fibers

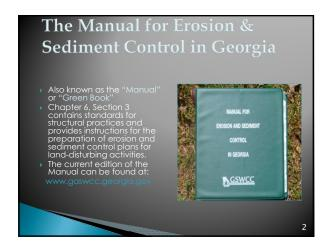


(This page left blank intentionally.)

# Insert Tab 6 Structural Measures

#### Back of Tab





# **Equivalent Product List**

- The products and practices presented in this presentation show the standard installation methods for each conventional BMP. New products and practices may not necessarily meet the requirements for each conventional BMP. Please see the Equivalent Best Management Practice List for specific manufacturer guidelines and specifications.
- The current Equivalent BMP List can be found at: http://gaswcc.georgia.gov/ under "Documents List"

# Shall/Will, Should, and May

- Shall or Will A mandatory condition. When certain requirements are described with the "shall" or "will" stipulations, it is mandatory that the requirements be met.
- Should An advisory condition. Considered to be recommended but not mandatory
- May A permissive condition. No requirement is intended.

4

#### 

### Check Dam




- Definition
- A temporary grade control structure, or dam constructed across a swale, drainage ditch, or area of concentrated flow.
- Purpose
  - Reduce velocity of storm water
  - Filter sediment
  - Stabilize the grade
- Not to be used in a live stream

# Check Dam Installation Criteria Side slopes shall be 2:1 or flatter Drainage Area (2) acres for Stone Check Dams (1) acre for Straw-Bale & Compost Filter Sock Check Dams

# **Stone Check Dams**




- Installation Criteria
- The center of the check dam shall be at least 9" lower than the outer edges.
- Geotextile should be used as a separator between the stone and soil base
- Stone size shall be between 2"-10"
- The maximum spacing between dams should be such that the toe of the upstream dam is at the same elevation as the top of the downstream dam
- Dam height should always be a maximum of 2 feet measured to the center of the check dam





### Straw-Bale Check Dams Cd-Hb



- Installation Criteria
  - Bales should be bound with wire or nylon string
  - The bales should be placed in rows with bale ends tightly abutting the adjacent bales
  - The bales in the upstream row should be buried at least 6" deep
  - The 2<sup>nd</sup> row of bales act as a splash pad and should be entrenched so that the wide side is level with the ground







# **Channel Stabilization**



- Definition
- Improving, constructing or stabilizing an open channel for water conveyance.
- Purpose
- Prevent erosion and sediment deposition
- Provide adequate capacity for flood water, drainage, or other water management practices
- This standard only applies to channels conveying intermittent flow, not a continuous, live stream.





### **Channel Stabilization**



- Design Criteria
- Category 3 (≥ 10 ft/sec)
  - · Concrete Lining
  - Grade Stabilization Structure - These structures are used where excessive grades are present or water is to be lowered structurally from one elevation or another.



17

### **Construction Exit**



- Definition
  - A stone stabilized pad located at any point where traffic will be leaving a construction site to a public right-of-way, street, alley, sidewalk or parking area.
- Purpose
- Reduce or eliminate the transport of mud from the construction area onto public rights-of-way by motor vehicles of by runoff.
- Required at all points of construction access

### **Construction Exit**

(Co)

It is recommended the Co be excavated to a depth of

3" and be cleared of all vegetation and roots

- Installation Criteria
  - Length = 50 ft.
  - Width = 20 ft.
  - Thickness = 6"
  - Aggregate Size = 1.5"- 3.5"
  - · Geotextile shall be placed between the aggregate and the soil base
  - When construction is less than 50 ft. from the paved access, the length shall be from the edge of the existing pavement to the permitted building being constructed



#### Construction Road Stabilization Cr



- Definition
  - A travel-way constructed as part of a construction plan including access roads, subdivision roads, parking areas, and other on-site vehicle transportation routes.
- Purpose
  - Provide a fixed travel route for construction traffic and reduce erosion for the subsequent regrading of permanent roadbeds between time of initial grading and final stabilization.

### Construction Road Stabilization (cr



- Design Criteria
  - The grades for a temporary road should not exceed 10% for lengths less than 200 ft.
  - · Geotextile should be applied to the roadbed for additional stability
  - A 6" layer of coarse aggregate shall be applied immediately after grading
  - Road Widths
  - · One-way traffic 14 ft.
  - · Two-way traffic 20 ft.
  - · Two-way trailer traffic 24 ft.

22

#### Construction Road Stabilization Cr



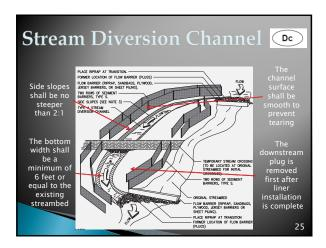



23

### **Stream Diversion Channel** ©



- Definition
- A temporary channel constructed to convey flow around a construction site while a permanent structure is being constructed in the stream channel.
- Purpose
- To protect the streambed from erosion and to allow work "in the dry".
- Shall only be used on flowing streams with a drainage area less than 1 square mile (640
- Stream buffer variance from the GA EPD may be required. All other appropriate agencies, including the Army Corps of Engineers, shall be contacted to ensure compliance.



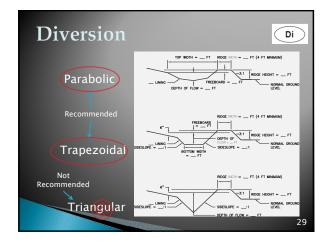


# Diversion Definition A ridge of compacted soil, constructed above, across, or below a slope. Purpose Reduce the erosion of steep, or otherwise highly erodible areas by reducing slope lengths and intercepting storm runoff. Applicable when runoff from higher areas is or has the potential for damaging property, causing erosion, contributing to pollution, flooding, or interfering with the establishment of vegetation.

# Diversion

Di

- Design Criteria
  - Ridge shall be compacted and designed to have stable side slopes that are no steeper than 2:1.
  - Channel
  - On steeper slopes, narrow and deep channels may be required.
  - On gentle slopes, broad and shallow channels are usually applicable.
  - Outlet Every diversion should have an adequate outlet.





### Temporary Downdrain Structure On1

- Definition
- A temporary structure used to convey concentrated storm water runoff down the face of cut or fill slopes.
- Purpose
- Safely convey storm water runoff from one elevation to another without causing slope erosion in order to allow the establishment of vegetation on the slope.
- Removed once the permanent storm water disposal system is in installed.

31

# Temporary Downdrain Structure On1

Design Criteria Placement - Shall be located on undisturbed soil or well-compacted fill Diameter - Shall provide sufficient capacity required to convey the maximum expected runoff expected


during the life of the

drain

| Pipe Diameter<br>(inches) |
|---------------------------|
| 10                        |
| 12                        |
| 18                        |
|                           |
|                           |

# Temporary Downdrain Structure On1

- Installation Criteria
  - Install heavy duty, flexible materials such as nonperforated, corrugated plastic pipe or flexible
- Fill should be compacted around the inlet section to prevent the pipe from being washed out
- Use grommets or stakes to anchor the pipe at intervals not to exceed 10 ft.
- Ensure all pipe connections are watertight
- o Install a stabilized outlet with rock riprap





| Permanent Downdrain Structure (Dn2)  |
|--|
| <ul> <li>Definition</li> <li>A permanent structure used to safely convey<br/>surface runoff from the top of a slope to the bottom<br/>of the slope.</li> </ul> |
| <ul> <li>Purpose</li> <li>Minimize erosion due to concentrated storm water<br/>runoff on cut or fill slopes .</li> </ul>                                       |
|  |

#### Permanent Downdrain Structure (Dn2)



- Design Criteria
  - The following types may be used
  - Paved Flume
  - Pipe
  - Sectional
  - These structures should be designed by professionals familiar with these structures.
  - Flumes shall be adequately designed to safely convey the 25-year, 24-hour storm
  - Outlets must be stabilized in accordance with **St** -**Storm Drain Outlet Protection**

37



# **Filter Ring**



- Definition
  - A temporary stone barrier constructed at storm drain inlets and pond outlets.
- Purpose
  - Reduce flow velocities
  - Prevent failure of other sediment control devices
  - Prevent sediment from leaving the site or enter drainage systems
- Shall be used in conjunction with other sediment control measures.

# **Filter Ring**



- Design Criteria
  - Location
  - Shall surround all sides of the structure receiving runoff from the disturbed area and be placed no less than 4 ft. from the structure. When placed in front of a retrofit, it should be no less than 8-10 ft. from the retrofit.
  - Stone size
  - 3-5 inch stone for inlets with diameters <12 in
  - 10-15 inch stone for inlets with diameters >12 in
- Height
- No less than 2 ft. from grade
- Structure is temporary and should be removed when the project is stabilized.

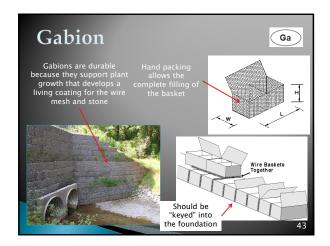
40



### Gabion



- Definition
  - Large, multi-celled, welded wire or rectangular wire mesh boxes
- Purpose
- Used in the construction of erosion control structures, retaining walls, abutments, check dams, and channel revetments to stabilize steep or highly erosive slopes
- Should be prepared by a design professional familiar with the use of gabions.



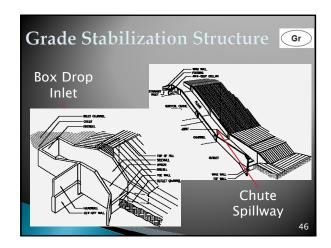
### Grade Stabilization Structure Gr

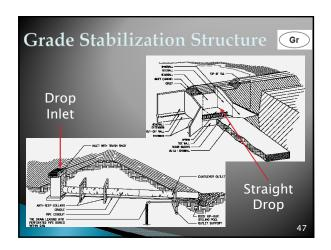


- Definition
- A structure used to stabilize the grade in a natural or artificial channel
- Purpose
- Prevent the formation of gullies
- Reduce erosion and sediment pollution
- Does not apply to sites where water is to be impounded
- Shall be placed on compacted earth-fill

44

# Grade Stabilization Structure Gr Installation Criteria Construct with concrete, rock, 4 TypesBox Drop InletChute SpillwayDrop Inlet masonry, steel, aluminum or treated wood, or by soil bioengineering methods Place geotextile under the structure Provide an adequate outlet for discharge







# Level Spreader




- Definition
- A storm flow outlet device constructed at zero grade across the slope
- Purpose
- Dissipate storm flow energy by converting concentrated storm runoff into sheet flow
- Discharge at a non-erosive velocity onto undisturbed areas stabilized by existing vegetation
- Must be constructed on undisturbed stabilized soil (not fill)

49

# Level Spreader



- Design Criteria
- Length Determined by estimating the peak flow from the 10-year, 24-hour storm
- Width Minimum of 6 ft.
- The depth from the lip of the level spreader shall be a minimum of 6" and uniform across its length
- The level lip shall transition to 0% grade and discharge onto undisturbed stabilized areas



# Level Spreader





52

# **Rock Filter Dam**



- Definition
- A temporary stone filter dam installed across a drainage-way or in conjunction with a temporary sediment trap
- Purpose
  - Serve as a sediment filtering device
- Reduce the velocity of storm water in a channel
- For use in small channels that drain 50 acres or less
- > Should be located as close to the source of sediment as possible

53

### **Rock Filter Dam**



- Installation Criteria
  - Should be located as close to the source of sediment as possible
  - The center of the dam shall be at least 9" lower than the outer edges
  - Side slopes should be 2:1 or flatter
  - Minimum top width of 6'
  - Geotextile should be used as a separator between the stone and soil base
  - Stone size shall be determined by design criteria established in Appendix C

# Rock Filter Dam Rd

# **Retaining Wall**

Re

- Definition
- A wall constructed of one or more of the following: concrete masonry, reinforced concrete, cribbing, treated timbers, steel pilings, gabions, stone drywall, rock riprap, etc.
- Purpose
- Assist in the stabilization of cut or fill slopes where a stable slope is not attainable without the use of a wall
- Requires a specific design by a design professional

56

# **Retaining Wall**





### Retrofit

Rt

- Definition
- A device or structure placed in front of a permanent storm water detention pond outlet or roadway drainage structure to serve as a temporary filter
- Purpose
- Allow a permanent storm water detention basin or roadway drainage structure to function as temporary sediment storage for land-disturbing projects
- Not to be used in basins on live streams
- Shall be removed when project is permanently stabilized

58

# Perforated Half-Round Pipe RLP



- Only in detention ponds with < 30 acre total drainage area
- Never to be used on exposed pipe or winged headwall
- Diameter of half-round pipe should be 1.5x the diameter of the principal pipe outlet or wider than the greatest width of the concrete weir
- Shall be affixed by means (bolts, etc.) to the concrete outlet structure

59


# Perforated Half-Round Pipe Securely fastened

### **Slotted Board Dam**



- Used in detention ponds with drainage areas up to 100 acres.
- Used in roadway drainage structures with drainage areas <30 acres.</li>
- Should be installed with minimum 4"x4" posts
- Boards should have ½"-1" space between them
- Minimum 3"-4" stone filter or approved filter fabric should be installed on the upstream side of the board dam

61



# Silt Control Gate Shall only be used on roadway drainage structures with the following inlets: Winged Headwalls Tapered Headwalls Straight Headwalls Open End Pipes Flared End Sections An approved silt fence fabric shall be securely fastened to the front of the structure Post shall be 4"x4" treated lumber with no spaces between the boards Drainage area shall not exceed 50 acres





# Design Criteria Shall not be installed across streams, ditches, waterways, or other concentrated flow areas The type of sediment barrier depends on whether the area is sensitive or non-sensitive A splash pad or other outlet protection device should be provided for any point where flow may overtop the sediment barrier When using multiple types of sediment barriers in a single run, the barriers must overlap 18" or as specified


# Sediment Barrier




- Non-sensitive Areas
- Should have a support spacing of no greater than 6 ft. on center, with each post being driven into the ground a minimum of 18".
- Classifications
- Type A Silt Fence 36" wide
- Type B Silt Fence 22" wide
- · Compost Filter Sock
- Brush Barrier Only during Timber Clearing Operations

67

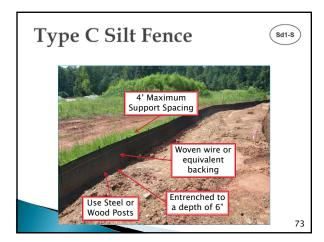
# Type A Silt Fence 6' Maximum Support Spacing No wire backing Entrenched to a depth of 6"







| Sediment Barrier  | -s |
|---|----|
| <ul> <li>Sensitive Areas</li> <li>Shall have a support spacing of no greater than 4 f on center, with each post being driven into the ground a minimum of 18".</li> <li>Classifications</li> <li>Type C Silt Fence</li> <li>36" wide with wire reinforcement or equivalent backing</li> <li>Almost 3x the flow rate as Type A Silt Fence</li> <li>To be used where runoff velocities are particularly high o where slopes exceed a vertical height of 10 ft.</li> </ul> |    |
|   | 72 |



# Type S Sediment Barrier Along all state waters and other sensitive groups of Type S sediment barrier shall

Along all state waters and other sensitive areas, 2 rows of Type S sediment barrier shall be used. The 2 rows of Type S should be placed a minimum of 36" apart.



74

# **Inlet Sediment Trap**

Sd2

- Definition
  - A temporary protective device formed at or around an inlet to a storm drain to trap sediment
- Purpose
- Prevent sediment from entering a storm drainage system prior to permanent stabilization
- Should be installed at all storm drain drop inlets that receive runoff from the disturbed area

# **Inlet Sediment Trap**



- Design Criteria
- On paved surfaces or where safety is a concern, a high flow trap should be used to negate the potentially negative effects of ponding
- On unpaved areas, a high retention trap should be taken into account
- Traps shall be self-draining unless they are otherwise protected in an approved fashion that will not present a safety hazard

76

### Excavated Inlet Sediment Trap Sd2

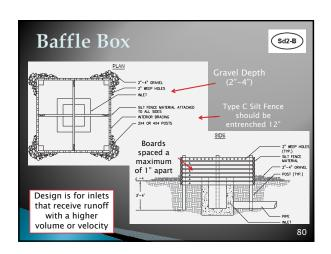


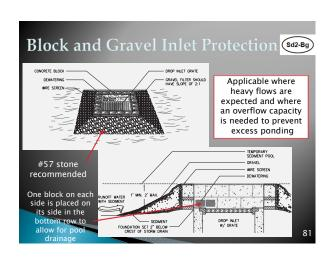
- An excavation may be created around the inlet sediment trap to provide additional sediment storage
- Sediment storage shall be calculated at 67 cy/ac drained
- The drainage area entering the trap shall be no greater than 1 acre
- A minimum depth of 1.5 ft. should be provided and the side slopes should not be steeper than 2:1

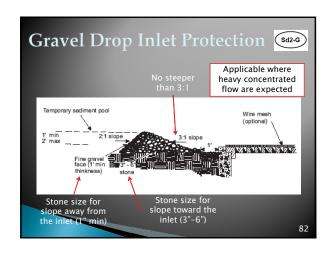
77

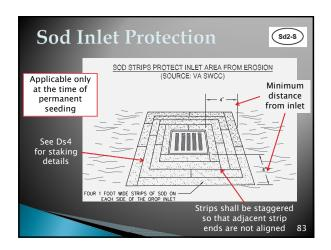
#### Filter Fabric with Supporting Frame Sd2-F Post should be evenly spaced around the perimeter of the inlet WIRE-BACKING GATHER EXCESS AT CORNERS Post Depth Design is for slopes (18") that drain a relatively flat area (≤ 5%)

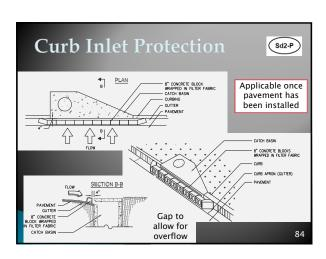















# Temporary Sediment Basin 🚥



- - A basin created by the construction of a barrier or dam across a concentrated flow area, or by excavating a basin, or by a combination of both.
- Components
  - Dam
  - Pipe Outlet
- **Emergency Spillway**
- Purpose
  - Detain runoff waters and trap sediment from erodible areas
  - Protect properties and drainage ways from excessive sedimentation and debris

86

# Temporary Sediment Basin (843)



- Design Criteria
  - Location Shall never be placed in live streams
  - Volume The sediment storage volume, as measured to the elevation of the crest of the principal spillway, shall be a minimum of 67 cy/ac drained
  - Shape Length to width ratio, where length is the distance between the inlet and outlet, should be greater than 2:1
  - Spillways The combined capacities of the principal and emergency spillway shall be sufficient to pass the peak rate of runoff from a 25-year, 24hour storm





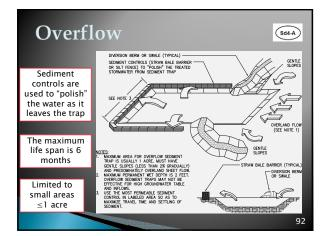
# Temporary Sediment Trap (Sd4)

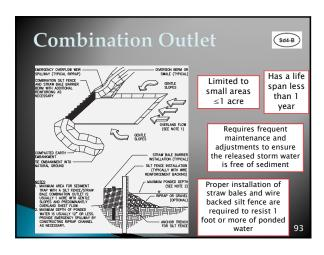
- Definition
  - A small temporary pond that drains a disturbed area so that sediment can settle out
- Purpose
  - Collect and store sediment from uphill sites that have been cleared and/or graded during construction
- Effective against coarse sediment, not as effective against silt or clay particles that remain suspended
- Lacks the pipe or riser associated with a Sd3

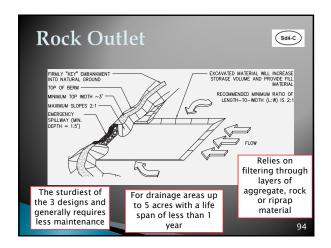
# **Temporary Sediment Trap** (Sd4)



- Design Criteria
- The height of the embankment shall not exceed 5.5
- The minimum top width of the embankment is 3 ft.
- Maximum pond depth is 4 ft. as measured from the bottom to the invert of the emergency spillway
- The length to width ratio shall be greater than 2:1
- The minimum volume shall be 67 cy/ac drained
- 3 Types
- Overflow
- Combination
- Rock







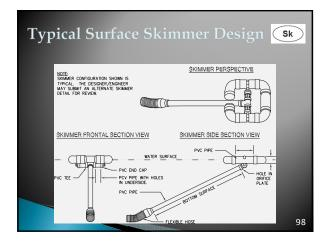


| Floating Surface Skimmer   | k  |
|--|----|
| <ul> <li>Definition</li> <li>A buoyant device that releases/drains water from<br/>the surface of sediment ponds, traps, or basins at<br/>controlled rate of flow</li> </ul>  | a  |
| <ul> <li>Purpose</li> <li>Discharge clearer water from the surface at a relatively uniform rate</li> <li>Reduce the retention time associated with meeting a desired water quality standard for discharge</li> </ul> | ı  |
|  | 96 |

# Floating Surface Skimmer (sk)



- Design Criteria
- It can replace the riser pipe as the principal spillway but it does not replace the emergency overflow
- Excavate a pit filled with riprap under the device to account for sediment accumulation
- A portion of the skimmer should be visible at all times
- Install the device according to the approved plan and manufacturer's instructions





# Seep Berm



- Definition
- A linear control device constructed as a diversion perpendicular to the direction of runoff to enhance dissipation and infiltration of the runoff, while creating multiple sedimentation chambers with the employment of intermediate dikes
- Purpose
- Allow the 2-year, 24-hour storm event to seep out while allowing larger flows to be diverted to a sediment storage area

100

# Seep Berm



- Design Criteria
- The berm shall have a minimum width of 12" across the top and shall not be taller than 4 ft. in height
- 2 or more intermediate dikes in a series shall be used for drainage areas greater than 1 acre
- The maximum spacing between the dikes should be such that the toe of the upstream dike is at the same elevation as the top of the downstream dike
- Proper compaction and stabilization shall be utilized for fill berms

101

# Seep Berm





Can be left in permanently to be utilized as a walking trail, etc.. once construction is complete

# Temporary Stream Crossing (sr

- Definition
  - A temporary structure installed across a flowing stream or watercourse for use by construction equipment
- Purpose
- A means for construction equipment and vehicles to cross streams or watercourses without moving sediment into state waters, damaging the streambed, or causing
- Should not be used on streams with a drainage area greater than 1 square mile, unless specifically designed to accommodate the additional drainage by a design professional

# **Temporary Stream Crossing** (Sr




- Design Criteria
- Structures may include bridges, round pipes, or pipe arches
- The structure shall be large enough to convey the 2-year, 24-hour storm without appreciably altering the flow characteristics
- The crossing shall be perpendicular to the stream
- The structure shall be protected from washout during periods of peak discharge by diverting water around the structure
- Should not be used by the general public

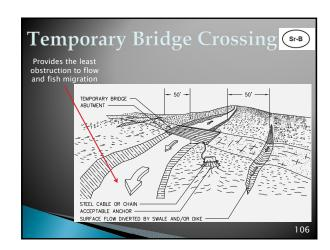
104

# **Typical Culvert Crossing** (Src)





| ≺ | ı | Ļ |
|---|---|---|



# Storm Drain Outlet Protection (st

- Definition
  - A paved and/or riprap channel section placed below storm drain outlets
- Purpose
- Reduce the velocity of flow before entering receiving channels below storm drain outlets





# **Surface Roughening**

Su

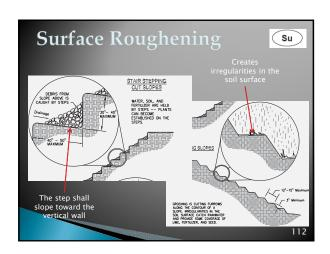
- Definition
   Providing a rough soil surface with horizontal depressions created by operating a tillage or other suitable implement on the contour
- Purpose
- Aid in the establishment of vegetative cover with seed
- Reduce runoff velocity and increase infiltration
- Reduce erosion and provide for sediment trapping
- If a slope is to be stabilized with erosion control blankets, the soil surface should not be roughened

110


## **Surface Roughening**



- Methods
  - Stair-step grading
  - Grooving
  - Tracking
- The selection of the appropriate method depends upon:
  - Slope steepness
  - Mowing requirements
  - $_{\circ}$  Whether the slope was formed by cutting or filling







## **Turbidity Curtain**

(Tc)

- Definition
- A floating or staked barrier installed within the water
- Purpose
  - Minimize the turbidity and silt migration from work occurring within the water
- Supplement to perimeter control BMPs at the water's edge
- A turbidity curtain is only allowed as a primary device when required permitting and variances have been obtained

115

# **Turbidity Curtain** (Tc) Staked Floating Curtain 116

# **Topsoiling**



- Definition
  - The stripping off of the more fertile top soil, storing it, then spreading it over the disturbed area after completion of construction activities
- Purpose
- Provide a suitable soil medium for vegetative growth on areas where other measures will not produce or maintain a desirable stand
- A pH range of 5.0 to 7.5 is acceptable

# **Topsoiling**

(Tp)

- Conditions
  - Recommended for sites with 2:1 or flatter slopes

  - The texture of the exposed subsoil or parent material is not suitable to produce adequate growth
     The soil material is so shallow that the rooting zone is not deep enough to support plants with continuing supplies of moisture and food
  - · The soil that is to be vegetated contains material that is toxic to plant growth
    A 4"-6" stripping depth is common

  - Stockpiles shall be contained by sediment barriers and stabilized in accordance with Ds1 and Ds2

118

# **Topsoiling**





119

#### **Tree Protection**



- Definition
  - Protection for desirable trees from injury during construction activity
- Purpose
  - To ensure the survival of desirable trees where they will be effective for erosion and sediment control, watershed protection, landscape beautification, dust and pollution control, noise reduction, shade and other environmental benefits



# Vegetated Waterway



- Definition
- A natural or constructed channel that is shaped and graded to the required dimensions and established in suitable vegetation
- Purpose
- Dispose of storm water runoff without causing damage either by erosion or flooding
- Shall be designed to convey the peak runoff from the 25-year, 24-hour storm event

122

## Vegetated Waterway



- Installation Criteria
  - Remove all trees, brush, stumps, etc... so as not to interfere with the proper functioning of the waterway
- · Compact all fills to prevent unequal settlement
- Stabilized in accordance with applicable vegetative
- Refer to the ES&PC Plan for design and channel shape



# Maintenance Clean-out Elevations • One-Half full (1/2) • Silt Fence • Check Dam • Rock Filter Dam • Inlet Sediment Trap • Retrofit • Temporary Sediment • Trap • Seep Berm

# **Summary**

- Structural BMPs control sedimentation after erosion has happened
- Maintenance requirements are important for each BMP to maintain efficient working measures
- Structural BMPs are typically the last line of defense on site
- BMPs with a hydraulic component must be designed appropriately by a design professional
- See the Equivalent BMP List for additional products which may not meet generic specifications in the Manual www.gaswcc.georgia.gov



# **Insert Yellow Sheet**

# **Back of Yellow Sheet**

## STRUCTURAL BEST MANAGEMENT PRACTICES

- (Cd) Check Dam
- **Ch** Channel Stabilization
- Co Construction Exit
- **Cr** Construction Road Stabilization
- (Dc) Stream Diversion Channel
- **Di** Diversion
- (Dn1) Temporary Downdrain Structure
- (Dn2) Permanent Downdrain Structure
- Fr Filter Ring
- **Ga** Gabion
- **Gr** Grade Stabilization Structure
- Level Spreader
- Rd Rock Filter Dam
- Retaining Wall
- Rt Retrofit
- Sd1 Sediment Barrier
- Sd2 Inlet Sediment Trap
- Sd3 Temporary Sediment Basin
- Sd4 Temporary Sediment Trap
- Sk Floating Surface Skimmer
- SpB Seep Berm
- (Sr) Temporary Stream Crossing

- St Storm Drain Outlet Protection
- Surface Roughening
- Tc Turbidity Curtain
- **Tp** Topsoiling
- Tr Tree Protection
- Wt Vegetated Waterway or Stormwater Conveyance Channel

The products and practices presented in this Field Manual show the standard installation methods for each conventional BMP. New products and practices may not necessarily meet the requirements for each conventional BMP. Please see the Equivalent Best Management Practice List for specific manufacturer guidelines and specifications.



#### **CHECK DAM**

# Cd

#### **DEFINITION**

A small temporary barrier constructed across a swale, drainage ditch, or area of concentrated flow.



#### **PURPOSE**

- Reduce velocity.
- · Filter sediment.
- · Stabilize grade.

#### INSTALLATION

- Install according to the approved plan.
- Place in small, open channels, <u>not in live</u> streams.
- Construct center at least 9" lower than outer edges.
- Extend across entire width of ditch or swale.
- Make side slopes 2:1 or flatter.
- Toe of the upstream dam should be at the same elevation as the top of the downstream dam.
- Seed and mulch area beneath the dam after its removal.
- Check dams may be used in conjunction with other BMPs for any flows exceeding 2.0 cfs.

#### Stone Check Dams



- Drainage area not to exceed 2 acres.
- Constructed of graded size 2"-10" stone.
- The center of the check dam should be at least 9" lower than the outer edges.
- The dam height should be a maximum of 2 ft from the center to the rim edge.
- Place a suitable geotextile between the graded stone and the soil base and abutments.

#### STONE CHECK DAM

#### SPACING BETWEEN CHECK DAMS

A = THE TOE OF THE UPSTREAM CHECK DAM.
B = TOP OF THE DOWNSTREAM CHECK DAM.
L = THE DISTANCE SUCH THAT POINTS A AND
B ARE OF EQUAL ELEVATION.

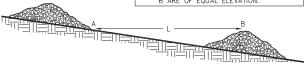


Figure 1. Stone Check Dam Spacing Requirements

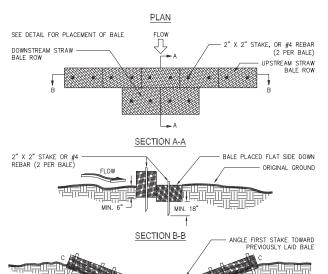
## Straw Bale Check Dams (Cd-Hb



- Drainage area not to exceed 1 acre.
- Bales should be bound with wire or nylon string.
- Bales should be placed in rows with bale ends tightly abutting the adjacent bales.
- A trench shall be dug across the channel deep enough that the wide side of the 2nd bale is level with the ground.
- Drive the standard 2x2 stakes or #4 rebar through the bales into the ground 18"-24" for anchorage. The first stake in each bale should be driven toward a previsouly laid bale in order to force bales together.







NOTES:

1. BALES SHOULD BE BOUND WITH WIRE OR NYLON STRING AND SHOULD BE PLACED IN ROWS WITH BALE ENDS TIGHTLY ABUTTING THE ADJACENT BALES.

2. REMOVE #4 REBAR AFTER STRAW BALES ARE NO LONGER IN PLACE.

3. POINT C OF SECTION B-B SHOULD ALWAYS BE HIGHER THAN POINT D.

BALES IN UPSTREAM ROW ARE BURIED AT LEAST 6 INCHES DEEP.

Figure 1. Straw Bale Check Dam Installation Requirements

## Compost Filter Sock



- Drainage area not to exceed 1 acre.
- Place one stake in the filter sock at the center of the ditch/ channel.
- · Place stakes at the bed/bank junction and at the end of the device not spaced more than 2 ft apart.
- Compost filter sock to be at least 18" in diameter
- Minimum staking depth is 18".
- Can be seeded at the time of installation.

#### COMPOST SOCKS FOR CHECK DAMS

#### TYPICAL PLAN

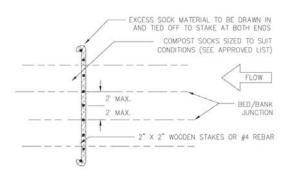


Figure 1. Compost Filter Sock Installation Requirements

#### **MAINTENANCE**

- Periodically inspect and maintain all structures.
- Remove sediment when it reaches a depth of one-half the original dam height.
- · May remain in place permanently.

#### **REFERENCES**

Disturbed Area Stabilization Ds1 (With Mulching Only)

Disturbed Area Stabilization Ds2 (With Temporary Seeding)

Disturbed Area Stabilization Ds3 (With Permanent Vegetation)

Disturbed Area Stabilization Ds4 (With Sodding)



## **CHANNEL STABILIZATION**

#### **DEFINITION**

Improving, constructing, or stabilizing an open channel or waterway.



#### **PURPOSE**

- Prevent erosion and sediment deposition.
- Provide adequate capacity for flood water, drainage, or other water management practices.

#### INSTALLATION

- Install according to the approved plan.
- Drainage area not to exceed one square mile.
- This applies only to channels conveying intermittent flow, not to channels conveying a continuous, live stream.

Category 1 (≤ 5 ft/sec) (Ch-1)



#### Vegetative Lining

- Temporary erosion control blankets or sod shall be used to aid in the establishment of the vegetated lining.
- Hydraulic Erosion Control Products are not intended to be applied in channels, swales, or other areas where concentrated flows are anticipated.



Category 2 ( $\geq$  5 ft/sec to < 10 ft/sec)



Turf Reinforcement Matting (TRM)

· Permanent geosynthetic erosion control matting that is used in channels to stabilize the soil while permanent vegetation is rooting.

#### Rock Riprap Lining

- Slopes should be 1.5:1 or less.
- Place a filter blanket, at least 6 inches thick, of sand, gravel, and/or geotextile material between the riprap and the base material.

Category 3 (≥ 10 ft/sec) Ch-3



#### Concrete Lining

- A separation geotextile should be placed under concrete linings to prevent undermining.
- · Provide adequate outlet protection for discharge point.

#### **Grade Stabilization Structure**

- Constructed of concrete, rock, masonry, steel, aluminum or treated wood.
- Provide adequate outlet for discharge.
- Do not compromise the environmental integrity of the area.
- Vegetate all disturbed areas immediately.



Figure 1. Concrete Lining





## **MAINTENANCE**

• Periodically inspect and maintain all structures.

#### **REFERENCES**

**Gr** Grade Stabilization Structure

St Storm Drain Outlet Protection

Ds1 Disturbed Area Stabilization (With Mulching Only)

Ds2 Disturbed Area Stabilization (With Temporary Seeding)

Ds3 Disturbed Area Stabilization (With Permanent Vegetation)

Ds4 Disturbed Area Stabilization (With Sodding)

(This page left blank intentionally.)

73



# CONSTRUCTION EXIT

## ODUQUED OTONE CONOTRUCTION EVI

#### **DEFINITION**

A stone-stabilized pad located at any point where traffic will be leaving a construction site to a public right-of-way, street, alley, sidewalk, or parking area.



#### **PURPOSE**

 Reduce or eliminate the transport of mud from the construction area onto public right-of-ways.

#### **INSTALLATION**

- Install according to the approved plan.
- Use 1.5"-3.5" stone.
- Minimum pad thickness of 6".
- Minimum pad width of 20 ft.
- Minimum pad length of 50 ft.
- When the construction is less than 50 ft from the paved access, the length shall be from the edge of the existing pavement to the permitted building being constructed.
- When washing is required, conduct on an area stabilized with crushed stone and route runoff to an approved sediment trap or sediment basin.
- Place the geotextile liner the full length and width of the entrance.

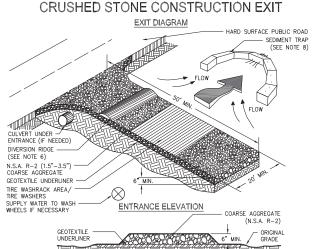


Figure 1. Crushed Stone Construction Exit Installation Requirements



Figure 2. Geotextile Underliner

#### **MAINTENANCE**

- Periodically dress with 1.5"-3.5" stone.
- Maintain in a condition that will prevent tracking or flow of mud onto public rights-of way.
- Immediately remove mud and debris tracked or spilled onto roadways.



# CONSTRUCTION ROAD STABILIZATION

#### **DEFINITION**

A travel way constructed as part of a construction plan including access roads, subdivision roads, parking areas, and other on-site vehicle transportation routes.



#### **PURPOSE**

- Provide a fixed route of travel for construction traffic.
- Reduce erosion and subsequent regrading of permanent roadbeds between time of initial grading and final stabilization.

#### INSTALLATION

- Install according to the approved plan.
- Temporary roads shall follow the contours of the natural terrain to minimize disturbance of drainage patterns.
- If a temporary road must cross a stream, the crossing must be designed, installed and maintained according to specification Sr -Temporary Stream Crossing.
- Grades for temporary roads should not exceed 10% except for short lengths but maximum grades of 20% or more may be used for special uses.



- Temporary roadbeds shall be at least 14 ft wide for one-way traffic, 20 ft wide for two-way traffic.
   The width for two-way traffic shall be increased approximately 4 ft for trailer traffic.
- Provide a minimum shoulder width of 2 ft on each side.
- All cut and fills shall be 2:1 or flatter. Side slopes shall be no steeper than 3:1 if mowing
- Drainage channels shall be designed to be on stable grades or protected with structures or linings for stability.
- Apply geotextile to the roadbed for additional stability according to the design manual specifications.
- Apply a 6" layer of coarse aggregate immediately after grading. For "heavy-duty" traffic situations, place stone at a depth of 8"-10".
- Stabilize all roadside ditches, cuts, fills, and other disturbed areas adjacent to parking areas and roads with appropriate temporary or permanent vegetation

#### **MAINTENANCE**

- Periodically top dress roads and parking areas with gravel to maintain the gravel depth at 6".
- Check vegetated areas periodically to ensure a good stand of vegetation is maintained.
- Remove any silt or other debris causing clogging of roadside.

#### REFERENCES

Ds2

Disturbed Area Stabilization (With Temporary Seeding)

Ds3

Disturbed Area Stabilization (With Permanent Vegetation)

Sr

Temporary Stream Crossing



# STREAM DIVERSION CHANNEL

# DEFINITION

A temporary channel constructed to convey flow around a construction site while a permanent structure is being constructed in the stream channel.



#### **PURPOSE**

 Protect the streambed from erosion and allow work "in the dry".

## **INSTALLATION**

- Install according to the approved plan.
- Drainage area shall not exceed one square mile (640 acres).
- The bottom width of the stream diversion shall be a minimum of six feet or equal to the bottom width of the existing streambed, whichever is greater.
- Side slopes of the stream diversion channel shall be no steeper than 2:1.
- Depth and grade of the channel shall be sufficient to ensure continuous flow of water in the diversion.
- The channel shall be lined to prevent erosion of the channel and sedimentation in the stream.
- The lining is selected based upon the expected velocity of bankfull flow. Please refer to Table 1.



| Table 1. Stream Diversion Channel Linings     |        |                                 |  |  |
|---|--------|---------------------------------|--|--|
| Lining Materials                              | Symbol | Acceptable<br>Velocity<br>Range |  |  |
| Geotextile, poly-<br>ethylene film, or<br>sod | (Dc-A) | 0-2.5 fps                       |  |  |
| Geotextile alone                              | Dc-B   | 2.5-9.0 fps                     |  |  |
| Class I RipRap &<br>Geotextile                | (Dc-C) | 9.0-13.0 fps                    |  |  |

#### STREAM DIVERSION CHANNEL

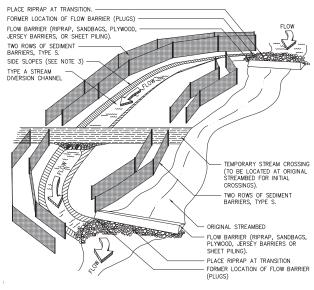


Figure 1. Stream Diversion Channel (Perspective View)





- The channel shall be excavated, constructing plugs at both ends.
- Sediment barriers or berms shall be placed along the sides of the channel to prevent unfiltered runoff from entering the stream.
- The channel surface shall be smooth (to prevent tearing of the liner) and lined with the material specified in the plans.
- The plugs are removed when the liner installation is complete, removing the downstream plug first.
- As soon as construction in the streambed is complete, the diversion shall be replugged and backfilled.
- Upon removal of the lining, the stream shall immediately be restored and properly stabilized.
- A Stream Buffer Variance from the GA EPD may be required and all other appropriate agencies, including the U.S. Army Corps of Engineers, must be contacted to ensure compliance with other laws.

#### **MAINTENANCE**

- Inspect the stream diversion channel at the end of each day to make sure that the construction materials are positioned securely.
- Ensure that the work area stays dry and that no construction materials float downstream.
- · All repairs shall be made immediately.

#### REFERENCES

Ss

Slope Stabilization

(This page left blank intentionally.)



#### **DIVERSION**

# Di

#### **DEFINITION**

A ridge of compacted soil, constructed above, across, or below a slope.



#### **PURPOSE**

- · Reduce slope lengths.
- Intercept and divert storm runoff to a stable outlet at a non-erosive velocity.

#### **INSTALLATION**

- Install according to the approved plan.
- Remove trees, brush, stumps and other objectionable material.
- · Compact all fills.
- Channel cross-section should be trapezoidal or parabolic in shape.
- Side slopes should be 2:1 or flatter.
- Excavate narrow, deep channels on steep slopes and broad, shallow channels on gentle slopes.
- Adequate outlet must be present.
- Stabilize channel and outlet with vegetation (mulch required for all seeded or sprigged channels), riprap, or concrete.
- Dispose of and/or stabilize unneeded excavated material.

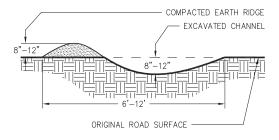


Figure 1. Typical Diversion Across Road

#### **MAINTENANCE**

 Inspect frequently and after each rainfall and make necessary repairs.

#### **REFERENCES**

- Ds1 Disturbed Area Stabilization (With Mulching Only)
- Ds2 Disturbed Area Stabilization (With Temporary Seeding)
- Disturbed Area Stabilization (With Permanent Vegetation)
- Ds4 Disturbed Area Stabilization (With Sodding)
  - **Ch** Channel Stabilization



# TEMPORARY DOWNDRAIN STRUCTURE

#### **DEFINITION**

A temporary structure used to convey storm water down the face of cut or fill slopes.



#### **PURPOSE**

- Transport storm runoff from one elevation to another.
- Reduce slope erosion.

#### **INSTALLATION**

- Install according to the approved plan.
- Install heavy-duty, flexible materials such as non-perforated, corrugated plastic pipe, or specifically designed flexible tubing.
- Place on undisturbed soil or well-compacted fill.
- Slightly slope the section of pipe under the dike toward its outlet.
- Install Tee, "L" or flared end section inlet at the top of the slope.
- Slope the entrance 1/2" per foot toward outlet.
- Compact a dike ridge no less than 1 ft above the top of the pipe.
- Use reinforced, hold-down grommets or stakes to anchor the pipe at intervals not to exceed 10 ft.



Table 1. Pipe Diameter for Temporary Downdrain

| Maximum Drainage<br>Area per Pipe<br>(acres) | Pipe Diameter<br>(inches) |  |
|--|---------------------------|--|
| 0.3  | 10                        |  |
| 0.5  | 12                        |  |
| 1.0  | 18                        |  |

- Ensure that fill over the drain at the top of the slope meets the minimum dimensions.
- · Ensure connections are watertight.
- Extend pipe beyond the toe of the slope.
- For steep slopes, drains should be placed diagonally across the slope.
- · Curve the outlet uphill.
- Stabilize outlet with rock riprap. A Tee outlet, flared end section, or other suitable device may be used for additional protection.
- Direct all flows into a sediment trap if drains convey sediment-laden runoff.
- Stabilize all disturbed areas immediately.

#### **MAINTENANCE**

- Inspect drain and diversion after every rainfall and promptly make necessary repairs.
- Remove once the protected area has been stabilized and the permanent water disposal system is fully functional.

#### **REFERENCES**

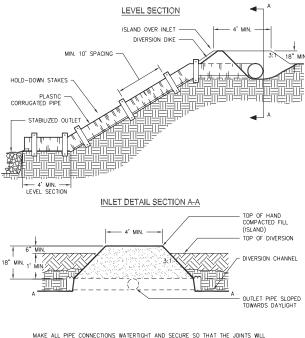


Storm Drain Outlet Protection





#### DOWNDRAIN PIPE AND INLET DETAIL



MAKE ALL PIPE CONNECTIONS WATERTIGHT AND SECURE SO THAT THE JOINTS WILL NOT SEPARATE IN USE.

Figure 1. Temporary Downdrain and Inlet Detail



Figure 2. Diagonally Placed Downdrain

(This page left blank intentionally.)



## PERMANENT DOWNDRAIN STRUCTURE

#### **DEFINITION**

A permanent structure to safely convey surface runoff from the top of a slope to the bottom of the slope.



#### **PURPOSE**

 Convey storm runoff safely down cut or fill slopes to minimize erosion.

#### **INSTALLATION**

- Install according to the approved plan.
- Slopes must have sufficient grade to prevent sediment deposition.
- Stabilize outlet according to plan.
- Vegetate all disturbed areas immediately.

#### Types of Structures

- Paved flume parabolic, rectangular, or trapezoidal cross section.
- Pipe steel, plastic, etc.
- Sectional a prefabricated sectional conduit of half-round or third-round pipe.



#### **MAINTENANCE**

 Inspect periodically and maintain structure after each rainfall.

#### **REFERENCES**

- Ds1 Disturbed Area Stabilization (With Mulching Only)
- Ds2 Disturbed Area Stabilization (With Temporary Seeding)
- Ds3 Disturbed Area Stabilization (With Permanent Vegetation)
- Ds4 Disturbed Area Stabilization (With Sodding)
- St Storm Drain Outlet Protection



#### **FILTER RING**



#### **DEFINITION**

A temporary stone barrier constructed at storm drain inlets and pond outlets.



#### **PURPOSE**

- · Reduce flow velocity.
- Prevent the failure of other sediment control devices.
- Prevent sediment from leaving the site or entering drainage systems.

#### **INSTALLATION**

- Install according to the approved plan.
- Use in conjunction with other sediment control measures, except where other practices defined in this Manual are not appropriate.
- Surround all sides of the structure receiving runoff from disturbed areas.
- Place the ring a minimum of 4 ft from the structure.
- If the ring is utilized above a retrofit structure, place a minimum of 8-10 ft from the retrofit.
- When utilized at inlets with diameters less than 12", the filter ring shall be constructed of stone no smaller than 3"-5" (15-30 lbs).

- When utilized at pipes with diameters greater than 12", the filter ring shall be constructed of stone no smaller than 10"-15" (50-100 lbs).
- Construct the ring at a height no less than 2 ft above grade.
- Mechanically or hand place the stone uniformly around the structure.

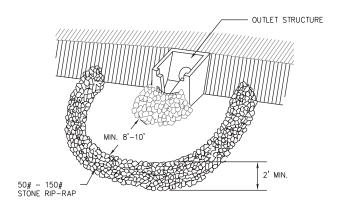


Figure 1. Filter Ring Placement

#### **MAINTENANCE**

- · Keep clear of trash and debris.
- Continuously monitor and maintain the structure.
- Remove sediment when it reaches one-half full.
- Remove structure when the project has reached final stabilization.

#### REFERENCES

Rt

Retrofit

Sd3

Temporary Sediment Basin

St

Storm Drain Outlet Protection



#### **GABION**

# Ga

#### **DEFINITION**

Large, multi-celled, welded wire or rectangular wire mesh boxes, used in channel revetments, retaining walls, abutments, check dams, etc.



#### **PURPOSE**

- · Construction of erosion control structures.
- · Stabilize steep or highly erosive slopes.

#### **INSTALLATION**

- Install according to the approved plan.
- Foundations must be smooth and level.
- Use only galvanized or PVC coated wire. For highly corrosive conditions, the PVC coating must be used over the galvanizing.
- Set individual baskets into place, wire them together in courses, and fill with rock to form flexible monolithic building blocks.
- Rock should be durable and adequately sized (typically 4"-8") to be retained in the baskets.
- Hand-pack the basket in order to completely fill.
- "Key" structure securely into foundations and abutment surfaces.
- Geotextiles should be used behind all gabion structures.

#### **MAINTENANCE**

- Periodically inspect for signs of undercutting or excessive erosion at transition areas.
- · Make any necessary repairs immediately.



## GRADE STABILIZATION STRUCTURE

#### **DEFINITION**

A structure to stabilize the grade in natural or artificial channels.



#### **PURPOSE**

- Stabilize the grade in natural or artificial channels.
- Prevent the formation or advancement of gullies.
- Reduce erosion and sediment pollution.

#### **INSTALLATION**

- Install according to the approved plan.
- Construct with concrete, rock, masonry, steel, aluminum, or treated wood or by soil bioengineering methods.
- Dewater excavations prior to filling.
- Construct embankment with a minimum top width of 10 ft and side slopes of 3:1 or flatter.
- · Construct materials in 6"-8" horizontal lifts
- Place structure on compacted earth-fill. Compact fill to approximately 95% of standard density.
- Construct keyway 8 or more ft wide and 2 ft deep along centerline of the structure and embankment.
- Provide adequate outlet for discharge.



- Place geotextile, such as revetment mats and riprap, under stabilization structure.
- Apply protective cover immediately after completion of the structure.
- Vegetate all disturbed areas immediately.
- All appropriate agencies, including the GAEPD & U.S. Army Corps of Engineers, must be contacted to ensure compliance with other Laws.

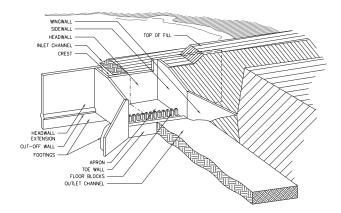


Figure 1. Straight Drop Spillway Structure

#### **MAINTENANCE**

· Periodically inspect and maintain all structures.

#### **REFERENCES**

St Storm Drain Outlet Protection

Ds1 Disturbed Area Stabilization (With Mulching Only)

Ds2 Disturbed Area Stabilization (With Temporary Seeding)

Disturbed Area Stabilization (With Permanent Vegetation)

Ds4 Disturbed Area Stabilization (With Sodding)



## LEVEL SPREADER

#### **DEFINITION**

A storm flow outlet device constructed at zero grade across the slope whereby concentrated runoff may be discharged at non-erosive velocities onto undisturbed areas stabilized by existing vegetation.



#### **PURPOSE**

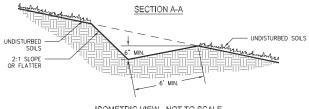
- Dissipate storm flow energy at the outlet.
- · Convert storm runoff into sheet flow.
- Discharge storm runoff onto areas stabilized by existing vegetation.

#### **INSTALLATION**

- Install according to the approved plan.
- Grade the channel no greater than 1% for the last 15 ft of the dike or diversion.
- Construct on undisturbed soil that is stabilized with vegetation.
- Minimum width of 6 ft.
- The depth of the level spreader from the lip shall be a minimum of 6".
- The depth shall be uniform across the entire length.



- Construct level lip at 0% grade.
- Discharge converted sheet flow onto undisturbed stabilized areas.
- · Provide a smooth outlet.
- Prevent water from concentrating below point of discharge.
- · Vegetate all disturbed areas immediately.



ISOMETRIC VIEW - NOT TO SCALE

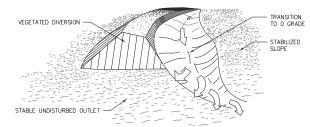


Figure 1. Level Spreader Installation Requirements

#### **MAINTENANCE**

· Periodically inspect and maintain all structures.

#### **REFERENCES**

Ds1 Disturbed Area Stabilization (With Mulching Only)

Ds2 Disturbed Area Stabilization (With Temporary Seeding)

Ds3 Disturbed Area Stabilization (With Permanent Vegetation)

Ds4 Disturbed Area Stabilization (With Sodding)

96



# ROCK FILTER DAM

# Rd

#### **DEFINITION**

A temporary stone filter dam installed across drainageways or in conjunction with a temporary sediment trap.



#### **PURPOSE**

- Serve as a sediment filtering device.
- Reduce velocity of stormwater flow through a channel.
- Not intended to substantially impound water.

#### INSTALLATION

- Install according to the approved plan.
- The drainage area shall not exceed 50 acres.
- Must be used in conjunction with other appropriate sediment control measures.
- The dam should be located as close to the source of sediment as possible.
- The dam should not be higher than the channel banks or exceed the elevation of the upstream property line.
- The center of the dam should be at least 9" lower than the outer edges of the dam at the channel banks.

- Side slopes should be 2:1 or flatter.
- The width across the top should be 6 ft. or greater.
- Refer to plan for stone size.
- Geotextiles should be used as a separator between the graded stone, soil base, and abutments.
- Extend completely across the channel and securely tie into both channel banks.
- All other appropriate agencies, including the GAEPD & U.S. Army Corps of Engineers, must be contacted to ensure compliance with other Laws.



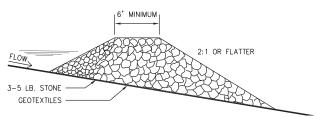


Figure 1. Rock Filter Dam Installation Requirements

#### **MAINTENANCE**

- Periodically inspect and maintain all structures.
- Remove sediment when it reaches a depth of one-half of the original height of the dam.
- Remove once disturbed areas have been stabilized.



# RETAINING WALL

# Re

#### **DEFINITION**

A constructed wall of one or more of the following: concrete masonry, reinforced concrete cribbing, treated timbers, steel pilings, gabions, stone drywall, rock riprap, etc.



#### **PURPOSE**

 Assist in stabilizing cut or fill slopes where stable slopes are not obtainable without the use of a wall.

#### **INSTALLATION**

- Retaining walls require a specific design that is within the capabilities of the design professional.
- Many factors must be taken into account during the design process.
- Close supervision is required to ensure proper installation.
- Depending on the Local Issuing Authority's ordinance, a design professional certificate may be required prior to construction.

(This page left blank intentionally.)

101



#### RETROFIT

# Rt

#### **DEFINITION**

A device or structure placed in front of a permanent stormwater detention pond outlet or roadway drainage structure to serve as a temporary sediment filter.



#### **PURPOSE**

- Allows a permanent stormwater detention basin structure to function as a temporary sediment retention basins.
- Allows a roadway drainage structure to be used for temporary sediment storage.

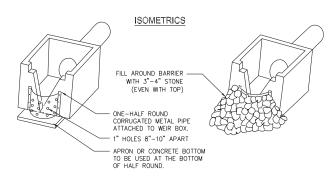
#### INSTALLATION

- Install according to the approved plan.
- · Prohibited in basins on live streams.
- The height of the retrofit should be approximately one-half the height of structure.

Perforated Half-Round Pipe with Stone Filter

- · Drainage area shall not exceed 30 acres.
- Never use on exposed pipe end or winged headwall.
- Diameter of half-round pipe should be 1.5x the diameter of the principal pipe outlet or wider than the greatest width of the concrete weir.

 Shall be affixed by means to the concrete outlet structure.



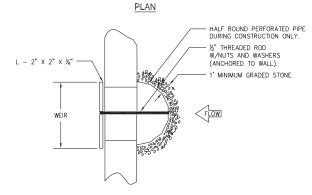


Figure 1. Perforated Half-Round Pipe Retrofit with Stone Filter.



Figure 2. Affixed to Concrete Structure





Figure 3. Slotted Board Dam

#### Slotted Board Dam with Stone (Rt-B)



- For use in detention ponds with drainage areas up to 100 acres and on roadway drainage structures with a drainage area of 30 acres or less.
- Can be used with open end pipe outlets, winged headwalls, or concrete weir outlets.
- Install with minimum 4x4" posts.
- Install boards with a 0.5"-1.0" space between them.
- Install a minimum of 3"-4" stone or approved filter fabric around the upstream side of the board dam.

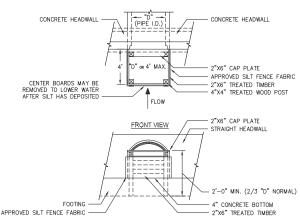


Figure 3. Slotted Board Dam Installation Requirements 104

# Rt

#### Silt Control Gate



- · Use only on roadway drainage structures with the following structures: winged headwalls, tapered headwalls, straight headwalls, open end pipes, flared end sections.
- Drainage area shall not exceed 50 acres and the disturbed area of the basin shall not exceed 5 acres.
- Use 4"x4" treated posts & 2"x6" treated face boards with no spacing between the boards.
- Fasten an approved silt fence fabric to the front of the structure with staples or nails.

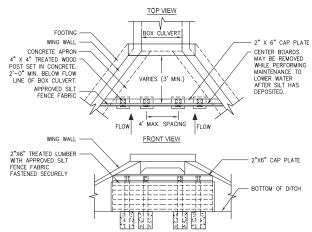


Figure 3. Silt Control Gate Installation Requirements

#### **MAINTENANCE**

- Clean-out when <u>one-third</u> sediment storage capacity is lost. Indicate this elevation with a mark on the outlet structure or a post inserted in the pond.
- Remove all trash and debris.
- Remove retrofit and accumulated sediment when the project is completed.
- Stabilize all disturbed areas immediately with permanent vegetation.



### SEDIMENT BARRIER

# (Sd1)

#### **DEFINITION**

A temporary structure made up of porous material typically supported by steel or wood posts. Types include silt fence, brush piles, mulch berms, compost filter socks or other filtering material.



#### **PURPOSE**

- Minimize and prevent sediment carried by sheet flow from leaving the site.
- Retain the sediment on the disturbed area.
- Filter sediment from runoff.

#### **INSTALLATION**

- Install according to the approved plan.
- Do not install across streams, ditches, waterways, or other concentrated flow areas.
- The type of sediment barrier depends on whether the area is sensitive or non-sensitive.
- For silt fence, Type C will be classified as sensitive and Type A & B will be classified as non-sensitive.
- Install along the contour.
- Along all state waters and other sensitive areas, 2 rows of Type S shall be used. The 2 rows should be placed a minimum of 36" apart.

- Overlap barriers 18" when using multiple types of sediment barriers in a single run on a site.
- When storing runoff behind the sediment barrier, the maximum continuous slope length behind the sediment barrier shall not exceed those found in Table 1.
- Provide a riprap spalsh pad or other protection device at any point where flow may overtop the sediment barrier.

#### **Installation Methods**

#### Static Slicing Method

- Using a machine, pull a narrow blade through the ground to create a 12" deep slit, and simultaneously insert the silt fence fabric into the slit behind the blade.
- Roll a tractor wheel along both sides of the slit in the ground 2-4 times to achieve compaction
- Drive posts 18" into ground and attach fabric.



Figure 1. Static Slicing Machine

#### Trenching Method

- Dig a 2"-6" wide trench with a 6" excavation.
- Drive posts 18" into ground and attach fabric.
- The best trenching method typically requires triple the time and effort to achieve results comparable to the static slicing method.





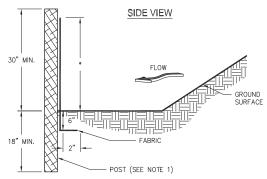
#### Sensitive Areas



Sediment barriers being used as Type S shall have a support spacing of no greater than 4 ft on center, with each being driven into the ground a minimum of 18".

#### Type C Silt Fence

- 36" wide with wire reinforcement or equivalent backing
- To be used where runoff velocities are particularly high or where slopes exceed a vertical height of 10 ft.



#### FRONT VIEW

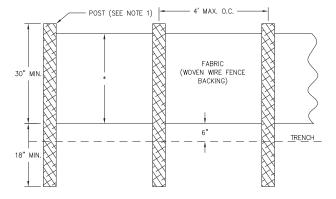


Figure 1. Type "C" Silt Fence

# Sd1-NS

#### Non-Sensitive Areas

Sediment barriers being used as Type NS shall have a support spacing of no greater than 6 ft on center, with each being driven into the ground a minimum of 18".

#### Type A Silt Fence

- · 36" wide fabric
- To be used where the life of the project is greater than or equal to 6 months.

#### Type B Silt Fence

- · 22" wide fabric
- Limit to use on minor projects, such as residential home sites or small commercial developments where permanent stabilization will be achieved in less than 6 months.
- · Same flow rate as Type A.

#### BRUSH BARRIER SECTION

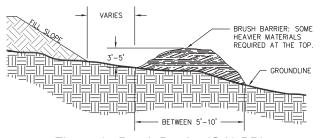
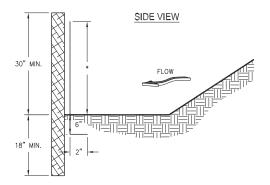


Figure 1. Brush Barrier (Sd1-BB)

#### Brush Barrier (only during timber clearing)

- Intermingle brush so as not to form a solid dam.
- Should be wind-rowed on the contour as nearly as possible.
- Minimum base width is 5 ft and should be no wider than 10 ft.
- The height should be between 3-5 ft.





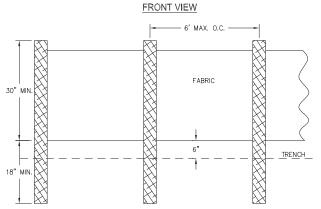
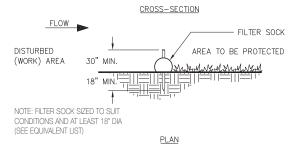


Figure 2. Type "A" & "B" Silt Fence



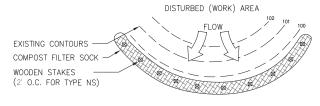


Figure 3. Compost Filter Sock - Type "B" 110

AREA TO BE PROTECTED



Table 1. Criteria for Sediment Barrier Placement

| Land Slope (%) | Maximum Slope<br>Length Behind Fence<br>(ft) |  |
|----------------|--|--|
| <2             | 100  |  |
| 2-5            | 75   |  |
| 5-10           | 50   |  |
| 10-20          | 25   |  |
| >20            | 15   |  |

#### **MAINTENANCE**

- Remove the sediment once it has accumulated to <u>one-half</u> the original height of the barrier.
- Replace barrier whenever it has deteriorated to such an extent that the effectiveness of the product is reduced (~ 6 months) or the height of the product is not maintaining 80% of its properly installed height.
- Remove and dispose of all accumulated sediment at the barrier before it is removed.
- Leave in place until all disturbed areas are permanently stabilized.

Table 2. Post Size

| Туре | Min.<br>Length | Type of<br>Post           | Size of Post                              |
|------|----------------|---------------------------|---|
| NS   | 4'             | Oak<br>Steel<br>Soft Wood | 1.5"x1.5"<br>1.15lb/ft min<br>3" or 2"x4" |
| S    | 4'             | Oak<br>Steel              | 2"x2"<br>1.15lb/ft. min                   |

Figure 1. Thomas Carpenter, CPESC, Carpenter Erosion Control.



#### INLET SEDIMENT TRAP

#### **DEFINITION**

A temporary protective device formed at or around an inlet to a storm drain to trap sediment.



#### **PURPOSE**

Prevent sediment from entering a storm drainage system prior to permanent stabilization of the disturbed area draining to the inlet.

#### INSTALLATION

- Install according to the approved plan.
- Do not install on paved surfaces where safety is a concern.
- Sediment traps must be self-draining unless otherwise protected.
- Install at or around all storm drain drop inlets that receive runoff from disturbed areas.
- Construct on natural ground surface, excavated surface, or on machine compacted fill.

#### **Excavated Sediment Traps**

- · An excavation created around the inlet to provide additional sediment storage.
- · Provide a minimum depth of 1.5 ft for sediment storage.
- The side slopes shall not be steeper than 2:1.
- The drainage area entering the trap shall be no greater than 1 acre.



Filter Fabric with Supporting Frame



- Applicable where the inlet drains a relatively flat area (<5% slope).
- Use Type S steel posts.
- Space stakes evenly around perimeter at a maximum of 3 ft apart.
- Drive stakes into the ground ~18" deep.
- The fabric shall be 36" tall and entrenched at least 12" and backfill with crushed stone or compacted soil.
- Securely fasten the fabric and wire to the posts.

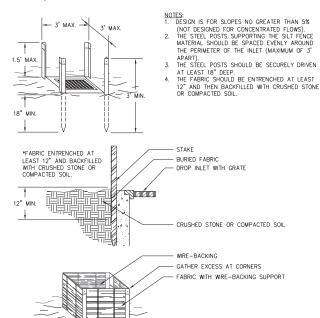


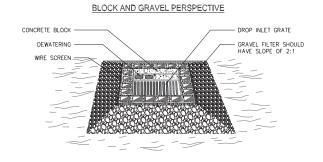
Figure 1. Filter Fabric with Supporting Frame Installation Requirements (Sd2-F)

Block and Gravel Drop Inlet Protection Sd2-Bg

· Applicable where heavy flows are expected and a overflow capacity is necessary to prevent excessive ponding.



- Excavate foundation at least 2" below the crest of the storm drain.
- On each side of the structure, place one block in the bottom row on its side to allow pool drainage.
- Place the bottom row of blocks against the edge of the storm drain.
- Add support by placing 2"x4" wood studs through block openings.
- Fit hardware cloth or wire mesh with 1/2" openings over all block openings to hold gravel in place.
- Place clean gravel 2" below the top of the block on a 2:1 or flatter slope and smooth it to an even grade.
- GADOT #57 stone is recommended.



# BLOCK AND GRAVEL SECTION

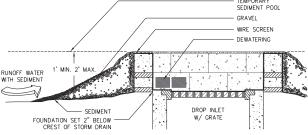


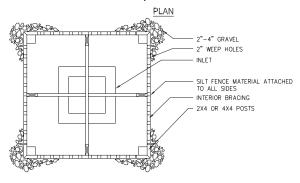
Figure 2. Block and Gravel Drop Inlet Protection Installation Requirements (Sd2-Bg)



 Applicable for inlets receiving a higher volume or velocity.

Sd<sub>2</sub>

- Construct 2"x4" boards spaced a maximum of 1" apart OR of plywood with weep holes 2" in diameter.
- Place weep holes ~6" on center vertically or horizontally.
- Place gravel outside of the box and around the inlet at a depth of 2-4".
- Wrap entire box in Type C filter fabric and entrench at a depth of 12".



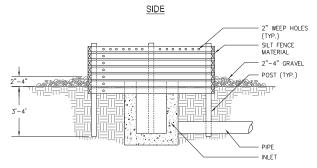


Figure 3. Baffle Box Installation Requirements (Sd2-B)

Gravel Drop Inlet Protection



- Applicable where heavy concentrated flows are expected.
- 3:1 or flatter slope toward the inlet.



Sd<sub>2</sub>

- Leave a minimum 1 ft wide level stone area between the structure and the inlet to prevent gravel from entering the inlet.
- Place stone 3" in diameter or larger on the slope toward the inlet.
- Place 1/2" to 3/4" gravel on the slope away from the inlet at a minimum thickness of 1 foot.

Sd2-S

#### Sod Inlet Protection

- · Applicable only at the time of permanent seeding in order to protect the inlet from sediment and mulch material.
- Place the sod to form a turf mat covering the soil for a distance of 4 ft from each side of the inlet.
- Stagger sod strips so that adjacent ends are not aligned.

#### SOD STRIPS PROTECT INLET AREA FROM EROSION (SOURCE: VA SWCC)

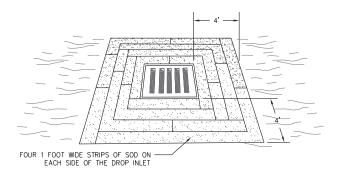


Figure 4. Sod Inlet Protection Installation Requirements (Sd2-S)

#### Curb Inlet Protection (Sd2-P



- · Applicable once pavement has been installed.
- · The method of inlet protection shall be removed if a safety hazard is created.

- · For the "pigs-in-a-blanket" method, wrap 8" concrete blocks in filter fabric and span across catch basin inlet.
- Face openings in blocks outward.
- · Leave a gap of ~4" between the inlet filter and the inlet to allow for overflow and prevent hazardous ponding in the roadway.
- Another method uses gravel bags constructed by wrapping GADOT #57 stone with filter fabric, wire, plastic mesh, or equivalent material.

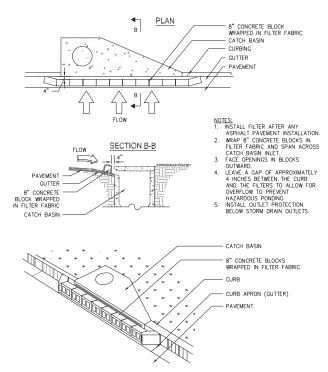


Figure 5. Curb Inlet Protection Installation Requirements (Sd2-P)





#### **MAINTENANCE**

- Inspect, clear, and/or repair trap at the end of each working day.
- Do not remove inlet protection and wash sediment into the inlet.
- Remove sediment when accumulation has reached <u>one-half</u> the height of the trap.
- Remove sediment from curb inlet protection immediately.
- Remove all materials and any sediment once the contributing drainage area has been permanently stabilized.
- Appropriately stabilize all disturbed areas around the inlet.

#### **REFERENCES**



Disturbed Area Stabilization (With Sodding)



Sediment Barrier

(This page left blank intentionally.)



## TEMPORARY SEDIMENT BASIN

#### **DEFINITION**

A basin created by the construction of a barrier or dam across a concentrated flow area, or by excavating a basin, or by a combination of both.



#### **PURPOSE**

- Detain runoff waters and trap sediment from erodible areas.
- Protect properties and drainage ways below the installation from damage by excessive sedimentation and debris.

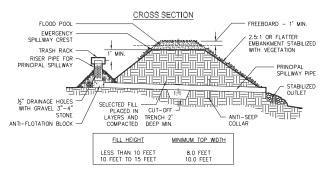
#### **INSTALLATION**

- Construct all basins according to the approved plan unless modified by the design professional.
- Remove all trees, vegetation, roots, and other objectionable material.

#### Location

- Never place basin in a live stream.
- Storm drains should discharge into the basin.
- Install on sites where (1) failure will not result in loss of life or interruption of use or service of public utilities and (2) the drainage area does not exceed 150 acres.





#### PLAN VIEW

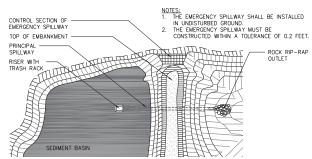


Figure 1. Components of a Typical Temporary Sediment Basin

#### Shape

- Length to width ratio shall be greater than 2:1
- The basin should be wedge shaped with the inlet at the narrow end.
- Install baffles and diversions when necessary.

#### Principal Spillway

- Join vertical pipe or box type riser to a pipe that extends through the embankment and exits beyond the downstream toe of the fill.
- The crest elevation of the riser should be 1 ft below the elevation of the control section of the emergency spillway.
- The riser and all pipe connections shall be completely watertight.
- Install pipe with a minimum diameter of 8".

## Sd3

Sd3

- If using the conventional method for dewatering a sediment basin, Perforate lower half of riser with 1/2" holes spaced approximately 3", and cover with 2 ft of 3"-4" stone.
- If constructing the basin with a skimmer outlet, please refer to the specification Sk -Floating Surface Skimmer.
- Install a trash rack and anti-vortex device securely on top of the riser.
- Attach riser to the base with a watertight connection. Embed riser 9" into an 18" thick concrete base.
- Provide an adequte outlet that allows discharge in an erosion free manner.
- Place the fill material around the the pipe spillway in 4" layers and compact to at least the same density as the adjacent embankment.
- A minimum depth of 2 ft of hand compacted backfil shall be placed over the pipe spillway before crossing it with construction equipment.

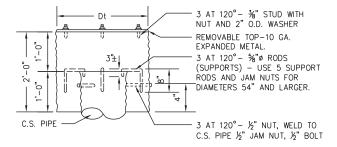


Figure 2. Typical Sediment Basin Trash Rack

#### **Emergency Spillway**

- · Construct on undisturbed ground (not fill).
- Excavate a trapezoidal channel with minimum bottom width of 8 ft.

#### CONCRETE RISER BASE DETAIL

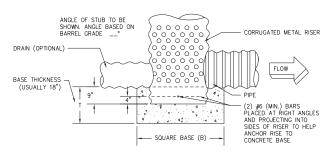
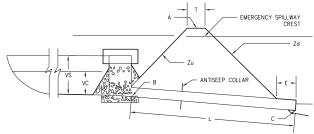


Figure 3. Concrete Riser Base Detail

- Construct a channel with a straight control section of at least 20 ft in length and a straight outlet section that is at least 25 ft in length.
- Stabilize with vegetation, asphalt, riprap or concrete.

#### Entrance of Runoff into Basin

- Install dikes, swales, or other water control devices to direct runoff into the basin.
- Locate points of entry as far away from the riser as possible.



- A = TOP OF DAM ELEVATION
- B = LOWEST ELEVATION OF PIPE AT RISER
- C = LOWEST ELEVATION OF PIPE AT OUTLET
- E = EXTENDED LENGTH OF PIPE BEYOND TOE OF DAM
- L = TOTAL LENGTH OF PIPE, FT.
- L = [A (B + C) /2][ZU + ZD] + T + E
- T = TOP WIDTH OF DAM, FT.
- Zu = UPSTREAM SIDE SLOPE
- Zd = DOWNSTREAM SIDE SLOPE

Figure 4. Principle Spillway

Sd3

 Stabilize the embankment and all other disturbed areas in accordance with the appropriate permanent vegetative measure, Ds3, immediately following construction.



Figure 5. Clean-out marker

#### **Cut-off Trench**

- Excavate a cut-off trench with a minimum depth of 2 ft along the center-line of the earthfill embankment.
- Extend both abutments up to the riser crest with a minimum bottom width of 4 ft in order to permit operation of compaction equipment.
- Side slopes shall be no steeper than 1:1

#### Embankment

- Place fill material in 6"-8" thick continous layers over entire length of fill.
- Construct the embankment to an elevation 5% higher than the design height to allow for settlement.
- Fill material shall be free of rocks, woody vegetation, oversized stones, rocks, etc.

Table 1. Dam Width Requirements

| Fill Height (ft) | Minimum Top Width (ft) |
|------------------|------------------------|
| <10              | 8                      |
| 10-15            | 10                     |

#### **MAINTENANCE**

- Repair all damages caused by soil erosion or construction equipment at or before the end of each working day.
- Remove sediment from the basin when <u>one-third</u> of the storage volume has been lost to accumulation.
- Do not allow sediment to enter adjacent streams or drainage ways during the sediment removal process.
- Do not deposit sediment downstream from the embankment, adjacent to a stream or floodplain.
- Dispose of all temporary structures when they have served their intended purpose and the contributing drainage basin has been properly stabilized.

#### **REFERENCES**

- Ds1 Disturbed Area Stabilization (With Mulching Only)
- Ds2 Disturbed Area Stabilization (With Temporary Seeding)
- Disturbed Area Stabilization (With Permanent Vegetation)
- Ds4 Disturbed Area Stabilization (With Sodding)
- (Ch) Channel Stabilization
- Sk Floating Surface Skimmer
  - Storm Drain Outlet Protection



#### TEMPORARY SEDIMENT TRAP

## Sd4

#### **DEFINITION**

A small temporary pond that drains a disturbed area so that sediment can settle out.



#### **PURPOSE**

- Collect and store sediment from uphill sites cleared and/or graded during construction.
- For use on small tributary areas with no unusual drainage features.

#### **INSTALLATION**

- Install according to the approved plan.
- Sediment traps are effective against coarse sediment, but not against silt or clay particles.
- The maximum drainage area is 5 acres depending on the type of installation.
- The maximum depth of a trap is 4 ft as measured from the bottom of the trap to the invert of the emergency spillway.
- Ensure the length to width ratio is great than 2:1.
- The height of the embankment shall not exceed 5.5 ft from the downstream toe to the top of the berm. The top width shall be at least 3 ft.
- Slopes shall not exceed 2:1.

• Construct side slopes 3:1 or flatter to allow people and equipment to enter the trap.

#### Methods

#### **Overflow Outlet**



- Limited to small drainage areas less than 1 acre with gentle slopes(1-2%).
- The maximum life span is 6 months.
- Silt fence, straw bale barriers or grass filter strips are used to "polish" the overflow water as it leaves the sediment trap.

#### **Combination Outlet**



- A combination of straw bales and silt fence are used to dewater the trap.
- Properly install and stake the straw bales and ensure the silt fence has a wire backing so that the materials can resist 1 ft or more of ponded water.
- The maximum drainage area is 1 acre.
- The life span is less than 1 year.
- Requires frequent maintenance and adjustments.

#### **Rock Outlet**



- This type relies on filtering through layers of aggregate, rock or riprap material to dewater the sediment trap.
- This is the sturdiest design of the three and requires less maintenance.
- The maximum drainage area is 5 acres.
- The life span is typically 1 year.





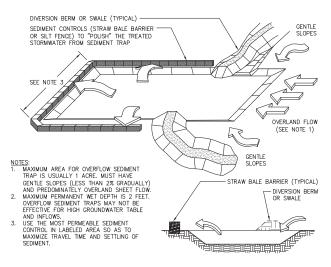


Figure 1. Overflow Outlet

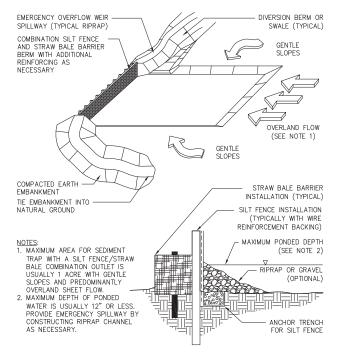


Figure 2. Combination Outlet

#### **Emergency Spillway**

- Stabilize with rock, geotextile, vegetation, or another suitable material that is resistent to erosion.
- Must be able to convey the 10-year storm event.

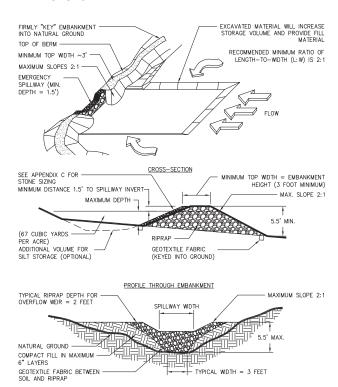


Figure 3. Rock Outlet

#### **MAINTENANCE**

- Repair all damages caused by soil erosion or construction equipment at or before the end of each working day.
- The cleanout volume for a temporary sediment trap is <u>one-third</u> of the total storage volume.



#### FLOATING SURFACE SKIMMER

#### **DEFINITION**

A buoyant device that releases/drains water from the surface of sediment ponds, traps, or basins at a controlled rate of flow.



#### **PURPOSE**

- Discharge clearer water from the surface of a sediment pond, trap, or basin at relatively uniform rate.
- Reduce the retention time associated with meeting a desired water quality standard for discharge from a sediment pond, trap or basin.

#### **INSTALLATION**

- Install according to the approved plan.
- It can replace the riser pipe as the principal spillway, but does not replace the emergency spillway.
- A portion of the skimmer must be visible above the water surface at all times.
- Excavate a pit filled with riprap under the floating surface skimmer to account for sediment accumulation around the device.
- At a minimum, the pit has dimensions of 4x4 ft with a minimum depth of 2 ft.



- Ensure the pit is lower than the invert of the outlet barrel from the riser.
- Use floating surface skimmers constructed of PVC (Schedule 40 or greater) or other appropriate materials.
- Install the device according to the approved plan and manufacturer's instructions.

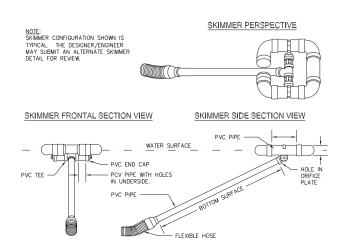


Figure 1. "Typical" Skimmer Design

#### **MAINTENANCE**

- Inspect Floating Surface Skimmers together with the Sediment Basin (Sd3) inspections.
- Inspect for any structural damage, clogging, or excessive sediment accumulation.
- Install trash guard to prevent larger debris from entering the skimmer and cause internal blocking.
- Use a floatable maintenance rope to remove trash and debris that accumluates on the outside of the trash guard.
- Free the skimmer from being stuck in the mud at the bottom of the basin to allow for normal operation.



#### **SEEP BERM**

## SpB

#### **DEFINITION**

A linear control device constructed as a diversion perpendicular to the direction of runoff to enhance dissipation and infiltration, while creating multiple sedimentation chambers with the employment of intermediate dikes.



#### **PURPOSE**

 Allows the 2 year, 24-hour storm to seep out while allowing larger flows to be diverted to a sediment storage area.

#### **INSTALLATION**

- Install according to the approved plan.
- Install where runoff can be stored behind the seep berm without damaging the berm or submerged area behind the intermediate dike points.
- Do not use above fill slopes that have not achieved permanent stabilization.
- Do not install across streams, ditches, or waterways.
- The top of the berm shall have a minimum width of 12" and a height of 4 ft.

- Maximum spacing between the dikes should be such that the toe of the upstream dike is at the same elevation as the top of the downstream dike.
- Install clean out markers at each intermediate dike using a sediment storage calculation.
- Compact the earthen berm by using a skidloader with a full bucket, tracking with a dozer and applying pressure with the bucket, or rubber tired backhoe.
- Compaction must meet a minimum of 90% standard proctor density test.
- Apply seed at 70% germination or better prior to other land disturbing activities taking place.

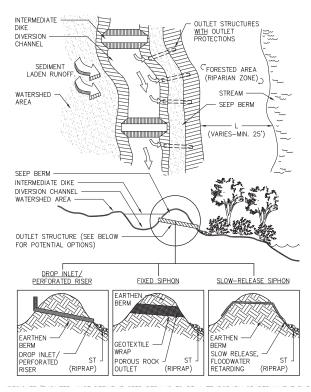


Figure 1. "Typical" Seep Berm System





- Seeps can be placed 3 different ways:
  - During the construction of the berm,
  - After construction has been completed, excavate at the location of the seeps, place in the trench and back-fill. Compact the berm to finalize,
  - After construction has been completed, using a steel pipe with a conical end, insert pipes through the berm.

#### **MAINTENANCE**

- Inspect the dam from the seep and supporting berm after every 1/2" or greater rainfall.
- · Make any repairs promptly.
- Remove sediment when it has accumulated to one-third the height of the intermediate dike.

(This page left blank intentionally.)



## TEMPORARY STREAM CROSSING

#### **DEFINITION**

A temporary structure installed across a flowing stream or watercourse for use by construction equipment.



#### **PURPOSE**

 Provide a means for construction vehicles to cross streams or watercourses without moving sediment into streams, damaging the streambed or channel, or causing flooding.

#### **INSTALLATION**

- Install according to the approved plan.
- The drainage area is not to exceed one square mile, unless specifically designed to accommodate the additional drainage area by the design professional.
- Structures include bridges, round pipes, or pipe arches.
- Do not allow for use by the general public.
- Install perpendicular to the stream. The crossing may vary 15° from the perpendicular.
- Divert all surface water from the construction site onto undisturbed areas adjoining the stream.



- Convey full bank flow of stream without appreciably altering the stream flow characteristics.
- Washout protection may include elevation of bridges above adjacent flood plain lands, crowning of fills over pipes, or the use of diversions, dikes or island type structures.
- A Stream Buffer Variance from the GA EPD may be required and all other appropriate agencies, including the U.S. Army Corps of Engineers, must be contacted to ensure compliance with other laws.

#### Types of Stream Crossings

#### **Temporary Bridge Crossing**



- This method causes the least amount of erosion of the stream channel.
- Provides the least obstruction to flow and fish migration.
- Construct at or above the bank elevation to prevent entrapment of floating materials.
- Place abutments parallel to and on stable banks.
- Construct the bridge to span the entire channel. Install a footing, pier, or bridge support if the span exceeds 8 ft.
- Securely anchor the bridge at one end with a steel cable or chain, large trees, large boulders, or driven steel anchors.

#### **Temporary Culvert Crossing**



- The most common stream crossing design.
- Can be easily constructed and enables heavy equipment loads to be used.
- Creates the greatest obstruction to stream flows and are subject to blockages.



Sr

- Install the invert elevation of the culvert on the natural streambed grade.
- Extend the culvert(s) a minimum of 1 ft beyond the upstream and downstream toe of the aggregate placed around the culvert.
- Do not exceed 40 ft in length of the culvert.
- Cover the culvert(s) with a minimum of 1 ft of aggregate.
- If using multiple culverts, separate them with compacted aggregate fill by a minimum of 12 in.

Table 1. Pipe Diameters for Stream Crossings (in)

| Drainage |    | Average Slope of Watershed |    |     |
|----------|----|----------------------------|----|-----|
| Acres    | 1% | 4%                         | 8% | 16% |
| 1-25     | 24 | 24                         | 30 | 30  |
| 26-50    | 24 | 30                         | 36 | 36  |
| 51-100   | 30 | 36                         | 42 | 48  |
| 101-150  | 30 | 42                         | 48 | 48  |
| 151-200  | 36 | 42                         | 48 | 54  |
| 201-250  | 36 | 48                         | 54 | 54  |
| 251-300  | 36 | 48                         | 54 | 60  |
| 301-350  | 42 | 48                         | 60 | 60  |
| 351-400  | 42 | 54                         | 60 | 60  |
| 401-450  | 42 | 54                         | 60 | 72  |
| 451-500  | 42 | 54                         | 60 | 72  |
| 501-550  | 48 | 60                         | 60 | 72  |
| 551-600  | 48 | 60                         | 60 | 72  |
| 601-640  | 48 | 60                         | 72 | 72  |

#### **MAINTENANCE**

- Inspect structure after every rainfall and at least once a week.
- · Repair all damages immediately.
- Remove the structure immediately after construction is finished.
- · Stabilize the streambed and banks.

#### **REFERENCES**

- Ds1 Disturbed Area Stabilization (With Mulching Only)
- Ds2 Disturbed Area Stabilization (With Temporary Seeding)
- Disturbed Area Stabilization (With Permanent Vegetation)
- Ds4 Disturbed Area Stabilization (With Sodding)
- **Bf** Buffer Zone



#### **DEFINITION**

Paved and/or riprapped channel sections placed below storm drain outlets.



#### **PURPOSE**

 Reduce the velocity of flow before entering receiving channels below storm drain outlets.

#### INSTALLATION

- Install according to the approved plan.
- The apron may be lined with riprap, grouted riprap, or concrete.
- Compact any fill required in the subgrade to the density of the surrounding undisturbed material.
- Ensure that the riprap and gravel filter conform to the specified grading limits on the plan.
- Install geotextile between the riprap and the soil base.
- Protect the geotextile from punching or tears during installation. Overlap connecting joints a minimum of 1 ft.
- The minimum thickness of the riprap should be 1.5x the maximum stone diameter.
- Place riprap by hand or equipment. Be careful to avoid damaging the filter fabric.



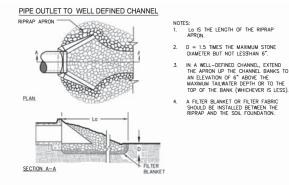


Figure 1. Outlet Protection for a Well-Defined Channel

- Construct the apron on zero grade with no overfall at the end. Ensure the top of the riprap at the downstream end is level with the receiving area or slightly below it.
- Place any necessary curves in the upper section of the apron.
- Ensure the apron is properly aligned and preferably straight throughout its length.
- Stabilize all distubed areas after construction.

#### Apron Width for a Well-Defined Channel

- Side slopes of the channel shall be no steeper than 2:1.
- Extend the apron across the channel bottom.
- Extend the apron up the channel banks to an elevation one foot above the maximum tailwater depth or to the top of the bank (whichever is less).

#### Apron Width for a Flat Area

- The upstream end of the apron shall have a width 3x the diameter of the outlet pipe.
- For a Minimum Tailwater Condition, the downstream end of the apron shall have a width equal to the pipe diameter plus the length of the apron.



St

 For a Maximum Tailwater Condition, the downstream end shall have a width equal to the pipe diameter plus 0.4x the length of the apron.

#### PIPE OUTLET TO FLAT AREA -- NO WELL DEFINED CHANNEL

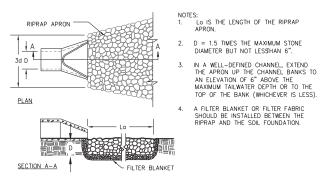


Figure 2. Outlet Protection for a Flat Area

#### **MAINTENANCE**

- Inspect riprap outlet structures after heavy rain events to see if any erosion has taken place around or below the riprap.
- Make all needed repairs immediately to prevent further damage.

(This page left blank intentionally.)



#### SURFACE ROUGHENING

#### **DEFINITION**

Providing a rough soil surface with horizontal depressions created by operating a tillage or other suitable implement on the contour.



#### **PURPOSE**

- Aid in the establishment of vegetative cover with seed.
- · Reduce runoff velocity and increase infiltration.
- Reduce erosion and provide for sediment trapping.

#### **INSTALLATION**

- Conduct according to the approved plan.
- Required on all slopes steeper than 3:1 if they are to be stabilized with vegetation.
- If slope is to be stabilized with matting and blankets, the surface should not be roughened.
- Not required on slopes with a stable rock face.
- Lightly roughen and loosen soil to a depth of 2"-4" on slopes 3:1 or flatter.
- Areas that will be mowed should have slopes less than 3:1.
- Groove or maintain roughness of fill slopes steeper than 3:1.



 Stair-step grade or groove cut slopes steeper than 3:1.

#### Roughening Methods

#### Stair-Step Grading

- May be carried out on any material soft enough to be ripped with a bulldozer.
- Particularly good for slopes with soft rock and some subsoil.
- The ratio of the vertical cut distance to the horizontal distance shall be less than 1:1.
- Horizontal portion of the "step" shall slope toward the vertical wall.

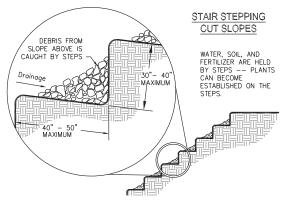


Figure 1. Stair-Stepping Cut Slopes

 Individual vertical cuts are not to exceed 30" on soft materials and not more than 40" in rocky materials.

#### Grooving

- Use discs, tillers, spring harrows, or the teeth on a front-end loader.
- On un-mowed slopes, minimum groove depth of 3" and maximum groove spacing of 15".
- On mowed slopes, minimum depth of 1" and maximum groove spacing of 12".

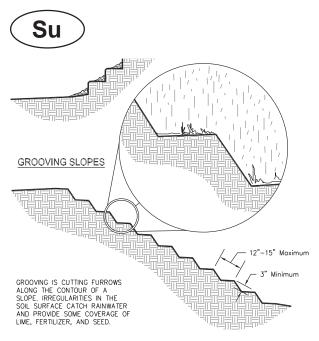


Figure 2. Grooving Slopes

#### Tracking

- Not recommended on clayed soils unless no alternatives are available.
- Sandy soils may be tracked because they do not compact severely.
- Minimize machine passes to minimize compaction.
- Roughened areas shall be seeded and mulched as soon as possible to obtain optimum seed germination and growth.




Figure 3. Tracking 146



#### FILL SLOPE TREATMENT

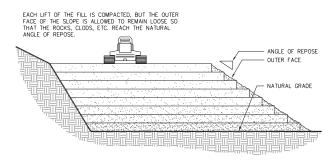


Figure 4. Fill Slope Treatment

#### **REFERENCES**

- Ds1 Disturbed Area Stabilization (With Mulching Only)
- Ds2 Disturbed Area Stabilization (With Temporary Seeding)
- Disturbed Area Stabilization (With Permanent Vegetation)
- Ds4 Disturbed Area Stabilization (With Sodding)



## TURBIDITY CURTAIN

#### **DEFINITION**

A floating or staked barrier installed within the water.



#### **PURPOSE**

- Minimize turbidity and silt migration from work occurring within the water or as a supplement to perimeter control BMPs at the water's edge.
- Allow suspended particles to drop out of the water column over time.

#### **INSTALLATION**

- Install according to the approved plan.
- This practice is only allowed as a primary device when required permitting has been obtained for the site that approves the filling of State or U.S. waters.
- A Stream Buffer Variance from the GA EPD may be required and all other appropriate agencies, including the U.S. Army Corps of Engineers, must be contacted to ensure compliance with other laws.
- Not to be used as sediment storage.



- The installation of a turbidity curtain as a supplemental BMP is allowed provided the stream or other water "body" is not altered in any manner by the installation.
- Place barrier approximately 25 ft outside of the affected construction area for large water bodies.
- Place barrier parallel to flow whenever there is significant velocity or current in the body of water.
- Never allow the silt dispersion to exceed the allowances the filling permit has authorized.
- Installation dimensions and methods shall be fitted to the conditions, permitted activity, and construction methods.

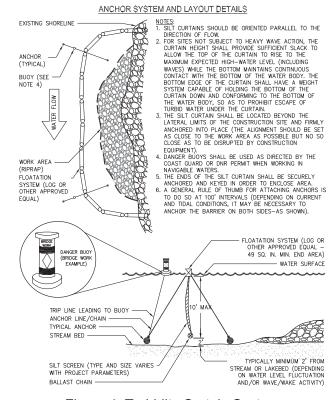


Figure 1. Turbidity Curtain System





#### **Installation Types**

#### Floating Turbidity Curtain



- Typical installation include large bodies of water such as rivers and lakes.
- Extend curtain to a depth of 5 ft from the bottom of the water body.

#### Staked Turbidity Curtain



- Typical installations include shallow inundations where construction is required.
- Extend the barrier to the bottom of the streambed.
- Limit the height to 5 ft whenever possible and extend 2 ft above the normal water elevation.

(This page left blank intentionally.)

#### **MAINTENANCE**

- Remove the curtain when it is no longer required.
- Carefully remove any sediment that exceeds the allowance of the filling permit.
- If using Tc as a supplemental BMP, it should be removed once the contributing drainage area reaches final stabilization and perimeter control removal has occurred.



#### **TOPSOILING**

## Tp

#### **DEFINITION**

The stripping off of the fertile topsoil, storing it, then spreading it over the disturbed area after the completion of construction activities.



#### **PURPOSE**

 Provide a suitable soil medium for vegetative growth on areas where other measures will not produce or maintain a desirable stand.

#### **SPECIFICATIONS**

- Recommended for sites with slopes 2:1 or flatter where:
  - (1) the texture of the exposed subsoil or parent material is not suitable to produce adequate vegetative growth.
  - (2) the soil material is so shallow that the rooting zone is not deep enough to support plants with continuing supplies of moisture and food.
  - (3) the soil to be vegetated contains material toxic to plant growth.
- Topsoil should be friable and loamy, free of debris, objectionable weed and stones, and contain no toxic substance that may be harmful to plant growth.

- A stripping depth of 4"-6" is common and should be confined to the immediate construction area.
- Stockpiles should not obstruct natural drainage or cause off-site environmental damage.
- Stockpiles shall be contained by sediment barriers and stabilized with temporary vegetative measures.
- Where the pH of the subsoil is 5.0 or less or composed of heavy clays, agricultural lime shall be spread at a rate of 100lbs/1000 sq.ft.
- Subsoil shall be loosened by discing or scarifying to a minimum depth of 3" to permit bonding of the topsoil to the subsoil. Tracking by a bulldozer is also adequate.
- Topsoil should be applied at a uniform depth of 5" (unsettled), but may be adjusted at the discretion of the design professional.
- Topsoil should be handled only when dry in order to prevent damaging the soil structure.

Table 1. Cubic Yards of Topsoil Required for Application to Various Depths

| Depth (in.) | Per 1,000<br>Sq. Ft. | Per Acre |
|-------------|----------------------|----------|
| 1           | 3.1                  | 134      |
| 2           | 6.2                  | 268      |
| 3           | 9.3                  | 403      |
| 4           | 12.4                 | 537      |
| 5           | 15.5                 | 672      |
| 6           | 18.6                 | 806      |



## TREE PROTECTION

#### **DEFINITION**

The protection of desirable trees from injury during construction activity.



#### **PURPOSE**

 Ensure the survival of desirable trees where they will be effective for erosion and sediment control, watershed protection, landscape beautification, dust and pollution control, noise reduction, shade and other environmental benefits while the land is being converted.

#### **SPECIFICATIONS**

 Contact the local government to obtain information regarding tree ordinances BEFORE ES&PC plans are designed.

#### **Tree Protection Zones**

(1) Measure the diameter of the tree trunk in inches 4.5 ft from the ground. This is the Diameter Breast Height (DBH).

(2) Multiply this value by 1.5. This result is the radius of the root protection zone in ft Also considered the critical rooting distance.

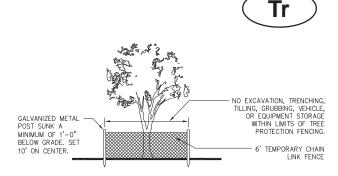


Figure 1. Chain Link Fence Installation

#### Tree Protection Zone Fencing

Tree protection zone fencing may be one of the following:

- For areas of large remnant forest to be protected, use 4 ft high orange plastic fabric fencing stapled in 3 locations to 2x4 treated wood stakes. Set stakes 6 ft on center. Do not use rebar as stakes.
- For single family homes use a treated wood fencing. It may have orange fabric attached to it
- For all other developments use 6 ft high chain link fencing attached to galvanized metal post.

\*Please refer to the American National Standard(ANSI) or the International Society of Arborculture for more information regarding standards for adequate tree protection.

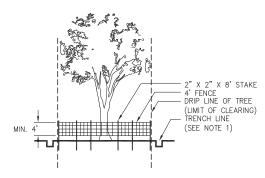


Figure 2. "Snow" Fence Installation



## VEGETATED WATERWAY OR STORMWATER CONVEYANCE CHANNEL

#### **DEFINITION**

A natural or constructed channel that is shaped or graded to required dimensions and established in suitable vegetation for the stable conveyance of runoff.



#### **PURPOSE**

 Dispose of runoff without causing damage either by erosion or flooding.

#### **INSTALLATION**

- Install according to the approved plan.
- Remove all trees, brush, stumps, obstructions and other objectionable material so as not to interfere with the proper functioning of the waterway.
- Ensure the channel is free of bank projections or other irregularities that will impede normal flow.
- Compact fills as needed to prevent unequal settlement.
- Dispose of all excess earth fill so that it will not interfere with waterway functioning.
- Stabilize the channel in accordane with applicable vegetative standards.



- Channel shape may be parabolic, trapezoidal, or triangular.
- The bottom width shall not exceed 50 ft unless multiple or divided waterways or other means are provided to control meandering of low flows within this limit.
- Please refer to Table 1 for design velocities of the grassed waterways.

Table 1. Permissible Velocities for Vegetated and Rock-Lined Waterways

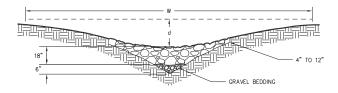
| Vegetative Cover                       | Maximum Permissible Velocity (fps) |  |
|--|------------------------------------|--|
| Bermuda                                | 5                                  |  |
| Bahia                                  | 4                                  |  |
| Tall Fescue                            | 4                                  |  |
| Sericea Lespedeza<br>Weeping Lovegrass | 3                                  |  |
| Stone Center                           | Design Required                    |  |

- Tile or other subsurface drainage measure shall be provided for sites having high water tables or seepage problems. Where there is base flow, a stone center or lined channel will be required.
- Mulching is required for all seeded or sprigged channels.
- Geotextiles should be used as an erosion control measure beneath the riprap center.
- If conditions permit, water should be temporarily diverted from the channel, or otherwise disposed of, during the establishment of vegetation.





#### WATERWAY WITH STONE CENTER DRAIN AND V-SECTION SHAPED BY MOTOR GRADER



#### WATERWAY WITH STONE CENTER DRAIN AND ROUNDED SECTION SHAPED BY BULLDOZER

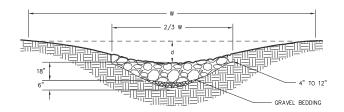


Figure 1. Stone Center Waterway

#### **REFERENCES**

- Ds1 Disturbed Area Stabilization (With Mulching Only)
- Ds2 Disturbed Area Stabilization (With Temporary Seeding)
- Ds3 Disturbed Area Stabilization (With Permanent Vegetation)
- Ds4 Disturbed Area Stabilization (With Sodding)
- Ss Slope Stabilization

(This page left blank intentionally.)

# Insert Tab 7 Field Maintenance

### Back of Tab

## STRUCTURAL & VEGETATIVE MEASURES

#### Field Maintenance




Level 1A: Fundamentals Effective August 2018



1

#### Maintenance

- A series of properly designed, installed, and MAINTAINED BMPs shall constitute a complete defense to any regulatory enforcement
- A BMP cannot function properly if it is not being properly maintained
- Permittees should be inspecting BMPs on a daily, weekly, and monthly basis
- All reporting to EPD is to be done electronically in GEOS



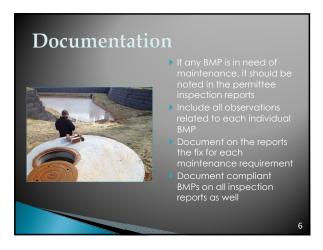
#### Example (Sd1)

#### **MAINTENANCE**

- Remove the sediment once it has accumulated to <u>one-half</u> the original height of the barrier.
- Replace barrier whenever it has deteriorated to such an extent that the effectiveness of the product is reduced (~ 6 months) or the height of the product is not maintaining 80% of its properly installed height.
- Remove and dispose of all accumulated sediment at the barrier before it is removed.
- Leave in place until all disturbed areas are permanently stabilized.

4

# What to Look For Vegetative Measures Lime requirements Fertilizer requirements Mulching Re-seeding Mowing Structural Measures Inspections Monitoring De-mucking Clean-out depths Replacing materials



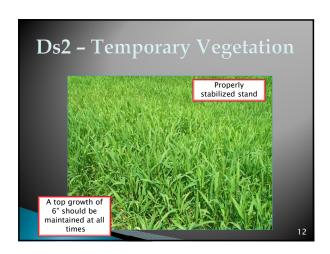
































































## **Summary**

- Remember to use the approved ES&PC Plan & Field Manual for guidance when it comes to maintenance requirements
- Failure to maintain BMPs can result in possible enforcement, loss of resources (time, money, etc...), and even civil suits
- Using a <u>series</u> of sound BMPs that are properly (1) designed, (2) installed, and (3) maintained is the only way to prevent problems from occurring on site

38



# Insert Tab 8 Resource Information

## Back of Tab

## Important Links for E&S in Georgia

These documents can be found at <a href="http://gaswcc.georgia.gov/">http://gaswcc.georgia.gov/</a>

Under "Documents List"

## O.C.G.A. 12-7-1 (GESA)

http://gaswcc.georgia.gov/sites/gaswcc.georgia.gov/files/related\_files/document/OCGA Nov2018.pdf

#### **NPDES Permit Fact Sheet**

https://gaswcc.georgia.gov/sites/gaswcc.georgia.gov/files/imported/SWCC/Files/Factsheet-NPDES-Construction-General-Permits-May-2018.pdf

## **NPDES Permit for Stand Alone Construction Projects (GAR100001)**

https://gaswcc.georgia.gov/sites/gaswcc.georgia.gov/files/imported/SWCC/Files/GAR100001-Stand-Alone-May-2018-Final.pdf

## **NPDES Permit for Infrastructure Construction Projects (GAR100002)**

http://gaswcc.georgia.gov/sites/gaswcc.georgia.gov/files/imported/SWCC/Files/GAR100002-Infrastructure-May-2018-Final.pdf

## NPDES Permit for Common Development Construction Projects (GAR100003)

http://gaswcc.georgia.gov/sites/gaswcc.georgia.gov/files/imported/SWCC/Files/GAR100003-Common-Development-May-2018-Final.pdf

### 2016 Manual for Erosion & Sediment Control in Georgia

http://gaswcc.georgia.gov/sites/gaswcc.georgia.gov/files/related\_files/site\_page/GSWCC-2016-Manual-As-Approved-by-Overview-Council.pdf

#### 2016 Field Manual for Erosion & Sediment Control in Georgia

https://gaswcc.georgia.gov/sites/gaswcc.georgia.gov/files/imported/SWCC/Files/2016%20Field %20Manual%20for%20Erosion%20%26%20Sediment%20Control.pdf

#### **Model Ordinance 2016**

http://gaswcc.georgia.gov/sites/gaswcc.georgia.gov/files/related\_files/document/Model\_Ordin ance\_June\_2016.doc

#### 2019 ES&PC Plan Review Checklists

https://gaswcc.georgia.gov/sites/gaswcc.georgia.gov/files/imported/SWCC/Files/2019-ESPC-Plan-Review-Checklists-final-UPDATE-JULY-2018.xlsx

https://gaswcc.georgia.gov/sites/gaswcc.georgia.gov/files/imported/SWCC/Files/2019-ESPC-Plan-Review-Checklists-final%20-UPDATE-JULY-2018.pdf

## **Sample Inspection & Record Keeping Forms**

http://gaswcc.georgia.gov/sites/gaswcc.georgia.gov/files/Sample FormsF.zip

## **Equivalent Best Management Practice List**

https://gaswcc.georgia.gov/sites/gaswcc.georgia.gov/files/related\_files/document/Equivalent-BMP-List.pdf

## **Impaired Streams Map Viewer**

http://www.gaswcc.org/maps/

## **Commonly Used Acronyms**

**BMP: Best Management Practices** 

CPESC: Certified Professional in Erosion &

**Sediment Control** 

CWA: Clean Water Act

**DNR: Department of Natural Resources** 

EMC: Electric Membership Corporation

EPA: Environmental Protection Agency

**EPD:** Environmental Protection Division

ES&PC: Erosion, Sedimentation & Pollution

Control

FEMA: Federal Emergency Management

Agency

FERC: Federal Energy Regulatory

Commission

GACD: Georgia Association of Conservation

Districts

GDOT: Georgia Department of

Transportation

GESA: Georgia Erosion & Sediment Control

Act

GEOS: Georgia EPD Online System

GFC: Georgia Forestry Commission

GSWCC: Georgia Soil & Water Conservation

Commission

LDA: Land Disturbing Activity

LIA: Local Issuing Authority

MLRA: Major Land Resource Area

MOA: Memorandum of Agreement

NOI: Notice of Intent

NOT: Notice of Termination

NOV: Notice of Violation

NPDES: National Pollutant Discharge

Elimination System

NRCS: Natural Resource Conservation

Service

NTU: Nephelometric Turbidity Unit

O.C.G.A.: Official Code of Georgia

Annotated

**RO:** Responsible Official

PSC: Public Service Commission

SWCD: Soil & Water Conservation District

TMDL: Total Maximum Daily Load

USACE: United States Army Corps of

Engineers

USDA: United States Department of

Agriculture

## Glossary

Accelerated Erosion – alteration of the land surface that is intensified by human activities

Agricultural Lime – a soil amendment consisting principally of calcium carbonate (CaCO<sub>3</sub>)

Base Flow – the discharge that enters the stream channel through the soil

<u>Best Management Practices</u> – schedules of activities, prohibitions of practices, maintenance procedures, and other management practices to prevent and minimize erosion and resultant sedimentation, which are consistent with, and no less stringent than, those practices contained in the "Manual for Erosion & Sediment Control in Georgia" (Manual) published by the State Soil & Water Conservation Commission as of January 1 of the year in which the land-disturbing activity was permitted to prevent or reduce the pollution of waters of Georgia

<u>Buffer</u> – an area of land immediately adjacent to the banks of State waters in its natural state of vegetation, which facilitates the protection of water quality and aquatic habitat

<u>Certified Personnel</u> – a person who has successfully completed the appropriate certification course approved by GSWCC

<u>Channel Stabilization</u> – improving, constructing or stabilizing an open channel for water conveyance

<u>Check Dam</u> – a temporary grade control structure, or dam constructed across a swale, drainage ditch, or area of concentrated flow

<u>Climate</u> – the statistics of weather. It is measured, usually over a 30-year period, by assessing the patterns of variation in temperature, humidity, atmospheric pressure or precipitation

<u>Coagulant</u> – neutralizes the repulsive electrical charge surrounding a particle allowing it to stick together with other particles to form a clump or floc

<u>Coastal Dune Stabilization</u> – the planting of vegetation on dunes that are denuded, artificially constructed, or re-nourished

<u>Common Development</u> – a contiguous area where multiple, separate, and distinct construction activities will be taking place at different times on different schedules under one plan of development on or after August 1, 2000

<u>Conservation</u> – the protection, improvement and use of natural resources according to principles that will assure their highest economic or social benefit

<u>Construction Activity</u> – the disturbance of soils associated with clearing, grading, excavating, filling of land, or other similar activities

<u>Construction Exit</u> – a stone stabilized pad located at any point where traffic will be leaving a construction site to a public right-of-way, street, alley, sidewalk or parking area

<u>Construction Road Stabilization</u> – a travel-way constructed as part of a construction plan including access roads, subdivision roads, parking areas, and other on-site vehicle transportation routes

<u>Cut-and-Fill</u> – the process of earth moving by excavating part of an area and using the excavated material for adjacent embankments or fill areas

<u>Design Professional</u> – a professional licensed by the State of Georgia in the field of engineering, architecture, landscape architecture, forestry, geology, or land surveying; or a person that is a Certified Professional in Erosion & Sediment Control with a current certification by EnviroCert International Inc.

<u>Direct Runoff</u> – the water entering stream channels promptly after rainfalls or snow melts

<u>Disturbed Area Stabilization</u> (with mulching) – the application of plant residue or other suitable material, produced on site if possible, to the soil surface

<u>Disturbed Area Stabilization</u> (with temporary vegetation) – the establishment of temporary vegetative cover with fast growing species for seasonal protection on disturbed or denuded areas

<u>Disturbed Area Stabilization</u> (with permanent vegetation) – the planting of perennial vegetation such as trees, shrubs, vines, grasses, or legumes on exposed areas for final permanent stabilization

<u>Disturbed Area Stabilization</u> (with sodding) – a permanent vegetative cover using sod on highly erodible or critically eroded lands

<u>Diversion</u> – a ridge of compacted soil, constructed above, across, or below a slope

<u>Drainage Structure</u> – a device composed of a virtually non-erodible material such as concrete, steel, plastic or other such material that conveys water from one place to another by intercepting the flow and carrying it to a release point for storm water management, drainage control, or flood control purposes

<u>Dust Control</u> – the control of surface and air movement of dust on construction, roads, and demolition sites

Ephemeral Stream – a stream that flows only in direct response to precipitation

<u>Erosion</u> – the process by which the land surface is worn away by the action of water, wind, ice and gravity

<u>ES&PC Plan</u> – an Erosion, Sediment & Pollution Control Plan for the control of soil erosion and sediment resulting from a land-disturbing activity

<u>Filling</u> – the placement of any soil or solid material either organic or inorganic on a natural ground surface or an excavation

<u>Filter Ring</u> – a temporary stone barrier constructed at storm drain inlets and pond outlets

<u>Final Stabilization</u> – all soil disturbing activities at the site have been completed, and that for unpaved areas and areas not covered by permanent structures and areas located outside the waste disposal limits of a landfill cell that has been certified by EPD for waste disposal, 100% of the soil surface is uniformly covered in permanent vegetation with a density of 70% or greater, or landscaped according to the Plan (uniformly covered with landscaping materials in planned landscaped areas), or equivalent permanent stabilization measures as defined in the Manual (excluding a crop of annual vegetation and a seeding of target crop perennials appropriate for the region)

<u>Floating Surface Skimmer</u> – a buoyant device that releases/drains water from the surface of sediment ponds, traps, or basins at a controlled rate of flow

<u>Flocculant</u> – facilitates the agglomeration or aggregation of coagulated particles to form larger floccules that slowly drop out of suspension

<u>Gabion</u> – a large, multi-celled, welded wire or rectangular wire mesh box used to stabilize highly erosive slopes

<u>Grade Stabilization Structure</u> – a structure used to stabilize the grade in a natural or artificial channel

Grade – the slope of a road, channel, or natural ground

Gradient – the number of horizontal units per vertical units

<u>GEOS</u> – Georgia EPD Online System; the mandatory electronic submittal system for permit applications

<u>Geologic Erosion</u> – the natural erosion caused by geologic processes acting over long geologic periods

<u>Geotextile</u> – a term used to describe woven or non-woven fabric materials used to reinforce or separate soil and other materials

<u>Hydric Soils</u> – soils that were developed in conditions where soil oxygen is limited by the presence of saturated soil for long periods during the growing season

Hydrophytic Vegetation – a plant that grows partially or fully submerged in water

<u>Infrastructure Construction</u> – construction activities that are not part of a common development that include the construction, installation, and maintenance of roadway and railway projects and conduits, pipes, pipelines, substations, cables, wires, trenches, vaults, manholes, and similar or related structures for the conveyance of natural gas, liquid petroleum products, electricity, telecommunications, water, storm water, or sewage

<u>Inlet Sediment Trap</u> – a temporary protective device formed at or around an inlet to a storm drain to trap sediment

<u>Intermittent Stream</u> – a stream, or portion of a stream, that flows only in direct response to precipitation

<u>Interstate Commerce</u> – as had, presently has, or potential to have interstate commerce

<u>Land-Disturbing Activity</u> – any activity which may result in soil erosion from water or wind and the movement of sediments into state water or onto state lands, including, but not limited to clearing, dredging, grading, excavating, transporting, and filling of land

Level Spreader – a storm flow outlet device constructed at zero grade across the slope

<u>Local Issuing Authority</u> – the governing authority of any county or municipality which is certified pursuant to subsection (a) of Code Section 12-7-8

<u>Marshlands</u> – any marshland intertidal area, mud flat, tidal water bottom, or salt marsh in the State within the estuarine area of the state, whether or not the tidewaters reach the littoral areas through natural or artificial watercourses

<u>Mass Grading</u> – the movement of earth by mechanical means to alter the gross topographic features (elevations, slopes, etc.) in order to prepare a site for final grading and the construction of facilities (buildings, roads, parking, etc.)

<u>Manual</u> – the Manual for Erosion & Sediment Control in Georgia is the published guidance of the GSWCC governing the design and practices to be utilized in the protection of the state's natural resources from erosion and sedimentation

<u>Navigable Waters</u> – waters subject to the ebb and flow of the tide and has a connection to the transportation of interstate commerce

<u>Nephelometric Turbidity Unit</u> – a numerical unit of measure based upon photometric analytical techniques for measuring the light scattered by fine particles of a substance in suspension.

<u>Normal Business Hours</u> – Monday thru Friday, 8:00 AM to 5:00 PM, excluding any non-working Saturday, non-working Sunday and non-working Federal holiday.

<u>Normal Stream Flow</u> – any stream flow that consists solely of base flow or consists of both base flow and direct runoff during any period of the year

<u>Outfall</u> – the location where storm water, in a discernible, confined and discrete conveyance, leaves a facility or construction site or, if there is a receiving water on site, becomes a point source discharging into that receiving water

<u>Perennial Stream</u> – a stream with base flow that maintains stream flow throughout the year under normal circumstances

<u>Permanent Downdrain</u> – a permanent structure used to safely convey surface runoff from the top of a slope to the bottom of the slope

pH – a numerical measure of the acidity or hydrogen ion activity

<u>Preparer</u> – someone assigned by a Responsible Official to create and prepare applications for their facility

<u>Primary Permittee</u> – the owner or operator or both of a tract of land for a construction project subject to the permit

<u>Primary Trout Waters</u> – any stream supporting a self-sustaining population of Rainbow, Brown, or Brook Trout

<u>Receiving Water(s)</u> – all perennial and intermittent waters of the State into which the runoff of storm water from a construction activity will actually discharge, either directly or indirectly

<u>Responsible Official</u> - a duly authorized representative for a facility who can certify and submit applications in GEOS.

<u>Retaining Wall</u> – a wall constructed of one or more of the following: concrete masonry, reinforced concrete, cribbing, treated timbers, steel pilings, gabions, stone drywall, rock riprap, etc....

<u>Retrofit</u> – a device or structure placed in front of a permanent storm water detention pond outlet or roadway drainage structure to serve as a temporary filter

<u>Rill Erosion</u> – an erosion process in which numerous small channels, only several inches deep, occur mainly on recently disturbed and exposed soils

Riprap – broken rocks, cobbles, or boulders placed

<u>Roadway Drainage Structure</u> – a device such as a bridge, culvert, or ditch, composed of a virtually non-erodible material such as concrete, steel, plastic, or other such material that conveys water under a roadway by intercepting the flow on one side of a traveled roadway consisting of one or more defined lanes, with or without shoulder areas, and carrying water to a release point on the other side

<u>Rock Filter Dam</u> – a temporary stone filter dam installed across a drainage way or in conjunction with a temporary sediment trap

<u>Secondary Permittee</u> – an owner, individual builder, utility company, or utility contractor that conducts a construction activity within a common development with an existing primary permittee

<u>Secondary Trout Waters</u> – streams with no evidence of natural trout reproduction but capable of supporting trout throughout the year

<u>Sediment</u> – solid material, both organic and inorganic, that is in suspension, is being transported, or has been moved from its site of origin by, wind, water, ice, or gravity as a product of erosion

<u>Sediment Barrier</u> – a temporary structure made of a porous material typically supported by steel or wood posts

<u>Sedimentation</u> – the process by which eroded material is transported and deposited by water, wind, ice and gravity

<u>Seep Berm</u> – a linear control device constructed as a diversion perpendicular to the direction of runoff to enhance dissipation and infiltration of the runoff, while creating multiple sedimentation chambers with the employment of intermediate dikes

<u>Sheetflow</u> – runoff which flows over the ground surface as a thin, even layer, not concentrated in a channel

<u>Sheet Erosion</u> – the removal of a fairly uniform layer of soil from the land surface by runoff water

<u>Slope Stabilization</u> – a protective covering used to prevent erosion and establish temporary or permanent vegetation on steep slopes, shorelines, or channels

<u>Soil</u> – the unconsolidated mineral and organic material on the immediate surface of the Earth that serves as natural medium for the growth of land plants

<u>Splash Erosion</u> – the spattering of small soil particles caused by the impact of raindrops on wet soils

<u>Stand Alone Construction</u> – construction activities that are not part of a common development where the primary permittee chooses not to use secondary permittees

<u>State Waters</u> – includes any and all rivers, streams, creeks, branches, lakes, reservoirs, ponds, drainage systems, springs, wells, and other bodies of surface or subsurface water, natural or artificial, lying within or forming a part of the boundaries of the state, which are not entirely confined and retained completely upon the property of a single individual, partnership, or corporation

<u>Storm Drain Outlet Protection</u> – a paved and/or riprap channel section placed below storm drain outlets

Storm Water – storm water runoff, snow melt runoff, and surface runoff and drainage

<u>Stream Diversion Channel</u> – a temporary channel constructed to convey flow around a construction site while a permanent structure is being constructed in the stream channel

<u>Streambank Stabilization</u> – the use of readily available native plant materials to maintain and enhance streambanks

<u>Sub-contractor</u> – an entity employed or retained by the permittee to conduct any type of construction activity (as defined in this permit) at a stand alone construction site

<u>Surface Roughening</u> – providing a rough soil surface with horizontal depressions created by operating a tillage or other suitable implement on the contour

Tackifier – a tie-down for soil, compost, seed, straw, hay or mulch

<u>Temporary Downdrain</u> – a temporary structure used to convey concentrated storm water runoff down the face of cut or fill slopes

<u>Temporary Sediment Basin</u> – a basin created by the construction of a barrier or dam across a concentrated flow area, or by excavating a basin, or by a combination of both

<u>Temporary Sediment Trap</u> – a small temporary pond that drains a disturbed area so that sediment can settle out

<u>Temporary Stream Crossing</u> – a temporary structure installed across a flowing stream or watercourse for use by construction equipment

<u>Tertiary Permittee</u> – the owner or operator of remaining lot(s) within a common development conducting a construction activity where the primary permittee and all secondary permittees have submitted a Notice of Termination or where a primary permittee no longer exists

<u>Topography</u> – the arrangement of the natural or artificial physical features of an area

<u>Topsoiling</u> – the stripping off of the more fertile top soil, storing it, and then spreading it over the disturbed area after completion of construction activities

<u>Tree Protection</u> – protection for desirable trees from injury during construction activity

Turbidity Curtain – a floating or staked barrier installed within the water column

<u>Turf Reinforcement Matting</u> – a permanent geo-synthetic matting that is used to stabilize the soil while permanent vegetation is taking root

<u>Vegetated Waterway</u> – a natural or constructed channel that is shaped and graded to the required dimensions and established in suitable vegetation

<u>Wetland</u> – those areas inundated or saturated by surface or ground water at a frequency and duration to support, and that under normal circumstances do support a prevalence of vegetation adapted for life in saturated soil conditions

<u>Wrested Vegetation</u> – the point where vegetation has been wrested away by normal stream flow or wave action



#### Georgia Soil and Water Conservation Commission

4310 Lexington Road, Athens, Georgia 30605 Phone (706) 552-4474 Fax (706) 552-4486

#### **Commission Members**

Commission Board appointed by the Governor on April 15, 2015

Harold Fallin Chairman Thomaston, Georgia Bob Martin Vice Chairman Ocilla, Georgia Jason Winters Member Lyerly, Georgia Drew Echols Member Alto, Georgia Kerry Moore Member West Green, Georgia

#### Staff

Mitch Attaway – Executive Director: <a href="mitch.attaway@gaswcc.ga.gov">mitch.attaway@gaswcc.ga.gov</a>
Robert Amos – Conservation Manager: <a href="mitch.attaway@gaswcc.ga.gov">robert.amos@gaswcc.ga.gov</a>
Jonathan Rutland – Resource Specialist: <a href="mitch.attaway@gaswcc.ga.gov">jonathan.rutland@gaswcc.ga.gov</a>
Kari Kleist – Administrative Assistant: <a href="mitch.attaway@gaswcc.ga.gov">kari.kleist@gaswcc.ga.gov</a>

#### **Urban Lands Erosion & Sediment Control Program**

Ben Ruzowicz – Program Manager: <u>ben.ruzowicz@gaswcc.ga.gov</u>
Jennifer Howell – Technical Specialist: <u>jennifer.howell@gaswcc.ga.gov</u>

 $Susan\ Castle-E\&SC\ Specialist: \underline{susan.castle@gaswcc.ga.gov}$ 

Guerry Thomas – E&SC Specialist: <u>guerry.thomas@gaswcc.ga.gov</u>

Greg Walker – E&SC Specialist: greg.walker@gaswcc.ga.gov

Josh Jackwood – E&SC Specialist: <a href="mailto:josh.jackwood@gaswcc.ga.gov">josh.jackwood@gaswcc.ga.gov</a>

Jennifer Standridge – Data Entry Specialist: <a href="mailto:jennifer.standridge@gaswcc.ga.gov">jennifer.standridge@gaswcc.ga.gov</a>

Melanie Hill – Administrative Assistant: <a href="mailto:melanie.hill@gaswcc.ga.gov">melanie.hill@gaswcc.ga.gov</a>

#### **Rural Water Resources & Watersheds Program**

Jessica Mimbs – Program Manager: <a href="mailto:jessica.mimbs@gaswcc.ga.gov">jessica.mimbs@gaswcc.ga.gov</a>
Ben Hyer – 319 Water Quality Projects: <a href="mailto:ben.hyer@gaswcc.ga.gov">ben.hyer@gaswcc.ga.gov</a>

#### **Financial Personnel**

Karen Bruce – Office Manager: <u>karen.bruce@gaswcc.ga.gov</u>
Andy Pope – Personnel Representative: <u>andy.pope@gaswcc.ga.gov</u>

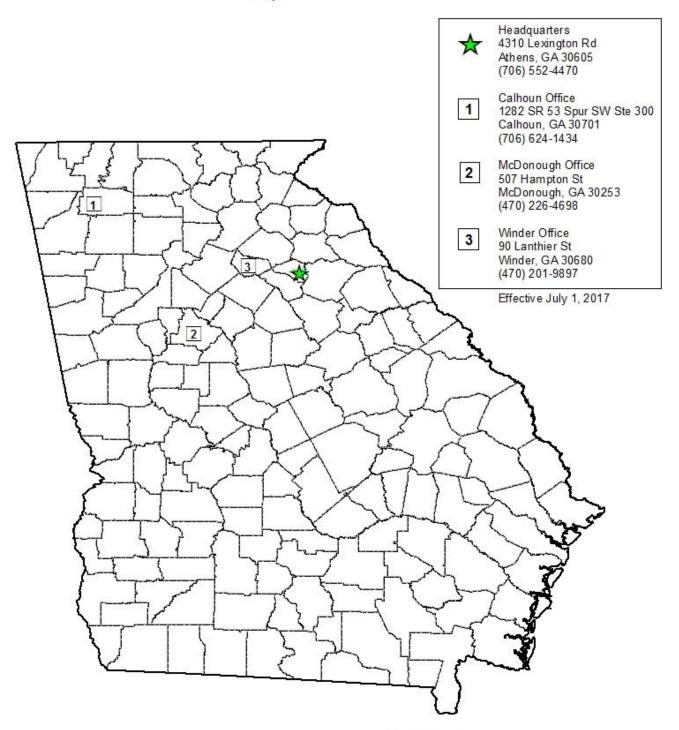
#### **Information Technology**

Erik McCutcheon – IT Director: <a href="mailto:erik.mccutcheon@gaswcc.ga.gov">erik.mccutcheon@gaswcc.ga.gov</a>
Ernell Babb – IT Project Specialist: <a href="mailto:ernie.babb@gaswcc.ga.gov">ernie.babb@gaswcc.ga.gov</a>

## Georgia Soil and Water Conservation Commmission

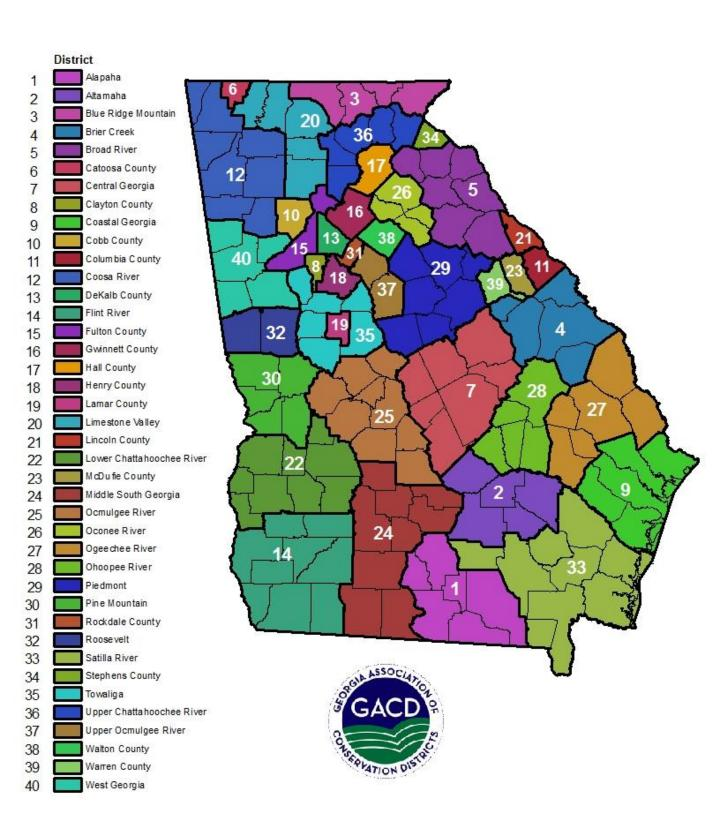
gaswcc.georgia.gov





Source: Esri, DigitalGlobe, GeoEye, Earthstar Geographics, CNES/Airbus DS, USDA, USGS, AeroGRID, IGN, and the GIS User Community

## Georgia Soil and Water Conservation Districts www.gacd.us



## GA DNR Environmental Protection Division

epd.georgia.gov



West Central District 2640 Shurling Drive Macon, GA 31211 (478) 751-6612

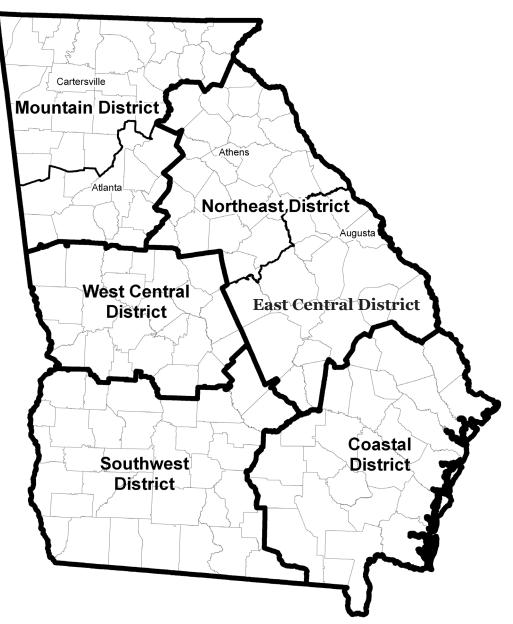
Mountain District (Atlanta) 4244 International Parkway Atlanta, GA 30354 (404) 362-2671

Northeast District 745 Gaines School Road Athens, GA 30605 (706) 369-6376

Mountain District (Cartersville) P.O. Box 3250 16 Center Road Cartersville, GA 30120 (770) 387-4900

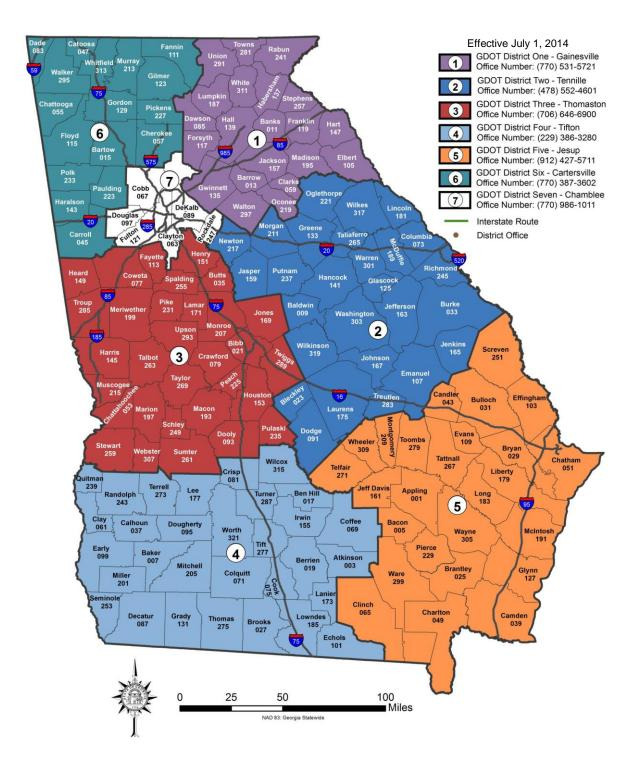
Southwest District 2024 Newton Road Albany, GA 31701 (229) 430-4144

Coastal District 400 Commerce Center Dr. Brunswick, GA 31523 (912) 264-7284



East Central District 3525 Walton Way Ext. Augusta, GA 30909 (706) 667-4343

## Georgia Department of Transportation www.dot.ga.gov





# Natural Resources Conservations Service www.nrcs.usda.gov



**United States Department of Agriculture**Natural Resources Conservation Service

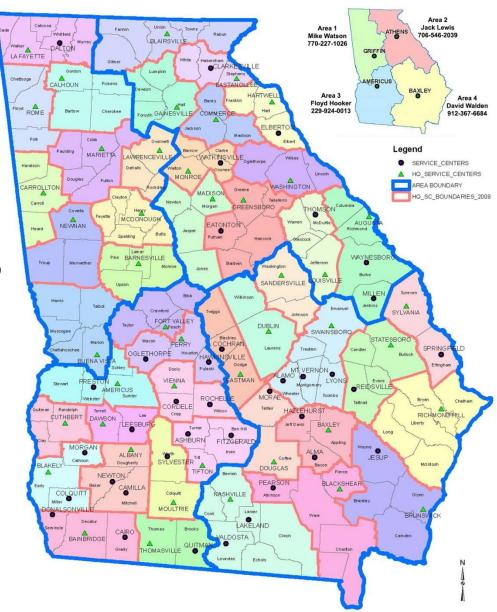
Area 1 Griffin 201 W Solomon St Griffin, GA 30223

Area 2 Athens 355 E Hancock Ave Athens, GA 30601

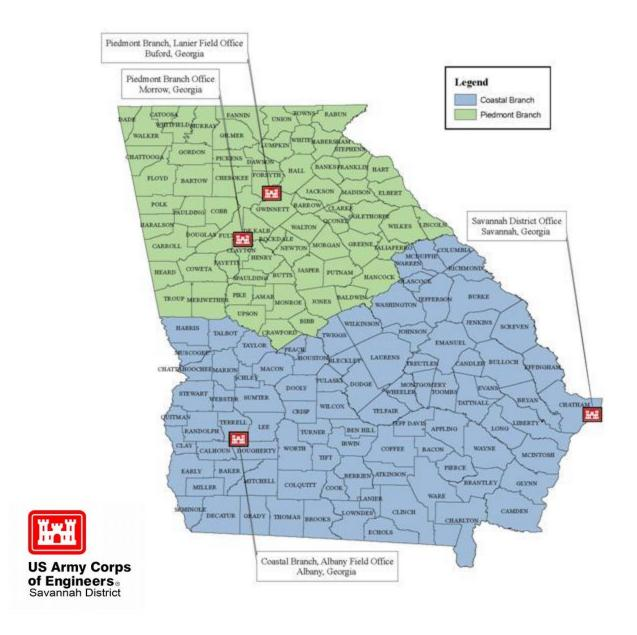
Area 3 Americus 295 Morris Dr Americus, GA 31719

Area 4 Baxley 239 NE Park Ave Baxley, GA 31513

State Office 355 E Hancock Ave Athens, GA 30601



## US ARMY CORPS OF ENGINEERS SAVANNAH DISTRICT, REGULATORY DIVISION OFFICE LOCATION MAP



Savannah District Regulatory Division U.S. Army Corps of Engineers ATTN: CESAS-RD 100 West Oglethorpe Avenue Savannah, Georgia 31401-3604 Piedmont Branch U.S Army Corps of Engineers 1590 Adamson Parkway The Plaza, Suite 200 Morrow, GA 30260-1777 Coastal Branch U.S. Army Corps of Engineers ATTN: CESAS-RD-C 100 West Oglethorpe Avenue Savannah, Georgia 31401-3604

## Georgia Forestry Commission www.gfc.state.ga.us



#### Coosa District (1)

Gainesville Office 3005 Atlanta Hwy Gainesville, GA 30507 (770) 531-6043/6048

Rome Office 3086 Martha Berry Hwy NE Rome, GA 30165 (706) 295-6021/6022

#### Flint District (2)

Camilla Office 3561 Hwy 112 Camilla, GA 31730 (229) 522-3580/3581

<u>Americus Office</u> 243 US Hwy 19 North Americus, GA 31719 (229) 931-2436/2437

### Oconee District (3)

Milledgeville Office 119 Hwy 49 Milledgeville, GA 31061 (478) 445-5164/5548

**Washington Office** 1465 Tignall Road Washington, GA 30673 Newnan Office (706) 678-2015

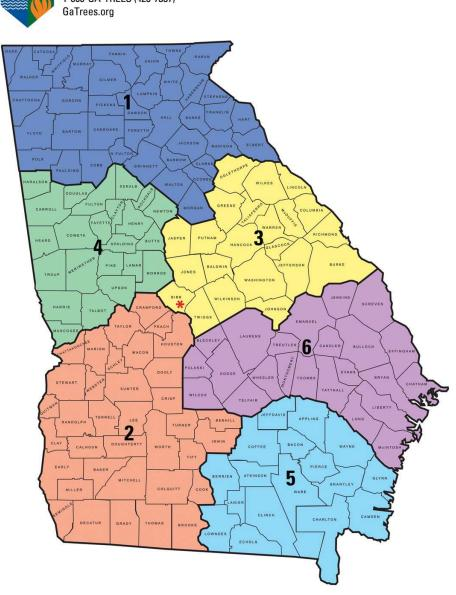
## Chattahoochee District (4) Satilla District (5)

187 Corinth Rd Newnan, GA 30263 (770) 254-7218

**Waycross Office** 5003 Jacksonville Hwy Waycross, GA 31503 (912) 287-4915

## **Ogeechee District (6)**

McRae Office Route 1 Box 67 Helena, GA 31037 (229) 868-3385



| County   | LIA Name        | Active LIA | SWCD                 |
|----------|-----------------|------------|----------------------|
| Appling  | Baxley          | Yes        | Altamaha             |
|          |                 |            |                      |
| Atkinson | Pearson         | Yes        | Satilla River        |
|          |                 |            |                      |
| Baldwin  | Baldwin County  | Yes        | Piedmont             |
| Baldwin  | Milledgeville   | Yes        | Piedmont             |
|          |                 |            |                      |
| Banks    | Banks County    | Yes        | Broad River          |
| Banks    | Homer           | Yes        | Broad River          |
| Banks    | Maysville       | Yes        | Broad River          |
|          |                 |            |                      |
| Barrow   | Auburn          | Yes        | Oconee River         |
| Barrow   | Barrow County   | Yes        | Oconee River         |
|          |                 |            |                      |
| Bartow   | Adairsville     | Yes        | Coosa River          |
| Bartow   | Emerson         | Yes        | Coosa River          |
| Bartow   | Euharlee        | Yes        | Coosa River          |
| Bartow   | White           | Yes        | Coosa River          |
|          |                 |            |                      |
| Ben Hill | Ben Hill County | Yes        | Middle South Georgia |
| Ben Hill | Fitzgerald      | Yes        | Middle South Georgia |
|          |                 |            |                      |
| Berrien  | Berrien County  | Yes        | Alapaha              |
| Berrien  | Nashville       | Yes        | Alapaha              |
|          |                 |            |                      |
| Bryan    | Bryan County    | Yes        | Coastal              |
| Bryan    | Pembroke        | Yes        | Coastal              |
| Bryan    | Richmond Hill   | Yes        | Coastal              |
|          |                 |            |                      |
| Bulloch  | Bulloch County  | Yes        | Ogeechee River       |
| Bulloch  | Statesboro      | Yes        | Ogeechee River       |
|          |                 |            |                      |
| Butts    | Butts County    | Yes        | Towaliga             |
| Butts    | Jackson         | Yes        | Towaliga             |
|          |                 |            |                      |
| Camden   | Camden County   | Yes        | Satilla River        |
| Camden   | Kingsland       | Yes        | Satilla River        |
| Camden   | St. Marys       | Yes        | Satilla River        |
|          |                 |            |                      |
| Candler  | Candler County  | Yes        | Ogeechee River       |
| Candler  | Metter          | Yes        | Ogeechee River       |
|          |                 |            |                      |
| Carroll  | Mt. Zion        | Yes        | West Georgia         |
| Carroll  | Villa Rica      | Yes        | West Georgia         |
|          |                 |            |                      |
| Catoosa  | Catoosa County  | Yes        | Catoosa              |
| Catoosa  | Ft. Oglethorpe  | Yes        | Catoosa              |
| Catoosa  | Ringgold        | Yes        | Catoosa              |

|           |                  |     | 1                    |
|-----------|------------------|-----|----------------------|
| -i -i     |                  |     |                      |
| Charlton  | Charlton County  | Yes | Satilla River        |
| Charlton  | Folkston         | Yes | Satilla River        |
| Charlton  | Homeland         | Yes | Satilla River        |
|           |                  |     |                      |
| Chatham   | Bloomingdale     | Yes | Coastal              |
| Chatham   | Chatham County   | Yes | Coastal              |
| Chatham   | Garden City      | Yes | Coastal              |
| Chatham   | Pooler           | Yes | Coastal              |
| Chatham   | Savannah         | Yes | Coastal              |
| Chatham   | Tybee Island     | Yes | Coastal              |
|           |                  |     |                      |
| Chattooga | Chattooga County | Yes | Coosa River          |
|           |                  |     |                      |
| Cherokee  | Canton           | Yes | Limestone Valley     |
| Cherokee  | Cherokee County  | Yes | Limestone Valley     |
| _         |                  |     |                      |
| Clayton   | Clayton County   | Yes | Clayton County       |
| Clayton   | Lovejoy          | Yes | Clayton County       |
| Clayton   | Morrow           | Yes | Clayton County       |
|           |                  |     |                      |
| Clinch    | Homerville       | Yes | Alapaha              |
|           |                  |     |                      |
| Cobb      | Austell          | Yes | Cobb County          |
| Cobb      | Marietta         | Yes | Cobb County          |
| Cobb      | Powder Springs   | Yes | Cobb County          |
|           |                  |     |                      |
| Coffee    | Coffee County    | Yes | Altamaha             |
| Coffee    | Douglas          | Yes | Altamaha             |
|           |                  |     |                      |
| Colquitt  | Colquitt County  | Yes | Middle South Georgia |
| Colquitt  | Doerun           | Yes | Middle South Georgia |
| Colquitt  | Moultrie         | Yes | Middle South Georgia |
| Colquitt  | Norman Park      | Yes | Middle South Georgia |
|           |                  |     |                      |
| Columbia  | Grovetown        | Yes | Columbia County      |
| Columbia  | Harlem           | Yes | Columbia County      |
| 0 1       |                  |     |                      |
| Cook      | Adel             | Yes | Alapaha              |
| Cook      | Cook County      | Yes | Alapaha              |
| Cook      | Sparks           | Yes | Alapaha              |
| •         | Cl               |     |                      |
| Coweta    | Sharpsburg       | Yes | West Georgia         |
| •         |                  |     |                      |
| Crisp     | Cordele          | Yes | Middle South Georgia |
| Crisp     | Crisp County     | Yes | Middle South Georgia |
|           | •                | ì   | •                    |
| Dade      | Dade County      | Yes | Coosa River          |

| Dawson           | Dawson County       | Yes   | Upper Chatthoochee River    |
|------------------|---------------------|-------|-----------------------------|
| Dawson           | Dawsonville         | Yes   | Upper Chatthoochee River    |
|                  |                     |       |                             |
| Decatur          | Bainbridge          | Yes   | Flint River                 |
|                  |                     |       |                             |
| DeKalb           | Avondale Estates    | Yes   | Dekalb County               |
| DeKalb           | Brookhaven          | Yes   | Dekalb County               |
| DeKalb           | City of Brookhaven  | Yes   | Dekalb County               |
| DeKalb           | Clarkston           | Yes   | Dekalb County               |
| DeKalb           | Decatur             | Yes   | Dekalb County               |
| DeKalb           | Doraville           | Yes   | Dekalb County               |
| DeKalb           | Dunwoody            | Yes   | Dekalb County               |
| DeKalb           | Stone Mountain      | Yes   | Dekalb County               |
| DeKalb           | Stonecrest          | Yes   | Dekalb County               |
| DeKalb           | Tucker              | Yes   | Dekalb County               |
|                  |                     |       | ·                           |
| Dodge            | Eastman             | Yes   | Central Georgia             |
|                  |                     |       |                             |
| Dooly            | Dooly County        | Yes   | Ocmulgee River              |
| Dooly            | Unadilla            | Yes   | Ocmulgee River              |
|                  |                     |       | J                           |
| Early            | Blakely             | Yes   | Flint River                 |
|                  | ,                   |       |                             |
| Effingham        | Effingham County    | Yes   | Ogeechee River              |
| Effingham        | Rincon              | Yes   | Ogeechee River              |
|                  |                     |       |                             |
| Elbert           | Elbert County       | Yes   | Broad River                 |
| Elbert           | Elberton            | Yes   | Broad River                 |
|                  |                     |       |                             |
| Evans            | Claxton             | Yes   | Ogeechee River              |
|                  |                     |       |                             |
| Fannin           | Blue Ridge          | Yes   | Blue Ridge Mountain         |
| Fannin           | Fannin County       | Yes   | Blue Ridge Mountain         |
| Tarrini          |                     |       |                             |
| Fayette          | Brooks              | Yes   | Towaliga                    |
| Fayette          | Woosley             | Yes   | Towaliga                    |
| . 4,000          | 11000.07            |       | To traings                  |
| Forsyth          | Cumming             | Yes   | Upper Chatthoochee River    |
| Forsyth          | Forsyth County      | Yes   | Upper Chatthoochee River    |
| . 0.0,01         | i orsyth county     | 1.03  | opper snatthoonies mee      |
| Fulton           | College Park        | Yes   | Fulton County               |
| Fulton           | East Point          | Yes   | Fulton County               |
| Fulton           | Fulton County       | Yes   | Fulton County               |
| Fulton           | Hapeville           | Yes   | Fulton County               |
| Fulton           | Mountain Park       | Yes   | Fulton County               |
| ו עונטוו         |                     | 1 152 | praiton county              |
| Fulton           |                     |       |                             |
| Fulton<br>Fulton | Palmetto Union City | Yes   | Fulton County Fulton County |

| Gilmer    | East Ellijay        | Yes | Limestone Valley         |
|-----------|---------------------|-----|--------------------------|
| Gilmer    | Ellijay             | Yes | Limestone Valley         |
| Gilmer    | Gilmer County       | Yes | Limestone Valley         |
|           |                     |     |                          |
| Glascock  | Glascock County     | Yes | Brier Creek              |
|           |                     |     |                          |
| Glynn     | Glynn County        | Yes | Satilla River            |
|           |                     |     |                          |
| Gordon    | Calhoun             | Yes | Coosa River              |
| Gordon    | Fairmount           | Yes | Coosa River              |
| Gordon    | Gordon County       | Yes | Coosa River              |
|           |                     |     |                          |
| Grady     | Cairo               | Yes | Flint River              |
| Grady     | Grady County        | Yes | Flint River              |
| -         |                     |     |                          |
| Greene    | Greensboro          | Yes | Piedmont                 |
| Greene    | Union Point         | Yes | Piedmont                 |
|           |                     |     |                          |
| Gwinnett  | Berkeley Lake       | Yes | Gwinnett County          |
| Gwinnett  | Dacula              | Yes | Gwinnett County          |
| Gwinnett  | Grayson             | Yes | Gwinnett County          |
| Gwinnett  | Lawrenceville       | Yes | Gwinnett County          |
| Gwinnett  | Loganville Gwinnett | Yes | Gwinnett County          |
| Gwinnett  | Norcross            | Yes | Gwinnett County          |
| Gwinnett  | Suwanee             | Yes | Gwinnett County          |
|           |                     |     |                          |
| Habersham | Alto                | Yes | Upper Chatthoochee River |
| Habersham | Cornelia            | Yes | Upper Chatthoochee River |
| Habersham | Habersham County    | Yes | Upper Chatthoochee River |
|           |                     |     |                          |
| Hall      | Flowery Branch      | Yes | Hall County              |
| Hall      | Gainesville         | Yes | Hall County              |
| Hall      | Hall County         | Yes | Hall County              |
| Hall      | Lula                | Yes | Hall County              |
| Hall      | Oakwood             | Yes | Hall County              |
|           |                     |     |                          |
| Hancock   | Hancock County      | Yes | Piedmont                 |
|           |                     |     |                          |
| Haralson  | Bremen              | Yes | West Georgia             |
| Haralson  | Haralson County     | Yes | West Georgia             |
|           |                     |     |                          |
| Harris    | Hamilton            | Yes | Pine Mountain            |
| Harris    | Harris County       | Yes | Pine Mountain            |
| Harris    | Pine Mountain       | Yes | Pine Mountain            |
|           |                     |     |                          |
| Henry     | Hampton             | Yes | Henry County             |
| Henry     | Stockbridge         | Yes | Henry County             |
|           |                     |     |                          |

|                  |   | Ocmulgee River  |
|------------------|---|---|
| Perry            | Yes   | Ocmulgee River  |
|                  |   |   |
|                  | Yes   | Middle South Georgia  |
| Ocilla           | Yes   | Middle South Georgia  |
|                  |   |   |
| Arcade           | Yes   | Oconee River  |
| Braselton        | Yes   | Oconee River  |
| Commerce         | Yes   | Oconee River  |
| Jackson County   | Yes   | Oconee River  |
| Jefferson        | Yes   | Oconee River  |
| Pendergrass      | Yes   | Oconee River  |
| Talmo            | Yes   | Oconee River  |
|                  |   |   |
| Jasper County    | Yes   | Upper Ocmulgee River  |
| Monticello       | Yes   | Upper Ocmulgee River  |
|                  |   |   |
| Jefferson County | Yes   | Brier Creek   |
| Louisville       | Yes   | Brier Creek   |
| Wrens            | Yes   | Brier Creek   |
|                  |   |   |
| Gray             | Yes   | Piedmont  |
|                  | Yes   | Piedmont  |
| ,                |   |   |
| Barnesville      | Yes   | Lamar County  |
|                  |   | Lamar County  |
|                  |   | Alapaha   |
|                  |   | Alapaha   |
| ,                |   | ·   |
| Dublin           | Yes   | Central Georgia   |
|                  |   | Central Georgia   |
|                  |   | contrar occupia   |
| Lee County       | Yes   | Lower Chattahoochee River   |
| ·                |   | Lower Chattahoochee River   |
| 20037419         | 1.03  | zower enattanioonie inven   |
| Allenhurst       | Ves   | Coastal   |
|                  |   | Coastal   |
| waimourville     | Yes   | COastal   |
| Lincoln Count    |   | Lincoln County  |
| · ·              |   | Lincoln County  |
| Lincointon       | Yes   | Lincoln County  |
|                  |   |   |
| Long County      | Yes   | Coastal   |
|                  | Arcade Braselton Commerce Jackson County Jefferson Pendergrass Talmo  Jasper County Monticello  Jefferson County Louisville Wrens | Perry Yes  Irwin County Yes  Ocilla Yes  Arcade Yes  Braselton Yes  Commerce Yes  Jackson County Yes  Pendergrass Yes  Talmo Yes  Jasper County Yes  Monticello Yes  Jefferson County Yes  Monticello Yes  Gray Yes  Gray Yes  Barnesville Yes  Lamar County Yes  Lamar County Yes  Lakeland Yes  Lanier County Yes  Dublin Yes  Lee County Yes  Allenhurst Yes  Flemington Yes  Gum Branch Yes  Midway Yes  Midway Yes  Walthourville Yes  Midway Yes  Walthourville Yes  Midway Yes  Midway Yes  Micboro Yes  Walthourville Yes  Walthourville Yes  Midway Yes  Walthourville Yes  Lincoln County Yes |

| Lowndes    | Hahira             | Yes | Alapaha                  |
|------------|--------------------|-----|--------------------------|
| Lowndes    | Lake Park          | Yes | Alapaha                  |
|            |                    |     |                          |
| Lumpkin    | Dahlonega          | Yes | Upper Chatthoochee River |
| Lumpkin    | Lumpkin County     | Yes | Upper Chatthoochee River |
|            |                    |     |                          |
| Madison    | lla                | Yes | Broad River              |
|            |                    |     |                          |
| McDuffie   | McDuffie County    | Yes | McDuffie County          |
| McDuffie   | Thomson            | Yes | McDuffie County          |
|            |                    |     |                          |
| Meriwether | Manchester         | Yes | Roosevelt                |
| Meriwether | Meriweather County | Yes | Roosevelt                |
| Mitchell   | Camilla            | Yes | Flint River              |
| wiitchen   | Canina             | res | Fillit Rivel             |
| Monroe     | Forsyth            | Yes | Towaliga                 |
| Monroe     | Monroe County      | Yes | Towaliga                 |
| IVIOIIIOC  | Worlde county      | 103 | Towanga                  |
| Morgan     | Madison            | Yes | Piedmont                 |
| Morgan     | Morgan County      | Yes | Piedmont                 |
| gan        |                    |     |                          |
| Murray     | Chatsworth         | Yes | Limestone Valley         |
| Murray     | Eton               | Yes | Limestone Valley         |
| Murray     | Murray County      | Yes | Limestone Valley         |
| -          |                    |     |                          |
| Newton     | Newton County      | Yes | Upper Ocmulgee River     |
|            |                    |     |                          |
| Oconee     | Oconee County      | Yes | Oconee River             |
| Oconee     | Watkinsville       | Yes | Oconee River             |
|            |                    |     |                          |
| Peach      | Byron              | Yes | Ocmulgee River           |
| Peach      | Peach County       | Yes | Ocmulgee River           |
|            |                    |     |                          |
| Pickens    | Jasper             | Yes | Limestone Valley         |
| Pickens    | Nelson             | Yes | Limestone Valley         |
| Pickens    | Pickens County     | Yes | Limestone Valley         |
|            |                    |     |                          |
| Pierce     | Blackshear         | Yes | Satilla River            |
| Pierce     | Patterson          | Yes | Satilla River            |
| Pierce     | Pierce County      | Yes | Satilla River            |
|            |                    |     |                          |
| Pike       | Pike County        | Yes | Towaliga                 |
|            |                    |     |                          |
| Polk       | Cedartown          | Yes | Coosa River              |
| Polk       | Rockmart           | Yes | Coosa River              |
|            |                    |     |                          |
| Pulaski    | Hawkinsville       | Yes | Ocmulgee River           |
|            |                    |     |                          |

| Putnam         Putnam County         Yes         Pledmont           Rabun         Clayton         Yes         Blue Ridge Mountain           Rabun         Sky Valley         Yes         Blue Ridge Mountain           Screven         Sky Valley         Yes         Ogeechee River           Screven         Screven County         Yes         Ogeechee River           Screven         Sylvania         Yes         Ogeechee River           Seminole         Seminole County         Yes         Flint River           Spalding         Griffin         Yes         Towaliga           Spalding         Spalding County         Yes         Towaliga           Stephens         Toccoa         Yes         Stephens County           Stewart         Stewart County         Yes         Lower Chattahoochee River           Sumter         Americus         Yes         Lower Chattahoochee River           Sumter         Plains         Yes         Lower Chattahoochee River           Tattnall         Glennville         Yes         Ogeechee River           Telfair         McRae         Yes         Altamaha           Telfair         Telfair County         Yes         Middle South Georgia |  |
|--|--|
| Rabun Rabun County Yes Blue Ridge Mountain Rabun Sky Valley Yes Blue Ridge Mountain Screven Screven County Yes Ogeechee River Screven Sylvania Yes Ogeechee River Seminole Seminole County Yes Flint River  Spalding Griffin Yes Towaliga Spalding Spalding County Yes Towaliga Stephens Toccoa Yes Stephens County  Stewart Stewart County Yes Lower Chattahoochee River  Sumter Americus Yes Lower Chattahoochee River Sumter Plains Yes Lower Chattahoochee River  Sumter Sumter County Yes Lower Chattahoochee River  Sumter Sumter County Yes Lower Chattahoochee River  Tattnall Glennville Yes Ogeechee River  Telfair McRae Yes Altamaha  Telfair Telfair County Yes Middle South Georgia  Tift Omega Yes Middle South Georgia  Tift Omega Yes Middle South Georgia  |  |
| Rabun Rabun County Yes Blue Ridge Mountain Rabun Sky Valley Yes Blue Ridge Mountain Screven Screven County Yes Ogeechee River Screven Sylvania Yes Ogeechee River Seminole Seminole County Yes Flint River  Spalding Griffin Yes Towaliga Spalding Spalding County Yes Towaliga Stephens Toccoa Yes Stephens County  Stewart Stewart County Yes Lower Chattahoochee River  Sumter Americus Yes Lower Chattahoochee River Sumter Plains Yes Lower Chattahoochee River  Sumter Sumter County Yes Lower Chattahoochee River  Sumter Sumter County Yes Lower Chattahoochee River  Tattnall Glennville Yes Ogeechee River  Telfair McRae Yes Altamaha  Telfair Telfair County Yes Middle South Georgia  Tift Omega Yes Middle South Georgia  Tift Omega Yes Middle South Georgia  |  |
| Rabun Sky Valley Yes Blue Ridge Mountain  Screven Screven County Yes Ogeechee River  Screven Sylvania Yes Ogeechee River  Seminole Seminole County Yes Flint River  Spalding Griffin Yes Towaliga  Spalding Spalding County Yes Towaliga  Stephens Toccoa Yes Stephens County  Stewart Stewart County Yes Lower Chattahoochee River  Sumter Americus Yes Lower Chattahoochee River  Sumter Plains Yes Lower Chattahoochee River  Sumter Sumter County Yes Lower Chattahoochee River  Sumter Sumter County Yes Lower Chattahoochee River  Tattnall Glennville Yes Ogeechee River  Telfair McRae Yes Altamaha  Telfair Telfair County Yes Middle South Georgia  Tift Omega Yes Middle South Georgia  Tift Omega Yes Middle South Georgia   |  |
| Screven Screven County Yes Ogeechee River Screven Sylvania Yes Ogeechee River Screven Sylvania Yes Ogeechee River  Seminole Seminole County Yes Flint River  Spalding Griffin Yes Towaliga Spalding Spalding County Yes Towaliga  Stephens Toccoa Yes Stephens County  Stewart Stewart County Yes Lower Chattahoochee River  Sumter Americus Yes Lower Chattahoochee River  Sumter Plains Yes Lower Chattahoochee River  Sumter Sumter County Yes Lower Chattahoochee River  Sumter Sumter County Yes Lower Chattahoochee River  Tattnall Glennville Yes Ogeechee River  Telfair McRae Yes Altamaha  Telfair Telfair County Yes Middle South Georgia  Tift Omega Yes Middle South Georgia  Tift Omega Yes Middle South Georgia   |  |
| Screven Sylvania Yes Ogeechee River  Seminole Seminole County Yes Flint River  Spalding Griffin Yes Towaliga  Spalding Spalding County Yes Stephens County  Stephens Toccoa Yes Stephens County  Stewart Stewart County Yes Lower Chattahoochee River  Sumter Americus Yes Lower Chattahoochee River  Sumter Plains Yes Lower Chattahoochee River  Sumter Sumter County Yes Lower Chattahoochee River  Tattnall Glennville Yes Ogeechee River  Telfair McRae Yes Altamaha  Telfair Telfair County Yes Middle South Georgia  Tift Omega Yes Middle South Georgia  |  |
| Screven Sylvania Yes Ogeechee River  Seminole Seminole County Yes Flint River  Spalding Griffin Yes Towaliga  Spalding Spalding County Yes Stephens County  Stephens Toccoa Yes Stephens County  Stewart Stewart County Yes Lower Chattahoochee River  Sumter Americus Yes Lower Chattahoochee River  Sumter Plains Yes Lower Chattahoochee River  Sumter Sumter County Yes Lower Chattahoochee River  Tattnall Glennville Yes Ogeechee River  Telfair McRae Yes Altamaha  Telfair Telfair County Yes Middle South Georgia  Tift Omega Yes Middle South Georgia  |  |
| Seminole Seminole County Yes Flint River  Spalding Griffin Yes Towaliga Spalding Spalding County Yes Towaliga  Stephens Toccoa Yes Stephens County  Stewart Stewart County Yes Lower Chattahoochee River  Sumter Americus Yes Lower Chattahoochee River  Sumter Plains Yes Lower Chattahoochee River  Sumter Sumter County Yes Lower Chattahoochee River  Tattnall Giennville Yes Ogeechee River  Telfair McRae Yes Altamaha  Telfair Telfair County Yes Altamaha  Thomas Thomasville Yes Middle South Georgia  Tift Omega Yes Middle South Georgia  Tift Omega Yes Middle South Georgia   |  |
| Spalding       Griffin       Yes       Towaliga         Spalding       Spalding County       Yes       Towaliga         Stephens       Toccoa       Yes       Stephens County         Stewart       Stewart County       Yes       Lower Chattahoochee River         Sumter       Americus       Yes       Lower Chattahoochee River         Sumter       Plains       Yes       Lower Chattahoochee River         Sumter       Sumter County       Yes       Ogeechee River         Tattnall       Glennville       Yes       Altamaha         Telfair       McRae       Yes       Altamaha         Telfair       Telfair County       Yes       Middle South Georgia         Tift       Omega       Yes       Middle South Georgia         Tift       Tift County       Yes       Middle South Georgia   |  |
| Spalding       Griffin       Yes       Towaliga         Spalding       Spalding County       Yes       Towaliga         Stephens       Toccoa       Yes       Stephens County         Stewart       Stewart County       Yes       Lower Chattahoochee River         Sumter       Americus       Yes       Lower Chattahoochee River         Sumter       Plains       Yes       Lower Chattahoochee River         Sumter       Sumter County       Yes       Ogeechee River         Tattnall       Glennville       Yes       Altamaha         Telfair       McRae       Yes       Altamaha         Telfair       Telfair County       Yes       Middle South Georgia         Tift       Omega       Yes       Middle South Georgia         Tift       Tift County       Yes       Middle South Georgia   |  |
| Spalding       Spalding County       Yes       Towaliga         Stephens       Toccoa       Yes       Stephens County         Stewart       Stewart County       Yes       Lower Chattahoochee River         Sumter       Americus       Yes       Lower Chattahoochee River         Sumter       Plains       Yes       Lower Chattahoochee River         Sumter       Sumter County       Yes       Lower Chattahoochee River         Tattnall       Glennville       Yes       Ogeechee River         Telfair       McRae       Yes       Altamaha         Telfair       Telfair County       Yes       Altamaha         Thomas       Thomasville       Yes       Middle South Georgia         Tift       Omega       Yes       Middle South Georgia         Tift       Tift County       Yes       Middle South Georgia  |  |
| Spalding       Spalding County       Yes       Towaliga         Stephens       Toccoa       Yes       Stephens County         Stewart       Stewart County       Yes       Lower Chattahoochee River         Sumter       Americus       Yes       Lower Chattahoochee River         Sumter       Plains       Yes       Lower Chattahoochee River         Sumter       Sumter County       Yes       Lower Chattahoochee River         Tattnall       Glennville       Yes       Ogeechee River         Telfair       McRae       Yes       Altamaha         Telfair       Telfair County       Yes       Altamaha         Thomas       Thomasville       Yes       Middle South Georgia         Tift       Omega       Yes       Middle South Georgia         Tift       Tift County       Yes       Middle South Georgia  |  |
| Stephens Toccoa Yes Stephens County  Stewart Stewart County Yes Lower Chattahoochee River  Sumter Americus Yes Lower Chattahoochee River  Sumter Plains Yes Lower Chattahoochee River  Sumter Sumter County Yes Lower Chattahoochee River  Tattnall Glennville Yes Ogeechee River  Telfair McRae Yes Altamaha  Telfair Telfair County Yes Altamaha  Thomas Thomasville Yes Middle South Georgia  Tift Omega Yes Middle South Georgia   |  |
| Stewart Stewart County Yes Lower Chattahoochee River  Sumter Americus Yes Lower Chattahoochee River  Sumter Plains Yes Lower Chattahoochee River  Sumter Sumter County Yes Lower Chattahoochee River  Tattnall Glennville Yes Ogeechee River  Telfair McRae Yes Altamaha  Telfair Telfair County Yes Altamaha  Thomas Thomasville Yes Middle South Georgia  Tift Omega Yes Middle South Georgia  Tift Omega Yes Middle South Georgia   |  |
| Stewart Stewart County Yes Lower Chattahoochee River  Sumter Americus Yes Lower Chattahoochee River  Sumter Plains Yes Lower Chattahoochee River  Sumter Sumter County Yes Lower Chattahoochee River  Tattnall Glennville Yes Ogeechee River  Telfair McRae Yes Altamaha  Telfair Telfair County Yes Altamaha  Thomas Thomasville Yes Middle South Georgia  Tift Omega Yes Middle South Georgia  Tift Omega Yes Middle South Georgia   |  |
| Sumter Americus Yes Lower Chattahoochee River Sumter Plains Yes Lower Chattahoochee River Sumter Sumter County Yes Lower Chattahoochee River  Tattnall Glennville Yes Ogeechee River  Telfair McRae Yes Altamaha  Telfair Telfair County Yes Altamaha  Thomas Thomasville Yes Middle South Georgia  Tift Omega Yes Middle South Georgia  |  |
| Sumter Americus Yes Lower Chattahoochee River Sumter Plains Yes Lower Chattahoochee River Sumter Sumter County Yes Lower Chattahoochee River  Tattnall Glennville Yes Ogeechee River  Telfair McRae Yes Altamaha  Telfair Telfair County Yes Altamaha  Thomas Thomasville Yes Middle South Georgia  Tift Omega Yes Middle South Georgia  |  |
| Sumter Plains Yes Lower Chattahoochee River  Sumter Sumter County Yes Lower Chattahoochee River  Tattnall Glennville Yes Ogeechee River  Telfair McRae Yes Altamaha  Telfair Telfair County Yes Altamaha  Thomas Thomasville Yes Middle South Georgia  Tift Omega Yes Middle South Georgia  Tift Tift County Yes Middle South Georgia  |  |
| Sumter Plains Yes Lower Chattahoochee River  Sumter Sumter County Yes Lower Chattahoochee River  Tattnall Glennville Yes Ogeechee River  Telfair McRae Yes Altamaha  Telfair Telfair County Yes Altamaha  Thomas Thomasville Yes Middle South Georgia  Tift Omega Yes Middle South Georgia  Tift Tift County Yes Middle South Georgia  |  |
| Sumter Sumter County Yes Lower Chattahoochee River  Tattnall Glennville Yes Ogeechee River  Telfair McRae Yes Altamaha  Telfair Telfair County Yes Altamaha  Thomas Thomasville Yes Middle South Georgia  Tift Omega Yes Middle South Georgia  Tift Tift County Yes Middle South Georgia   |  |
| Tattnall Glennville Yes Ogeechee River  Telfair McRae Yes Altamaha  Telfair Telfair County Yes Altamaha  Thomas Thomasville Yes Middle South Georgia  Tift Omega Yes Middle South Georgia  Tift Tift County Yes Middle South Georgia   |  |
| Telfair McRae Yes Altamaha Telfair Telfair County Yes Altamaha Thomas Thomasville Yes Middle South Georgia Tift Omega Yes Middle South Georgia Tift Tift County Yes Middle South Georgia   |  |
| Telfair McRae Yes Altamaha Telfair Telfair County Yes Altamaha Thomas Thomasville Yes Middle South Georgia Tift Omega Yes Middle South Georgia Tift Tift County Yes Middle South Georgia   |  |
| Telfair Telfair County Yes Altamaha  Thomas Thomasville Yes Middle South Georgia  Tift Omega Yes Middle South Georgia  Tift Tift County Yes Middle South Georgia   |  |
| Telfair Telfair County Yes Altamaha  Thomas Thomasville Yes Middle South Georgia  Tift Omega Yes Middle South Georgia  Tift Tift County Yes Middle South Georgia   |  |
| Thomas Thomasville Yes Middle South Georgia  Tift Omega Yes Middle South Georgia  Tift Tift County Yes Middle South Georgia  |  |
| Tift Omega Yes Middle South Georgia Tift Tift County Yes Middle South Georgia  |  |
| Tift Omega Yes Middle South Georgia Tift Tift County Yes Middle South Georgia  |  |
| Tift Tift County Yes Middle South Georgia  |  |
| Tift Tift County Yes Middle South Georgia  |  |
|  |  |
| TIE TIEST  |  |
| Tift Tifton Yes Middle South Georgia   |  |
|  |  |
| Toombs Toombs County Yes Ohoopee River   |  |
| Toombs Vidalia Yes Ohoopee River   |  |
|  |  |
| Towns Young Harris Yes Blue Ridge Mountain   |  |
|  |  |
| Troup Hogansville Yes Roosevelt  |  |
| Troup West Point Yes Roosevelt   |  |
|  |  |
| Union Blairsville Yes Blue Ridge Mountain  |  |
| Union Union County Yes Blue Ridge Mountain   |  |
|  |  |
| Upson Thomaston Yes Towaliga   |  |
| Upson Upson County Yes Towaliga  |  |
|  |  |

|            | 1                        |     |                          |  |
|------------|--------------------------|-----|--------------------------|--|
| Walker     | Chickamauga              | Yes | Coosa River              |  |
| Walker     | Rossville                | Yes | Coosa River              |  |
| Walker     | Walker County            | Yes | Coosa River              |  |
| Walton     | Between                  | Yes | Walton County            |  |
| Walton     | Good Hope                | Yes | Walton County            |  |
| Walton     | Loganville Walton County | Yes | Walton County            |  |
| Walton     | Monroe                   | Yes | Walton County            |  |
| Walton     | Walnut Grove             | Yes | Walton County            |  |
| Walton     | Walton County            | Yes | Walton County            |  |
| Ware       | Ware County              | Yes | Satilla River            |  |
| Warren     | Warren County            | Yes | Warren County            |  |
| Warren     | Warrenton                | Yes | Warren County            |  |
| Washington | Sandersville             | Yes | Central Georgia          |  |
| Washington | Tennille                 | Yes | Central Georgia          |  |
| White      | Cleveland                | Yes | Upper Chatthoochee River |  |
| White      | White County             | Yes | Upper Chatthoochee River |  |
| Wilkes     | Washington               | Yes | Broad River              |  |
| Wilkes     | Wilkes County            | Yes | Broad River              |  |
| Worth      | Sylvester                | Yes | Middle South Georgia     |  |

#### Local Issuing Authorities with a Memorandum of Agreement (MOA)

| County    | LIA Name             | Active MOA | SWCD             |
|-----------|----------------------|------------|------------------|
| Bartow    | Bartow County        | Yes        | Coosa River      |
| Bartow    | Cartersville         | Yes        | Coosa River      |
|           |                      |            |                  |
| Bibb      | Macon-Bibb County    | Yes        | Ocmulgee River   |
|           | ·                    |            |                  |
| Carroll   | Carroll County       | Yes        | West Georgia     |
| Carroll   | Carrollton           | Yes        | West Georgia     |
|           |                      |            |                  |
| Cherokee  | Holly Springs        | Yes        | Limestone Valley |
| Cherokee  | Woodstock            | Yes        | Limestone Valley |
|           |                      |            | ·                |
| Clarke    | Athens-Clarke County | Yes        | Oconee River     |
|           | ,                    |            |                  |
| Clayton   | Forest Park          | Yes        | Clayton County   |
| Clayton   | Jonesboro            | Yes        | Clayton County   |
| ,         |                      |            | ,                |
| Cobb      | Acworth              | Yes        | Cobb County      |
| Cobb      | Cobb County          | Yes        | Cobb County      |
| Cobb      | Kennesaw             | Yes        | Cobb County      |
| Cobb      | Smyrna               | Yes        | Cobb County      |
|           | ,                    |            | ,                |
| Columbia  | Columbia County      | Yes        | Columbia County  |
|           | ·                    |            | ,                |
| Coweta    | Coweta County        | Yes        | West Georgia     |
| Coweta    | Newnan               | Yes        | West Georgia     |
|           |                      |            |                  |
| DeKalb    | Chamblee             | Yes        | Dekalb County    |
| DeKalb    | Dekalb County        | Yes        | Dekalb County    |
| DeKalb    | Pine Lake            | Yes        | Dekalb County    |
|           |                      |            |                  |
| Dougherty | Albany               | Yes        | Flint River      |
| Dougherty | Dougherty County     | Yes        | Flint River      |
|           | -                    |            |                  |
| Douglas   | Douglas County       | Yes        | West Georgia     |
| Douglas   | Douglasville         | Yes        | West Georgia     |
| -         | -                    |            |                  |
| Fayette   | Fayette County       | Yes        | Towaliga         |
| Fayette   | Fayetteville         | Yes        | Towaliga         |
| Fayette   | Peachtree City       | Yes        | Towaliga         |
| Fayette   | Tyrone               | Yes        | Towaliga         |
|           |                      |            |                  |
| Floyd     | Floyd County         | Yes        | Coosa River      |
| Floyd     | Rome                 | Yes        | Coosa River      |
|           | <u> </u>             |            |                  |

#### Local Issuing Authorities with a Memorandum of Agreement (MOA)

| County    | LIA Name                 | Active MOA | SWCD                 |
|-----------|--------------------------|------------|----------------------|
| Fulton    | Alpharetta               | Yes        | Fulton County        |
| Fulton    | Atlanta                  | Yes        | Fulton County        |
| Fulton    | Fairburn                 | Yes        | Fulton County        |
| Fulton    | Johns Creek              | Yes        | Fulton County        |
| Fulton    | Milton                   | Yes        | Fulton County        |
| Fulton    | Roswell                  | Yes        | Fulton County        |
| Fulton    | Sandy Springs            | Yes        | Fulton County        |
|           |                          |            | ,                    |
| Greene    | Greene County            | Yes        | Piedmont             |
|           |                          |            |                      |
| Gwinnett  | Buford                   | Yes        | Gwinnett County      |
| Gwinnett  | Duluth                   | Yes        | Gwinnett County      |
| Gwinnett  | Gwinnett County          | Yes        | Gwinnett County      |
| Gwinnett  | Lilburn                  | Yes        | Gwinnett County      |
| Gwinnett  | Peachtree Corners        | Yes        | Gwinnett County      |
| Gwinnett  | Snellville               | Yes        | Gwinnett County      |
| Gwinnett  | Sugar Hill               | Yes        | Gwinnett County      |
|           |                          |            |                      |
| Henry     | Henry County             | Yes        | Henry County         |
| Henry     | McDonough                | Yes        | Henry County         |
|           |                          |            |                      |
| Houston   | Houston County           | Yes        | Ocmulgee River       |
| Houston   | Warner Robins            | Yes        | Ocmulgee River       |
|           |                          |            |                      |
| Lowndes   | Lowndes County           | Yes        | Alapaha              |
| Lowndes   | Valdosta                 | Yes        | Alapaha              |
|           |                          |            |                      |
| Muscogee  | Columbus-Muscogee County | Yes        | Pine Mountain        |
|           |                          |            |                      |
| Newton    | Covington                | Yes        | Upper Ocmulgee River |
|           |                          |            |                      |
| Paulding  | Paulding County          | Yes        | Coosa River          |
|           |                          |            |                      |
| Richmond  | Augusta-Richmond County  | Yes        | Brier Creek          |
|           |                          |            |                      |
| Rockdale  | Rockdale County          | Yes        | Rockdale County      |
|           |                          |            |                      |
| Troup     | LaGrange                 | Yes        | Roosevelt            |
| Troup     | Troup County             | Yes        | Roosevelt            |
|           |                          |            |                      |
| Ware      | Waycross                 | Yes        | Satilla River        |
|           |                          |            |                      |
| Whitfield | Dalton                   | Yes        | Limestone Valley     |
|           |                          |            |                      |
| Whitfield | Tunnell Hill             | Yes        | Limestone Valley     |
| Whitfield | Varnell                  | Yes        | Limestone Valley     |
| Whitfield | Whitfield County         | Yes        | Limestone Valley     |

# Insert Tab 9 Sample Forms

#### Back of Tab

#### **Site Inspection Report**

#### **Erosion and Sedimentation Inspection Report**

Maintain Reports on-site

| Site:                                     | Date:    |         | Time: |
|---|----------|---------|-------|
| Inspector:                                | Accompan | ied By: |       |
| Stage of Construction:                    |          |         |       |
|   |          |         |       |
| Site:                                     |          |         |       |
| Observation:                              |          |         |       |
|   |          |         |       |
|   |          |         |       |
| Recommendations:                          |          |         |       |
|   |          |         |       |
|   |          |         |       |
| Contractors's Corrective Action (and Date | ):       |         |       |
|   |          |         |       |
| Site:                                     |          |         |       |
| Observation:                              |          |         |       |
|   |          |         |       |
|   |          |         |       |
| Recommendations:                          |          |         |       |
|   |          |         |       |
|   |          |         |       |
| Contractors's Corrective Action (and Date | ):       |         |       |
|   |          |         |       |
|   |          |         |       |

## **B.M.P Inspection Report**

| Project:   | Inspection Date: Time:                        |
|--|---|
| Type of Inspection: Routine H                      | Re-Inspection                                 |
|  | /Clearing Grading Curb/Gutter Building Other  |
| -  |   |
| Weather/Soil Condition: Raining/Wet                | Light Rain/Medium Clear/Dry                   |
|  |   |
| Erosion Device Inspected                           | Status  |
| Bf: Buffer Zone                                    | Passed Failed Comment                         |
| Ds1: Soil Stabilization: mulch only 6" to 10"      | Passed Failed Comment                         |
| Ds2: Soil Stabilization: (temp. seeding)           | Passed Failed Comment                         |
| Ds3: Soil Stabilization: (permanent vegetation)    | Passed Failed Comment                         |
| Ds4: Soil Stabilization: (soding)                  | Passed Failed Comment                         |
| Ga: Gablon   | Passed Failed Comment                         |
| Du: Dust Control                                   | Passed Failed Comment                         |
| Cd: Check Dams: rock/other                         | Passed Failed Comment                         |
| Cb: Channel Stabilization: (rip rap or vegetation) | Passed Failed Comment                         |
| Co: Construction Exit Pad                          | Passed Failed Comment                         |
| Mb: Geotextiles Rd: Rock Filter Dam                | Passed Failed Comment  Passed Failed Comment  |
| Rt: Retrofit: Detention/Sediment Pond              | Passed Failed Comment                         |
| Sd1: Sediment Barrier                              | Passed Failed Comment                         |
| Sd2: Inlet Sediment Trap                           | Passed Failed Comment                         |
| Sd3: Temporary Sediment Basin                      | Passed Failed Comment                         |
| Sr: Temporary Stream Crossing                      | Passed Failed Comment                         |
| St: Storm Drain Outlet Protection                  | Passed Failed Comment                         |
| Dn1: Temporary Down Drain Structure                | Passed Failed Comment                         |
| Sb: Stream Bank Stabilization                      | Passed Failed Comment                         |
| Wt: Veg. Waterway or St/Water Conv. Channel        | Passed Failed Comment                         |
| Tree Preservation Fencing                          | Passed Failed Comment                         |
| Trash  | Passed Failed Comment                         |
|  |   |
| 1. What action(s) was taken for any failed         | activities listed above? Verbal Notification: |
| Written Notification:                              | Stop Work Order: Citation #:                  |
| 2. What time frame was given to comply v           | with the above violation: Days: Other:        |
|  | ·   |
|  |   |
| 4. If yes, explain violations/fines:               |   |
|  |   |
| 5. Are there state waters present? Y               | es: No:                                       |
| 6. Were all permits posted? Y                      | es: No:                                       |
| 7. Is an approved E&S plan on site? Y              | es: No:                                       |
| Comments:  |   |
|  |   |
|  |   |
|  |   |
|  |   |
|  |   |
|  |   |
| Inspected By:                                      |   |

## **Storm Water Discharge Data**

|      | Rainfall |          |               |          |
|------|----------|----------|---------------|----------|
| Date | (in.)    | Location | Reading (NTU) | Comments |
|      |          |          |               |          |
|      |          |          |               |          |
|      |          |          |               |          |
|      |          |          |               |          |
|      |          |          |               |          |
|      |          |          |               |          |
|      |          |          |               |          |
|      |          |          |               |          |
|      |          |          |               |          |
|      |          |          |               |          |
|      |          |          |               |          |
|      |          |          |               |          |
|      |          |          |               |          |
|      |          |          |               |          |
|      |          |          |               |          |
|      |          |          |               |          |
|      |          |          |               |          |
|      |          |          |               |          |
|      |          |          |               |          |
|      |          |          |               |          |

## **Daily Rainfall Log**

| Project Name        | e:                        |                |             |  |  |  |
|---------------------|---------------------------|----------------|-------------|--|--|--|
| <b>Project Loca</b> | tion:                     |                |             |  |  |  |
| Month:              | Month: Year:              |                |             |  |  |  |
| Type of Devi        | ce Used to Measure Rainfa | ·<br>III:      |             |  |  |  |
| Device Locat        |                           |                |             |  |  |  |
|                     | Daily Rainfa              | ıll Monitoring | ı Data      |  |  |  |
| Date                | Rainfall Amount, Inches   |                | Reported By |  |  |  |
|                     |                           |                |             |  |  |  |
|                     |                           |                |             |  |  |  |
|                     |                           |                |             |  |  |  |
|                     |                           |                |             |  |  |  |
|                     |                           |                |             |  |  |  |
|                     |                           |                |             |  |  |  |
|                     |                           |                |             |  |  |  |
|                     |                           |                |             |  |  |  |
|                     |                           |                |             |  |  |  |
|                     |                           |                |             |  |  |  |
|                     |                           |                |             |  |  |  |
|                     |                           |                |             |  |  |  |
|                     |                           |                |             |  |  |  |
|                     |                           |                |             |  |  |  |
|                     |                           |                |             |  |  |  |
|                     |                           |                |             |  |  |  |
|                     |                           |                |             |  |  |  |
|                     |                           |                |             |  |  |  |
|                     |                           |                |             |  |  |  |
|                     |                           |                |             |  |  |  |
|                     |                           |                |             |  |  |  |
|                     |                           |                |             |  |  |  |
|                     |                           |                |             |  |  |  |
|                     |                           |                |             |  |  |  |
|                     |                           |                |             |  |  |  |
|                     |                           |                |             |  |  |  |
|                     |                           |                |             |  |  |  |
|                     |                           |                |             |  |  |  |
|                     |                           |                |             |  |  |  |
|                     |                           |                |             |  |  |  |

#### **Stormwater Monitoring Records**

|                 |                               | Year:<br>ollowing Month   |                 |   |               |                     |                     | Sheet of    | i                    |               |
|-----------------|-------------------------------|---------------------------|-----------------|---|---------------|---------------------|---------------------|-------------|----------------------|---------------|
|                 |                               | onowing Month             |                 | Project Loca                                    | tion:         |                     |                     |             |                      |               |
| Date<br>Sampled | Rainfall<br>Amount,<br>Inches | Exact Location of Samples | Time<br>Sampled | Sampling<br>Technique<br>Manual or<br>Automatic | Sampled<br>By | Date of<br>Analysis | Time of<br>Analysis | Analyzed By | Analytical<br>Method | Results (NTU) |
|                 |                               |                           |                 |   |               |                     |                     |             |                      |               |
|                 |                               |                           |                 |   |               |                     |                     |             |                      |               |
|                 |                               |                           |                 |   |               |                     |                     |             |                      |               |
|                 |                               |                           |                 |   |               |                     |                     |             |                      |               |
|                 |                               |                           |                 |   |               |                     |                     |             |                      |               |
|                 |                               |                           |                 |   |               |                     |                     |             |                      |               |
|                 |                               |                           |                 |   |               |                     |                     |             |                      |               |
|                 |                               | Signature                 |                 |   | Date          |                     |                     |             |                      |               |

## **Inspection Summary**

| Site: | LDA No |
|-------|--------|
|       |        |

| Violation | First Date | Date<br>Corrected    |
|-----------|------------|----------------------|
|           |            |                      |
|           |            |                      |
|           |            |                      |
|           |            |                      |
|           |            |                      |
|           |            |                      |
|           |            |                      |
|           |            |                      |
|           |            |                      |
|           |            |                      |
|           |            |                      |
|           |            |                      |
|           |            |                      |
|           |            |                      |
|           |            |                      |
|           |            |                      |
|           |            |                      |
|           |            |                      |
|           |            |                      |
|           |            |                      |
|           |            |                      |
|           | Violation  | Violation First Date |

Daily Inspection Report
Inspection performed by certified personnel each day construction activity occurs on-site

| Project II   | nformation                                      |
|--|---|
| Date:  | Project Name:                                   |
|  |   |
| Project Location:  |   |
| ·  |   |
| Inspection (   | Observations                                    |
| Rainfall within  | Is rainfall greater than 0.5"?                  |
| past 24 hours (inches):                                  | Inspection Required                             |
| Inspection   | Observations                                    |
| Petroleum Product Storage Areas:                         |   |
| Are all of the temporary and permanent controls conf     |   |
| If no, describe the location(s) of deficiencies and corr | rective actions that must be taken.             |
|  |   |
|  |   |
|  |   |
|  |   |
|  |   |
|  |   |
| Vehicle Entrances and Exits:                             |   |
| Is there tracking of sediment from locations where ve    | phicles enter and leave the project? ☐ Yes ☐ No |
| If yes, describe the location(s) and the corrective act  |   |
|  |   |
|  |   |
|  |   |
|  |   |
|  |   |
|  |   |
|  |   |
| Other Observations                                       |   |
|  |   |
|  |   |
|  |   |
| Is an Erosion, Sedimentation and                         |   |
| Pollution Control Plan revision required?                | ☐ Yes ☐ No Date of revision:                    |
| Corrective Actions and Date:                             |   |
|  |   |
|  |   |
|  |   |
|  |   |
|  |   |
|  |   |

Printed Name of Certified Personnel

Signature of Certified Personnel

Weekly Inspection Report
Inspection performed by certified personnel at least once every seven calendar days and within 24 hours of the end of a storm that is 0.5 inches or greater

| B 1 / 1 /  |   |
|--|---|
| Project Info   |   |
| Date:  | Project Name:                                     |
|  |   |
| Project Location:  |   |
| Project Location:  |   |
|  |   |
| Name of Inspector:   |   |
|  |   |
| Inspection   | n Event   |
| Regular weekly   | Inspection within 24 hours                        |
| inspection:  | of 0.5" storm event                               |
| Inspection Ob  |   |
| Disturbed areas that have not undergone final sta                  |   |
| _  |   |
| Are all of the temporary and permanent controls contained in F     | · · · · · · — —                                   |
| If no, describe the location(s) of deficiencies and corrective act | tions that must be taken.                         |
|  |   |
|  |   |
|  |   |
|  |   |
|  |   |
|  |   |
|  |   |
| Corrective Action Taken and Date:                                  |   |
|  |   |
|  |   |
|  |   |
| Material storage areas exposed to precipitation:                   |   |
| Are all of the temporary and permanent controls contained in F     | Plan in place and properly maintained?   Yes   No |
| If no, describe the location(s) of deficiencies and corrective act | tions that must be taken.                         |
| ,  |   |
|  |   |
|  |   |
|  |   |
|  |   |
|  |   |
|  |   |
| Corrective Action Taken and Date:                                  |   |
| Corrective Action Taken and Date.                                  |   |
|  |   |
|  |   |
| Discharge locations or points.                                     |   |
|  | waters 2 D Vee D Ne                               |
| Are erosion control measures preventing impacts to receiving       | waters?   Yes   No                                |
| If no, describe observations:                                      |   |
|  |   |
|  |   |
|  |   |
|  |   |

| ontrol Measures     | Location          | ctive actions that must be taken.  Deficiency | Date Corrected |
|---------------------|-------------------|---|----------------|
| ond on moderate     | <u> </u>          | Demoisiney                                    | Date Corrected |
|                     |                   |   |                |
|                     |                   |   |                |
|                     |                   |   |                |
|                     |                   |   |                |
|                     |                   |   |                |
|                     |                   |   |                |
|                     |                   |   |                |
|                     |                   |   |                |
|                     |                   |   |                |
|                     |                   |   |                |
|                     |                   |   |                |
|                     |                   |   |                |
|                     |                   |   |                |
|                     |                   |   |                |
|                     |                   |   |                |
|                     |                   |   |                |
|                     |                   |   |                |
|                     |                   |   |                |
|                     |                   |   |                |
|                     |                   |   |                |
|                     |                   |   |                |
|                     |                   |   |                |
|                     |                   |   |                |
|                     |                   |   |                |
|                     |                   |   |                |
|                     |                   |   |                |
|                     |                   |   |                |
|                     |                   |   |                |
|                     |                   |   |                |
|                     |                   |   |                |
|                     |                   |   |                |
|                     |                   |   |                |
|                     |                   |   |                |
|                     |                   |   |                |
| - a a museti a ma a |                   |   |                |
| oservations:        |                   |   |                |
|                     |                   |   |                |
| rosion, Sedimen     | tation and        |   |                |
| on Control Plan re  | evision required? | ☐ Yes ☐ No Date of                            | revision:      |
|                     |                   |   |                |
|                     |                   |   |                |
|                     |                   |   |                |

Monthly Inspection Report
Inspection performed by certified personnel at least once per month

| Project Information  |                                     |  |
|--|-------------------------------------|--|
| Date: Project Name:  |                                     |  |
|  |                                     |  |
| Project Location:  |                                     |  |
| •  |                                     |  |
| Inspection   | Observations                        |  |
| Rainfall within  | Is rainfall greater than 0.5"?      |  |
| past 24 hours (inches):  | Inspection Required                 |  |
|  | Observations                        |  |
| Areas that have undergone final stabilization                                  | :                                   |  |
| Are all permanent stabilization controls contained in                          | ·                                   |  |
| If no, describe the location(s) of deficiencies and cor                        | rective actions that must be taken. |  |
|  |                                     |  |
|  |                                     |  |
|  |                                     |  |
|  |                                     |  |
|  |                                     |  |
|  |                                     |  |
| Other observations:  |                                     |  |
| Are pollutants entering the drainage system or receive                         | ving waters? ☐ Yes ☐ No             |  |
| If yes, describe the location(s) and the corrective act                        | ions that must be taken.            |  |
|  |                                     |  |
|  |                                     |  |
| Are all erosion and sediment control measures opera                            |                                     |  |
| If no, describe the location(s) and the corrective actions that must be taken. |                                     |  |
|  |                                     |  |
|  |                                     |  |
| Other Observations   |                                     |  |
|  |                                     |  |
|  |                                     |  |
|  |                                     |  |
| Is an Erosion, Sedimentation and   |                                     |  |
| Pollution Control Plan revision required? Yes No Date of revision:             |                                     |  |
| Corrective Actions and Date:   |                                     |  |
| Corrective Actions and Date.   |                                     |  |
|  |                                     |  |
|  |                                     |  |
|  |                                     |  |
|  |                                     |  |
|  |                                     |  |

Printed Name of Certified Personnel

Signature of Certified Personnel

## Construction Checklist of BMPs And Minimum Requirements

| Project Name & File No |
|------------------------|
| nspection Date:        |
| Time:                  |
| nspected by:           |
| Stage of Construction  |
| Pre-Construction Phase |
| Construction Phase     |
| Building Phase         |
| Final Stabilization    |

| CHECK DAM   |        | Cd     |
|---|--------|--------|
| Minimum Requirement   | Passed | Failed |
| Center: 9" lower than outer edges.  |        |        |
| Side Slopes: 2:1 or flatter   |        |        |
| Spacing: Toe of upstream dam is at the same elevation as the top of the downstream dam.   |        |        |
| Geotextile: Placed between the rock and its soil foundation.  |        |        |
| Maintenance: Sediment removed when depth reaches 1/2 the original dam height. Dam removed and area stabilized when useful life has expired. |        |        |

| CHANNEL STABILIZATION   |            | Ch     |
|---|------------|--------|
| Minimum Requirement   | Passed     | Failed |
| Installation: Channel lining installed immediately after grading and vegetate all bare areas.   |            |        |
| Riprap Lining: Graded to 1.5:1 or less. A filter blanket, at least 6" thick, of sand, gravel, and/or geotextile material should be between soil and riprap. |            |        |
| Outlet: Adequate outlet for free flow of water from flood plains into channel.  |            |        |
| Clearing: Objectionable materials removed from the channel. As many trees preserved, as possible.   |            |        |
| Buffers: Preserved by clearing for soil placement on one side of channel only. Buffers re-established with appropriate vegetation.                          |            |        |
| Maintenance: Inspected periodically and necessary repairs made immediately.   |            |        |
| CONSTRUCTION EXIT   |            | Co     |
| Minimum Requirement   | Passed     | Failed |
| Aggregate Size: 1.5"-3.5"   |            |        |
| Pad Thickness: 6" minimum   |            |        |
| Pad Width: 20 ft minimum  |            |        |
| Pad Length: 50 ft minimum   |            |        |
| Location: At all exit points.   |            |        |
| Geotextile: Placed the full length and width of the exit.   |            |        |
| Maintenance: Peiodic top dressing with 1.5"-3.5" stone as conditions demand.  |            |        |
| CONSTRUCTION ROAD STA   | ABILIZATIO | N Cr   |
| Minimum Requirement   | Passed     | Failed |
| Aggregate Size: 1.5"-3.5"   |            |        |
| Pad Thickness: 8"-10"   |            |        |
| Pad Width: 14 ft minimum.   |            |        |
| Maintenance: Pelodic top dressing with 1.5"-3.5" stone as conditions demand.  |            |        |

| STREAM DIVERSION CHANNEL Dc  |        |        |
|--|--------|--------|
| Minimum Requirement  | Passed | Failed |
| Size: Channel width should be a minimum of 6 ft with side slopes flatter than 2:1. |        |        |
| Lining: The liner should consist of geotextile or class I riprap.                  |        |        |
| Maintenance: Inspected daily for construction material positioning.                |        |        |

| DIVERSION   |        | Di     |
|---|--------|--------|
| Minimum Requirement   | Passed | Failed |
| Site Preparation: Trees, brush, stumps, and other objectionable material have been removed.   |        |        |
| Fills: All fills have been compacted. All un-needed excavated material has been disposed of and stabilized. Ridge should be at least 10 ft wide. Add 10% height for settlement. |        |        |
| Stabilization: Channel outlets have adequate vegetation, riprap, and/or concrete.   |        |        |
| Maintenance: Inspected frequently and after each rainfall. Necessary repairs made immediately.  |        |        |

| (Dn1) DOWNDRAIN STRUCTURE (Dn2)  |        |        |
|--|--------|--------|
| Minimum Requirement  | Passed | Failed |
| Location: On un-disturbed soil or well-compacted fill.   |        |        |
| Outlet: Stabilized with rock riprap.   |        |        |
| Pipe: Heavy duty, flexible tubing staked at 10 ft intervals for temporary structure. Joints are well-connected and watertight.                     |        |        |
| Maintenance: Check after every rainfall. Necessary repairs made promptly. Temporary strucuture removed after useful life. Exposed areas stabilized |        |        |

| FILTER RING  |        | Fr     |
|--|--------|--------|
| Minimum Requirement  | Passed | Failed |
| Size: At inlets with a diameter less than 12", the stone size should be 3"-5"                                  |        |        |
| Size: At inlets with a diameter greater than 12", the stone size should be 10"-15"                             |        |        |
| Height: The filter ring should have a minimum height of 2 ft from grade.                                       |        |        |
| Maintenance: The ring should be kept clear of trash and debris, and the sediment should be removed at 1/2 full |        |        |

| GABION   |        | Ga     |
|--|--------|--------|
| Minimum Requirement  | Passed | Failed |
| Design: Designed and installed by a professional familiar with the use of gabions  |        |        |
| Maintenance: Periodically inspected for signs of undercutting or excessive erosion |        |        |

| GRADE STABILIZATION STI  | RUCTURE | Gr     |
|--|---------|--------|
| Minimum Requirement  | Passed  | Failed |
| Materials: Constructed of concrete, rock, masonry, steel, aluminum, or treated wood. |         |        |
| Outlet: Adequate, stable outlet for discharge.                                       |         |        |
| Vegetation: On all disturbed areas.  |         |        |
| Maintenance: Periodically inspected for signs of undercutting or periodic erosion.   |         |        |

| LEVEL SPREADER   |        | Lv     |
|--|--------|--------|
| Minimum Requirement  | Passed | Failed |
| Grade: No greater than 1% for the last 15 ft of the dike or diversion.               |        |        |
| Length: Determined by the design professional from estimated storm flow.             |        |        |
| Outlet: Discharges onto an undisturbed stabilized area to create uniform sheet flow. |        |        |
| Maintenance: No blockages at point of discharge.                                     |        |        |

| ROCK FILTER DAM  |        | Rd     |
|--|--------|--------|
| Minimum Requirement  | Passed | Failed |
| Height: The dam center shall be 9" lower than the outer edge and not higher than the channel banks.                                    |        |        |
| Side Slopes: 2:1 or flatter  |        |        |
| Location: Located so that it will not cause flooding of upstream property.   |        |        |
| Rock Size: Determined by the design criteria set forth in Appendix C of the Manual   |        |        |
| Top Width: 6 ft or greater   |        |        |
| Maintenance: Sediment removed when it reaches a depth of 1/2 the original height of the dam. Remove dam at the end of its useful life. |        |        |

| RETAINING WALL   |        | Re     |
|--|--------|--------|
| Minimum Requirement  | Passed | Failed |
| Design: Designed and installed by a professional familiar with the use of retaining walls. |        |        |
| Maintenance: Periodically inspected for signs of undercutting or excessive erosion.        |        |        |

| RETROFIT   |        | Rt     |
|--|--------|--------|
| Minimum Requirement  | Passed | Failed |
| Height: 1/2 the height of the outlet control structure   |        |        |
| Half-Round Pipe: Diameter should be 1.5x the principal pipe outlet diameter.   |        |        |
| Slotted Board Dam: Minimum posts size of 4"x4". The spacing between shall be 0.5"-1.0"   |        |        |
| Stone Size: 3-4" stone   |        |        |
| Pond Inlet: Sediment entry point should be at opposite end of basin from outlet. If not, baffles shall be installed  |        |        |
| Maintenance: Trash and debris hindering drainage shall be removed. Sediment removed when structure is 1/3 full. Structure removed when final stabilization achieved. |        |        |

| SEDIMENT BARRIER  |        | Sd1    |
|---|--------|--------|
| Minimum Requirement   | Passed | Failed |
| Location: Intended for areas where sheet flow occurs. Installed along the contour. Where state waters are present, 2 rows of Type "S" is installed.   |        |        |
| Brush Barrier: Wind-rowed on the contour. Width should be between 5-10 ft and height should be between 3-5 ft.  |        |        |
| Silt Fence: Verify fabric type and support spacing for each application. Entreched to a depth of 6". Verify post size.  |        |        |
| Maintenance: Sediment removed at 1/2 the original height of the barrier. Product replaced when it cannot maintain 80% of properly installed height. Removed once final stabilization has occurred |        |        |

| INLET SEDIMENT TRAP   |        | Sd2    |
|---|--------|--------|
| Minimum Requirement   | Passed | Failed |
| Excavated: A minimum depth of 1.5 ft is provided. Side slopes sohuld be 2:1 or flatter.   |        |        |
| Fabric & Frame: Steel posts are used.<br>Fabric is entrenched at least 12" and<br>fabric is securely fastened to the<br>posts.                      |        |        |
| Curb Inlet: 8" concrete blocks wrapped in filter fabric or gravel bags consisting of #57 stone wrapped in filter fabric or equivalen material.      |        |        |
| Gravel: 3" in diameter or larger stone placed on slope toward the inlet. 1/2"-3/4" gravel placed on slope away from inlet.                          |        |        |
| Maintenance: Sediment removed when accumulation has reached 1/2 the height of the trap. Remove once contributing drainage basin has been stabilized |        |        |

| TEMPORARY SEDIMENT BASIN Sd3   |        |        |
|--|--------|--------|
| Minimum Requirement  | Passed | Failed |
| Location: Not placed in a live stream  |        |        |
| Principal Spillway: Vertical pipe should extend through the embankment and exit beyond the downstream toe of the fill. All pipe and riser connections should be watertight. Pipe should be a minimum of 8" in diameter |        |        |
| Riser: 1/2" perforations spaced 3" apart covered with 2 ft of 3"-4" stone. Embedded 9" into an 18" thick concrete base.  |        |        |
| Emergency Spillway: Constructed on undisturbed ground. Minimum bottom width of 8 ft. Stabilized with vegetation, riprap, or concrete.  |        |        |
| Maintenance: All damages caused by erosion or equipment repaired before the end of each day. Sediment removed when 1/3 of the storage volume has been lost.  |        |        |

| TEMPORARY SEDIMENT TRAP   |        | Sd4    |
|---|--------|--------|
| Minimum Requirement   | Passed | Failed |
| Depth: Maximum depth is 4 ft  |        |        |
| Overflow: The maximum permanent wet depth is 2 ft. Slopes are less than 2%.   |        |        |
| Combination: The maximum depth of ponded water is 12".  |        |        |
| Rock: Height of the embankment is not greater than 5.5 ft. The top width is at least 3 ft. Slopes do not exceed 2:1.  |        |        |
| Maintenance: All damages caused<br>by erosion or equipment repaired<br>before the end of each day. Sediment<br>removed when 1/3 of the storage<br>volume has been lost. |        |        |

| FLOATING SURFACE SKIMMER Sk  |        |        |
|--|--------|--------|
| Minimum Requirement  | Passed | Failed |
| Excavation Pit: 4 x 4 x 2 ft pit filled with riprap under the skimmer. Must be lower than the invert of the outlet barrel of the riser.          |        |        |
| Apparatus: Schedule 40 or greater PVC or other appropriate materials   |        |        |
| Maintenance: Use a floatable rope to remove trash and debris that accumulates on the outside of guard. Free skimmer from being stuck in the mud. |        |        |

| SEEP BERM  |        | SpB    |
|--|--------|--------|
| Minimum Requirement  | Passed | Failed |
| Location: Not located above fill slopes that have not achieved permanent stabilization. Not located across streams, ditches, or waterways. |        |        |
| Berm: Minimum width of 12" and height of 4 ft. Compacted by mechanical equipment.  |        |        |
| Vegetation: Planted with seed that has 70% or better germination   |        |        |
| Spacing: The toe of the upstream dike is at the same elevation as the top of downstream dike.  |        |        |
| Maintenance: Inspect after every 1/2" rainfall or greater. Remove sediment when accumulation is 1/3 the height of the intermediate dike    |        |        |

| TEMPORARY STREAM CROSSING Sr  |        |        |
|---|--------|--------|
| Minimum Requirement   | Passed | Failed |
| Size: Large enough to convey full bank flow without appreciably altering the stream flow characteristics. |        |        |
| Location: Installed perpendicular to the stream.  |        |        |
| Overflow Protection: Elevated crossings, crown fills over pipes, or diversions and dikes.                 |        |        |
| Maintenance: Inspect after every rainfall and at least once a week.                                       |        |        |

| STORM DRAIN OUTLET PROTECTION St   |        |        |
|--|--------|--------|
| Minimum Requirement  | Passed | Failed |
| Alignment: The apron is properly aligned and preferably straight throughout its length   |        |        |
| Grade: Constructed at 0% grade with no overfall at the end. The top of the riprap at the downstream end is level with the receiving channel. Compacted any required fill.  |        |        |
| Filter Fabric: Gravel filter or Geotextile installed between the riprap and subgrade. Fabric is free of any punching or tears. Gravel filter is properly graded and installed according to the manufacturer's recommendation |        |        |
| Riprap Thickness - 1.5x the maximum stone diameter Upstream Width - 3x the diameter of the outlet pipe Length of Apron - Refer to Plan   |        |        |
| Maintenance: Inspect riprap outlet structures after heavy rain events. Make repairs immediately.   |        |        |

| SURFACE ROUGHENING  |        | Su     |
|---|--------|--------|
| Minimum Requirement   | Passed | Failed |
| Steeper than 3:1: Roughened by either Stair-Step Grading, Grooving, or Tracking   |        |        |
| Flatter than 3:1: Soils loosened to a depth of 2"-4"  |        |        |
| Stair-Step Grading: Maximum depth of 30"-40" Maximum width of 40"-50"   |        |        |
| Grooving: Un-Mowed slopes with a minimum depth of 3" and maximum spacing of 15". Mowed slopes with a minimum depth of 1" and maximum spacing of 12" |        |        |
| Tracking: Not recommended on clay soils. Sandy soils may be tracked.  |        |        |
| Vegetation: Roughened areas are seeded and mulched immediately after roughening   |        |        |

| TURBIDITY CURTAIN  |        | Tc     |
|--|--------|--------|
| Minimum Requirement  | Passed | Failed |
| Location: Barrier placed 25 ft outside of the construction area where possible. Curtain placed parallel to flow. |        |        |
| Water Body: Not altered by the installation of the curtain.  |        |        |
| Filling: Required permits and variances have been obtained and allowable limits have not been exceeded.          |        |        |
| Maintenance: Removed when no longer needed. Excess sediment carefully removed.                                   |        |        |

| TOPSOILING  |        | Тр     |
|---|--------|--------|
| Minimum Requirement   | Passed | Failed |
| Stripping: Confined to the immediate construction area with a typical depth of 4"-6." Topsoil is friable, loamy, and free of debris and objectionable rock. |        |        |
| Stockpile: Located where natural drainage is not obstructed and contained by a sediment barrier. Stabilized with temporary vegetative measures              |        |        |
| Spreading: Applied at a uniform depth of 5". Subsoil has been loosened and agricultural lime added as required  |        |        |

| TREE PROTECTION  |        | Tr     |
|--|--------|--------|
| Minimum Requirement  | Passed | Failed |
| Fence: Orange plastic fabric stapled to 2x4 treated wood stakes. Treated wood fencing with orange fabric attached used for single family homes |        |        |
| Protection Zone: Local government contacted regarding tree ordinances and critical rooting distance  |        |        |

| VEGETATED WATERWAY   |        | Wt     |
|--|--------|--------|
| Minimum Requirement  | Passed | Failed |
| Channel: Free of all trees, bank projections, and other objectionable material that will impeded normal flow. Shaped to desired cross section and stabilized in accordance vegetative standards. |        |        |
| Fill: Compacted as needed. Excess fill disposed of in an appropriate manner  |        |        |

| BUFFER ZONE  |        | Bf     |
|--|--------|--------|
| Minimum Requirement  | Passed | Failed |
| Width: For warm water fisheries, a minimum of 25 ft from the point of wrested vegetation shall be protected. For cold water fisheries, a minimum of 50 ft from the point of wrested vegetation shall be protected. |        |        |
| Maintenance: Area closet to the stream is maintained at all times with minimal impact from equipment.  |        |        |
| Variance: A variance is required for any work inside State mandatad buffers  |        |        |

| DISTURBED AREA STABI<br>(WITH MULCHING ONLY)   |        | Ds1    |
|--|--------|--------|
| Minimum Requirement  | Passed | Failed |
| Preparation: Soil loosened to a minimum depth of 3"  |        |        |
| Application: Applied by hand or mechanical equipment.  |        |        |
| Anchoring: Anchored with a disk harrow or tackifier. Polyethylene film entrenched at the top |        |        |
| Materials & Related Depths<br>Straw or Hay - 2" to 4"<br>Wood waste/chips - 2" to 3"         |        |        |

| COASTAL DUNE STABILIZATION Cs  |        |        |
|--|--------|--------|
| Minimum Requirement  | Passed | Failed |
| Location: 100-140 ft depending on wind conditions from the mean high tide line.  |        |        |
| Posts: Minimum length of 7 ft with a minimum diameter of 3". Spacing should be 10 ft apart and entrenched to a depth of 3 ft.  |        |        |
| Snow Fence: Standard commercial 4 ft high snow fence with a slat spacing of 1-1/4". Fencing should be spaced 30-40 ft apart.   |        |        |
| Placement: Placed perpendicular to the prevailing winds. When winds are parallel to water, an additional 30 ft section should be placed perpendicular to the original fence. |        |        |
| Vegetation: Established immediately following dune development. Irrigate is necessary.   |        |        |
| Preservation: Dunes protected from human and vehicular traffic. Crosswalks provided for beach access.  |        |        |

| DISTURBED AREA STABI<br>(WITH TEMPORARY SEE  | Ds2    |        |
|--|--------|--------|
| Minimum Requirement  | Passed | Failed |
| Preparation: Soil should be loose and friable. Soil should be scarified when sealed by rainfall. |        |        |
| Lime & Fertilizer: Applied at a rate determined by the soil pH.                                  |        |        |
| Seeding: Plant species selected based on site and soil conditions, area, and time of year.       |        |        |
| Irrigation: Applied at a rate that will not cause runoff and erosion.                            |        |        |
| Mulch: Placed after seeding to retain moisture.  |        |        |

| DISTURBED AREA STABILIZATION (WITH PERMANENT SEEDING)  |        |        |
|--|--------|--------|
| Minimum Requirement  | Passed | Failed |
| Preparation: Soil should be loose and friable. Soil should be scarified when sealed by rainfall.   |        |        |
| Lime & Fertilizer: Applied at a rate of 1-2 tons/acre unless soil tests indicate otherwise. Refer to Manual for 2nd & 3rd year fertilizer rates. |        |        |
| Seeding: Plant species selected based on site and soil conditions, area, and time of year.   |        |        |
| Mulch: Applied in accordance with Ds1 specifications   |        |        |
| Irrigation: Applied at a rate that will not cause runoff and erosion.  |        |        |
| Mowing: 6" of top growth maintained at all times   |        |        |

| DISTURBED AREA STABILIZATION (WITH SODDING)  |        |        |
|--|--------|--------|
| Minimum Requirement  | Passed | Failed |
| Surface: Soil surface is brought to final grade and clear of any trash, debris, and clods larger than 1".                          |        |        |
| Installation: Sod applied to soil surface only (not to frozen or gravel type soils). Cut and installed within 36 hours of digging. |        |        |
| Lime & Fertilizer: Applied based on soil tests or at a rate of 1-2 tons/acre.  |        |        |
| Anchoring: Sod should be anchored with pins on slopes steeper than 3:1.  |        |        |
| Irrigation: Used as a supplement to rainfall for a minimum of 2-3 weeks.   |        |        |
| Mowing: Grass height should not be cut less than 2"-3".  |        |        |

| DUST CONTROL  |        | Du     |
|---|--------|--------|
| Minimum Requirement   | Passed | Failed |
| Methods: Mulch, vegetation, tackifiers, or irrigation used to prevent surface and air movement of dust. |        |        |

| FLOCCULANTS & COAGULANTS FI-Co   |        |        |
|--|--------|--------|
| Minimum Requirement  | Passed | Failed |
| Application: Conforms to manufactuurer's guidelines.   |        |        |
| Type: Only anionic forms shall be used.  |        |        |
| Location: Intended for use in construction storm water ditches that feed ponds or basins. Not intended for use to surface waters of the state. |        |        |

| STREAMBANK STABILIZA<br>(WITH PERMANENT VEG  |        | Sb     |
|--|--------|--------|
| Minimum Requirement  | Passed | Failed |
| Design: Designed and installed by a professional familiar with the process.  |        |        |
| Materials: None used that could be poisonous to fish or aquatic life.  |        |        |
| Runoff: Diverted away from the area being treated.   |        |        |
| Side Slope: Should be 2:1 or flatter.  |        |        |
| Work Sequence: Work started at an upstream stable point along the bank.  |        |        |
| Stake Health: Cut with a saw. Planted the same day as prepared. Buds upward. Split, stripped, and mushroomed cuttings replaced.                    |        |        |
| Stake Installation: Begins at water's edge and works up the bank.  |        |        |
| Vegetation: Native trees and shrubs.   |        |        |
| Inspection: Checked regularly for wash-outs, undercutting, unhealthy vegetation, especially after heavy rains. Make necessary repairs immediately. |        |        |
| Maintenance: All failures fixed with structural materials, new plants, and mulch immediately.  |        |        |

# SLOPE STABILIZATION Minimum Requirement Passed Failed Installation: Conforms to manufacturer's guidelines for installation of HECPs & RECPs Maintenance: Inspected periodically after installation. All materials reinstalled after washouts or breakage.

| TACKIFIERS  |        | Tac    |
|---|--------|--------|
| Minimum Requirement   | Passed | Failed |
| Specifications: Used as tie-down for soil, compost, seed, straw, hay, or mulch. Only anionic forms shall be used. |        |        |
| Installation: Installed according to the manufacturer's guidelines.   |        |        |

#### **ACTIONS TAKEN**

| Verbal Warning Issued  | Date: |
|------------------------|-------|
| Stop Work Order Issued | Date: |
| Citation Issued        | Date: |
|                        |       |
| Comments:              |       |
|                        |       |
|                        |       |
|                        |       |
|                        |       |
|                        |       |
|                        |       |
|                        |       |
|                        |       |
|                        |       |
|                        |       |
|                        |       |
|                        |       |
|                        |       |
|                        |       |
|                        |       |
|                        |       |
|                        |       |